

Appendix U - Part 2

Contamination Overview Study Report

Accessible formats and communication supports are available upon request:

York Region Transportation, Public Works

Phone: 1-877-464-9675 ext. 75000

TTY: 1-866-512-6228

Email: Transportation@york.ca



Project Property: 052314 Kennedy Road Study Area COS

Kennedy Road ROW from Elgin Mills to

Major Mackenzie Markham ON

Project No: 300052314.0000

Quote - Custom-Build Your Own Report **Report Type:**

Order No: 21101500436

Requested by: R.J. Burnside & Associates Limited

Date Completed: June 8, 2022

Table of Contents

Table of Contents	2
Executive Summary	3
Executive Summary: Report Summary	
Executive Summary: Site Report Summary - Project Property	
Executive Summary: Site Report Summary - Surrounding Properties	14
Executive Summary: Summary By Data Source	15
Map	23
Aerial	24
Topographic Map	25
Detail Report	26
Unplottable Summary	141
Unplottable Report	
Appendix: Database Descriptions	165
Definitions	174

Notice: IMPORTANT LIMITATIONS and YOUR LIABILITY

Reliance on information in Report: This report DOES NOT replace a full Phase I Environmental Site Assessment but is solely intended to be used as a database review of environmental records.

License for use of information in Report: No page of this report can be used without this cover page, this notice and the project property identifier. The information in Report(s) may not be modified or re-sold.

Your Liability for misuse: Using this Service and/or its reports in a manner contrary to this Notice or your agreement will be in breach of copyright and contract and ERIS may obtain damages for such mis-use, including damages caused to third parties, and gives ERIS the right to terminate your account, rescind your license to any previous reports and to bar you from future use of the Service.

No warranty of Accuracy or Liability for ERIS: The information contained in this report has been produced by ERIS Information Limited Partnership ("ERIS") using various sources of information, including information provided by Federal and Provincial government departments. The report applies only to the address and up to the date specified on the cover of this report, and any alterations or deviation from this description will require a new report. This report and the data contained herein does not purport to be and does not constitute a guarantee of the accuracy of the information contained herein and does not constitute a legal opinion nor medical advice. Although ERIS has endeavored to present you with information that is accurate, ERIS disclaims, any and all liability for any errors, omissions, or inaccuracies in such information and data, whether attributable to inadvertence, negligence or otherwise, and for any consequences arising therefrom. Liability on the part of ERIS is limited to the monetary value paid for this report.

Trademark and Copyright: You may not use the ERIS trademarks or attribute any work to ERIS other than as outlined above. This Service and Report (s) are protected by copyright owned by ERIS Information Limited Partnership. Copyright in data used in the Service or Report(s) (the "Data") is owned by ERIS or its licensors. The Service, Report(s) and Data may not be copied or reproduced in whole or in any substantial part without prior written consent of ERIS.

Executive Summary

_			
$\nu r \cap$	nortv	Intorn	nation:
	DELLA	1111011	nauvn.

Project Property: 052314 Kennedy Road Study Area COS

Kennedy Road ROW from Elgin Mills to Major Mackenzie Markham ON

Order No: 21101500436

Project No: 300052314.0000

Order Information:

 Order No:
 21101500436

 Date Requested:
 October 15, 2021

Requested by:

Report Type:

R.J. Burnside & Associates Limited

Quote - Custom-Build Your Own Report

Historical/Products:

ERIS Xplorer <u>ERIS Xplorer</u>

Executive Summary: Report Summary

Database	Name	Searched	Project Property	Boundary to 0.00km	Total
AAGR	Abandoned Aggregate Inventory	Y	0	0	0
AGR	Aggregate Inventory	Y	0	0	0
AMIS	Abandoned Mine Information System	Y	0	0	0
ANDR	Anderson's Waste Disposal Sites	Y	0	0	0
AST	Aboveground Storage Tanks	Y	0	0	0
AUWR	Automobile Wrecking & Supplies	Y	0	0	0
BORE	Borehole	Y	0	0	0
CA	Certificates of Approval	Y	4	0	4
CDRY	Dry Cleaning Facilities	Y	0	0	0
CFOT	Commercial Fuel Oil Tanks	Y	1	0	1
CHEM	Chemical Manufacturers and Distributors	Y	0	0	0
СНМ	Chemical Register	Y	0	0	0
CNG	Compressed Natural Gas Stations	Y	0	0	0
COAL	Inventory of Coal Gasification Plants and Coal Tar Sites	Υ	0	0	0
CONV	Compliance and Convictions	Y	0	0	0
CPU	Certificates of Property Use	Y	0	0	0
DRL	Drill Hole Database	Y	0	0	0
DTNK	Delisted Fuel Tanks	Y	2	0	2
EASR	Environmental Activity and Sector Registry	Y	0	0	0
EBR	Environmental Registry	Y	0	0	0
ECA	Environmental Compliance Approval	Y	1	0	1
EEM	Environmental Effects Monitoring	Y	0	0	0
EHS	ERIS Historical Searches	Y	5	0	5
EIIS	Environmental Issues Inventory System	Y	0	0	0
EMHE	Emergency Management Historical Event	Y	0	0	0
EPAR	Environmental Penalty Annual Report	Y	0	0	0
EXP	List of Expired Fuels Safety Facilities	Y	0	0	0
FCON	Federal Convictions	Y	0	0	0
FCS	Contaminated Sites on Federal Land	Y	0	0	0
FOFT	Fisheries & Oceans Fuel Tanks	Y	0	0	0
FRST	Federal Identification Registry for Storage Tank Systems (FIRSTS)	Y	0	0	0
FST	Fuel Storage Tank	Y	0	0	0
FSTH	Fuel Storage Tank - Historic	Y	0	0	0
GEN	Ontario Regulation 347 Waste Generators Summary	Y	17	0	17
GHG	Greenhouse Gas Emissions from Large Facilities	Y	0	0	0
HINC	TSSA Historic Incidents	Y	0	0	0

Database	Name	Searched	Project Property	Boundary to 0.00km	Total
IAFT	Indian & Northern Affairs Fuel Tanks	Y	0	0	0
INC	Fuel Oil Spills and Leaks	Y	0	0	0
LIMO	Landfill Inventory Management Ontario	Y	0	0	0
MINE	Canadian Mine Locations	Y	0	0	0
MNR	Mineral Occurrences	Y	0	0	0
NATE	National Analysis of Trends in Emergencies System	Y	0	0	0
NCPL	(NATES) Non-Compliance Reports	Y	0	0	0
NDFT	National Defense & Canadian Forces Fuel Tanks	Y	0	0	0
NDSP	National Defense & Canadian Forces Spills	Υ	0	0	0
NDWD	National Defence & Canadian Forces Waste Disposal	Υ	0	0	0
NEBI	Sites National Energy Board Pipeline Incidents	Y	0	0	0
NEBP	National Energy Board Wells	Υ	0	0	0
NEES	National Environmental Emergencies System (NEES)	Υ	0	0	0
NPCB	National PCB Inventory	Y	0	0	0
NPRI	National Pollutant Release Inventory	Y	0	0	0
OGWE	Oil and Gas Wells	Y	0	0	0
OOGW	Ontario Oil and Gas Wells	Y	0	0	0
OPCB	Inventory of PCB Storage Sites	Y	0	0	0
ORD	Orders	Υ	0	0	0
PAP	Canadian Pulp and Paper	Υ	0	0	0
PCFT	Parks Canada Fuel Storage Tanks	Υ	0	0	0
PES	Pesticide Register	Y	0	0	0
PINC	Pipeline Incidents	Y	1	0	1
PRT	Private and Retail Fuel Storage Tanks	Y	0	0	0
PTTW	Permit to Take Water	Y	0	0	0
REC	Ontario Regulation 347 Waste Receivers Summary	Y	0	0	0
RSC	Record of Site Condition	Υ	0	0	0
RST	Retail Fuel Storage Tanks	Υ	0	0	0
SCT	Scott's Manufacturing Directory	Υ	0	0	0
SPL	Ontario Spills	Y	4	0	4
SRDS	Wastewater Discharger Registration Database	Υ	0	0	0
TANK	Anderson's Storage Tanks	Y	0	0	0
TCFT	Transport Canada Fuel Storage Tanks	Y	0	0	0
VAR	Variances for Abandonment of Underground Storage Tanks	Y	0	0	0
WDS	Waste Disposal Sites - MOE CA Inventory	Y	0	0	0
WDSH	Waste Disposal Sites - MOE 1991 Historical Approval Inventory	Υ	0	0	0
WWIS	Water Well Information System	Y	36	0	36
		Total:	71	0	71

Executive Summary: Site Report Summary - Project Property

Map Key	DB	Company/Site Name	Address	Dir/Dist (m)	Elev diff (m)	Page Number
1	wwis		ON	SSW/0.0	-0.65	<u>26</u>
			Well ID: 7260145			
2	GEN	INDUSTRIAL PROPERTY SERVICES	10377 KENNEDY ROAD UNIONVILLE ON L6C 1N8	SE/0.0	-1.00	<u>27</u>
<u>3</u>	wwis		lot 23 con 6 ON	NNE/0.0	0.00	<u>27</u>
			Well ID: 6903827			
<u>4</u>	wwis		ON	E/0.0	-1.00	<u>32</u>
			Well ID: 7250028			
<u>5</u>	wwis		10476 KENNEDY ROAD lot 23 con 5 ON	NNW/0.0	0.56	<u>32</u>
			Well ID: 6929295			
<u>6</u>	wwis		lot 24 con 5 ON	NNW/0.0	0.00	38
			Well ID: 6903578			
7	SPL		10476 Kennedy Road Markham ON L6C 1N9	NNW/0.0	1.00	<u>41</u>
<u>8</u>	wwis		lot 24 con 5	NNW/0.0	0.00	44
_			ON Well ID: 7340440			<u>41</u>

Map Key	DB	Company/Site Name	Address	Dir/Dist (m)	Elev diff (m)	Page Number
<u>9</u>	wwis		KENNEDY ROAD & MAJOR MACKENZIE Markham ON Well ID: 7111114	SSE/0.0	-1.00	<u>43</u>
<u>10</u>	WWIS		KENNEDY RD lot 24 con 6 UNIONVILLE ON	N/0.0	0.00	<u>46</u>
<u>11</u>	wwis		Well ID: 7193824 lot 24 con 6 ON	NNE/0.0	-0.73	<u>48</u>
			Well ID: 7370389			
12	wwis		lot 24 con 5 ON Well ID: 6908817	NNW/0.0	1.00	49
<u>13</u>	wwis		lot 22 con 5 ON	SSW/0.0	-3.33	<u>51</u>
<u>14</u>	GEN	GATES OF MARKHAM LIMITED/ANGUS GLEN GOLF	Well ID: 6903575 10228 KENNEDY ROAD MARKHAM ON L6C 1N9	\$/0.0	-3.89	<u>53</u>
<u>14</u>	DTNK	Angus Glen Farm (1996) Ltd	10228 Kennedy Rd MARKHAM ON L6C 1N9	S/0.0	-3.89	<u>53</u>
<u>14</u>	GEN	GATES OF MARKHAM LIMITED/ANGUS GLEN GOLF	10228 KENNEDY ROAD MARKHAM ON L6C 1N9	S/0.0	-3.89	<u>54</u>
<u>14</u>	GEN	GATES OF MARKHAM LIMITED/ANGUS GLEN GOLF	10228 KENNEDY ROAD MARKHAM ON L6C 1N9	S/0.0	-3.89	<u>54</u>
<u>14</u>	GEN	GATES OF MARKHAM LIMITED/ANGUS GLEN GOLF	10228 KENNEDY ROAD MARKHAM ON L6C 1N9	\$/0.0	-3.89	<u>55</u>

Map Key	DB	Company/Site Name	Address	Dir/Dist (m)	Elev diff (m)	Page Number
<u>14</u>	GEN	GATES OF MARKHAM LIMITED/ANGUS GLEN GOLF	10228 KENNEDY ROAD MARKHAM ON L6C 1N9	S/0.0	-3.89	<u>55</u>
<u>14</u>	GEN	GATES OF MARKHAM LIMITED/ANGUS GLEN GOLF	10228 KENNEDY ROAD MARKHAM ON	S/0.0	-3.89	<u>56</u>
<u>14</u>	CFOT	ANGUS GLEN FARM (1996) LTD	10228 KENNEDY RD MARKHAM L6C 1N9 ON CA ON	S/0.0	-3.89	<u>56</u>
<u>14</u>	GEN	GATES OF MARKHAM LIMITED/ANGUS GLEN GOLF	10228 KENNEDY ROAD MARKHAM ON L6C 1N9	S/0.0	-3.89	<u>56</u>
<u>14</u>	GEN	GATES OF MARKHAM LIMITED/ANGUS GLEN GOLF	10228 KENNEDY ROAD MARKHAM ON L6C 1N9	S/0.0	-3.89	<u>57</u>
14	GEN	GATES OF MARKHAM LIMITED/ANGUS GLEN GOLF	10228 KENNEDY ROAD MARKHAM ON L6C 1N9	S/0.0	-3.89	<u>57</u>
14	GEN	GATES OF MARKHAM LIMITED/ANGUS GLEN GOLF	10228 KENNEDY ROAD MARKHAM ON L6C 1N9	S/0.0	-3.89	<u>57</u>
14	GEN	GATES OF MARKHAM LIMITED/ANGUS GLEN GOLF	10228 KENNEDY ROAD MARKHAM ON L6C 1N9	S/0.0	-3.89	<u>58</u>
<u>14</u>	DTNK	ANGUS GLEN FARM (1996) LTD	10228 KENNEDY RD MARKHAM L6C 1N9 ON CA ON	S/0.0	-3.89	<u>58</u>

Map Key	DB	Company/Site Name	Address	Dir/Dist (m)	Elev diff (m)	Page Number
<u>14</u>	GEN	GATES OF MARKHAM LIMITED/ANGUS GLEN GOLF	10228 KENNEDY ROAD MARKHAM ON L6C 1N9	S/0.0	-3.89	<u>59</u>
<u>14</u>	GEN	GATES OF MARKHAM LIMITED/ANGUS GLEN GOLF	10228 KENNEDY ROAD MARKHAM ON L6C 1N9	S/0.0	-3.89	<u>59</u>
<u>15</u>	wwis		lot 24 con 6 ON	N/0.0	-0.67	60
<u>16</u>	EHS		Well ID: 6903829 10539 Kennedy Road Markham ON L6C 1N8	N/0.0	-1.00	· <u>63</u>
<u>17</u>	wwis		lot 21 con 5 ON <i>Well ID</i> : 6923625	S/0.0	-9.68	<u>63</u>
<u>18</u>	wwis		lot 21 con 6 ON <i>Well ID</i> : 6903819	SSE/0.0	-8.96	<u>67</u>
<u>19</u>	wwis		10715 KENNEDY RD lot 25 con 6 Markham ON Well ID: 7181506	N/0.0	0.98	<u>70</u>
<u>20</u>	ECA	Angus Glen Development (2003) Ltd.	10080 Kennedy Rd Markham ON L6C 1N9	S/0.0	-17.19	<u>74</u>
<u>20</u>	EHS		10080 Kennedy Road Markham ON	S/0.0	-17.19	74
<u>21</u>	wwis		10725 KENNEDY RD lot 25 con 6 UNIONVILLE ON	N/0.0	-0.61	<u>75</u>

Map Key	DB	Company/Site Name	Address	Dir/Dist (m)	Elev diff (m)	Page Number
			Well ID : 6929074			
<u>22</u>	WWIS		lot 21 con 6 ON	SSE/0.0	-11.02	<u>78</u>
			Well ID : 6912949			
<u>23</u>	wwis		lot 25 con 6 ON	NNW/0.0	2.00	<u>80</u>
			Well ID: 6919388			
<u>24</u>	wwis		lot 21 con 5 ON	S/0.0	-16.61	<u>85</u>
			Well ID: 6923480			
<u>25</u>	WWIS		lot 21 con 5 ON	S/0.0	-16.56	<u>86</u>
			Well ID: 6922816			
<u>26</u>	WWIS		lot 25 con 6 ON	N/0.0	-1.00	<u>92</u>
			Well ID: 6903831			
<u>27</u>	wwis		ON	SSE/0.0	-10.97	<u>95</u>
			Well ID: 7218632			
<u>28</u>	wwis		KENNEDY RD. lot 25 con 6 Markham ON	NNW/0.0	2.00	<u>96</u>
			Well ID: 7134480			
<u>29</u>	WWIS		lot 21 con 6 ON	SSE/0.0	-12.15	<u>99</u>
			Well ID: 6903820			
<u>30</u>	WWIS		lot 25 con 6 ON	N/0.0	0.05	<u>101</u>
			Well ID: 6903830			

Map Key	DB	Company/Site Name	Address	Dir/Dist (m)	Elev diff (m)	Page Number
<u>31</u>	EHS		4522 Major Mackenzie Drive East Markham ON L6C 1K6	SSE/0.0	-14.07	104
<u>31</u>	GEN	Imperial Oil	4522 Major Mackenzie Drive East Markham ON L6C 1K6	SSE/0.0	-14.07	104
<u>31</u>	EHS		4522 MAJOR MACKENZIE DR MARKHAM ON	SSE/0.0	-14.07	104
<u>32</u>	EHS		Elgin Mills Rd Ekennedy Rd Markham ON	NNW/0.0	1.25	<u>105</u>
33	wwis		4522 MAHOR MACKENZIE DR MARKHAM ON Well ID: 6930839	SSE/0.0	-14.02	<u>105</u>
34	wwis		MAJOR MACKENZIE DR. lot 21 con 5 Markham ON Well ID: 7141955	SSE/0.0	-16.39	107
<u>35</u>	SPL	TRANSPORT TRUCK	KENNEDY & MAJOR MCKENZIE, ABOVE HWY #7 MOTOR VEHICLE (OPERATING FLUID) MARKHAM TOWN ON	SSE/0.0	-15.04	<u>11</u>
<u>35</u>	СА	ANGUS GLEN DEVELOPMENT LTD.	MAJ.MACKENZIE DR/KENNEDY RD. MARKHAM TOWN ON	SSE/0.0	-15.04	11
<u>35</u>	CA	ANGUS GLEN DEVELOPMENT LTD.	MAJ.MACKENZIE DR/KENNEDY RD. MARKHAM TOWN ON	SSE/0.0	-15.04	<u>11</u>

Map Key	DB	Company/Site Name	Address	Dir/Dist (m)	Elev diff (m)	Page Number
<u>35</u>	CA	MATTAMY (UNIONVILLE) INC.	SE.MAJ.MACKENZIE DR/KENNEDY RD MARKHAM TOWN ON	SSE/0.0	-15.04	<u>11</u>
<u>35</u>	CA	ANGUS GLEN DEVELOPMENT LTD.	MAJOR MACKENZIE DR./KENNEDY RD MARKHAM TOWN ON	SSE/0.0	-15.04	11
<u>35</u>	GEN	WINDMILLS GOLF CLUB LTD.	KENNEDY ROAD, NORTH OF MAJOR MCKENZIE C/O BOX 426 UNIONVILLE ON L3R 5V1	SSE/0.0	-15.04	113
<u>35</u>	GEN	WINDMILLS GOLF CLUB LTD. 41-313	KENNEDY ROAD, NORTH OF MAJOR MCKENZIE C/O BOX 426 UNIONVILLE ON L3R 5V1	SSE/0.0	-15.04	113
<u>36</u>	WWIS		ELGIN MILLS RD UNIONVILLE ON Well ID: 7040063	N/0.0	0.93	114
<u>37</u>	WWIS		lot 20 con 5 ON <i>Well ID:</i> 6925330	SSE/0.0	-13.56	120
<u>37</u>	WWIS		lot 20 con 5 ON <i>Well ID:</i> 6925331	SSE/0.0	-13.56	121
<u>38</u>	wwis		lot 26 con 5 ON <i>Well ID:</i> 6922426	NNW/0.0	-2.07	122
<u>39</u>	wwis		MAJOR MAKENZIE 16TH AVE. lot 20 con 6 MARKHAM ON Well ID: 7136856	SSE/0.0	-13.12	123
<u>40</u>	WWIS		MAJOR MACKENZIE lot 20 con 6 MARKHAM ON	SSE/0.0	-13.12	126

Map Key	DB	Company/Site Name	Address	Dir/Dist (m)	Elev diff (m)	Page Number
			Well ID: 7206235			
<u>41</u>	WWIS		lot 20 con 5 ON	S/0.0	-18.26	128
			Well ID: 6915314			
<u>42</u>	WWIS		lot 20 con 5 ON	S/0.0	-15.53	<u>131</u>
			Well ID: 6924816			
<u>43</u>	WWIS		lot 26 con 6 ON	N/0.0	-1.25	<u>136</u>
			Well ID: 6903836			
<u>44</u>	SPL	Enbridge Gas Distribution	9990 Kennedy Rd., Unit #1 Markham ON	SSE/0.0	-13.47	138
<u>44</u>	PINC	PIPELINE HIT - 1"	9990 KENNEDY RD, UNIT#1,,MARKHAM, ON,L6C 0M4,CA ON	SSE/0.0	-13.47	<u>139</u>
<u>45</u>	SPL	MAPLE LEAF CARTAGE	4495 MAJOR MACKENZIE RD. E. & KENNEDY TRANSPORT TRUCK (CARGO) MARKHAM TOWN ON L6C 1K4	S/0.0	-14.37	<u>13</u>

Executive Summary: Site Report Summary - Surrounding Properties

MapDBCompany/Site NameAddressDir/Dist (m)Elev DiffPageKey(m)Number

No records found in the selected databases for the surrounding properties.

Executive Summary: Summary By Data Source

CA - Certificates of Approval

A search of the CA database, dated 1985-Oct 30, 2011* has found that there are 4 CA site(s) within approximately 0.00 kilometers of the project property.

Site	<u>Address</u>	Distance (m)	Map Key
MATTAMY (UNIONVILLE) INC.	SE.MAJ.MACKENZIE DR/KENNEDY RD MARKHAM TOWN ON	0.0	<u>35</u>
ANGUS GLEN DEVELOPMENT LTD.	MAJ.MACKENZIE DR/KENNEDY RD. MARKHAM TOWN ON	0.0	<u>35</u>
ANGUS GLEN DEVELOPMENT LTD.	MAJOR MACKENZIE DR./KENNEDY RD MARKHAM TOWN ON	0.0	<u>35</u>
ANGUS GLEN DEVELOPMENT LTD.	MAJ.MACKENZIE DR/KENNEDY RD. MARKHAM TOWN ON	0.0	<u>35</u>

CFOT - Commercial Fuel Oil Tanks

A search of the CFOT database, dated Feb 28, 2022 has found that there are 1 CFOT site(s) within approximately 0.00 kilometers of the project property.

Site	<u>Address</u>	Distance (m)	<u>Map Key</u>
ANGUS GLEN FARM (1996) LTD	10228 KENNEDY RD MARKHAM L6C 1N9 ON CA ON	0.0	<u>14</u>

DTNK - Delisted Fuel Tanks

A search of the DTNK database, dated Feb 28, 2022 has found that there are 2 DTNK site(s) within approximately 0.00 kilometers of the project property.

<u>Site</u>	<u>Address</u>	<u>Distance (m)</u>	<u>Map Key</u>
Angus Glen Farm (1996) Ltd	10228 Kennedy Rd MARKHAM ON L6C 1N9	0.0	<u>14</u>

<u>Site</u>	<u>Address</u>	<u>Distance (m)</u>	<u>Map Key</u>
ANGUS GLEN FARM (1996) LTD	10228 KENNEDY RD MARKHAM L6C 1N9 ON CA ON	0.0	<u>14</u>

ECA - Environmental Compliance Approval

A search of the ECA database, dated Oct 2011- Apr 30, 2022 has found that there are 1 ECA site(s) within approximately 0.00 kilometers of the project property.

<u>Site</u>	<u>Address</u>	Distance (m)	<u>Map Key</u>
Angus Glen Development (2003) Ltd.	10080 Kennedy Rd Markham ON L6C 1N9	0.0	<u>20</u>

EHS - ERIS Historical Searches

A search of the EHS database, dated 1999-Mar 31, 2022 has found that there are 5 EHS site(s) within approximately 0.00 kilometers of the project property.

Site	Address 10539 Kennedy Road Markham ON L6C 1N8	Distance (m) 0.0	Map Key 16
	10080 Kennedy Road Markham ON	0.0	<u>20</u>
	4522 MAJOR MACKENZIE DR MARKHAM ON	0.0	<u>31</u>
	4522 Major Mackenzie Drive East Markham ON L6C 1K6	0.0	<u>31</u>
	Elgin Mills Rd Ekennedy Rd Markham ON	0.0	<u>32</u>

GEN - Ontario Regulation 347 Waste Generators Summary

A search of the GEN database, dated 1986-Feb 28, 2022 has found that there are 17 GEN site(s) within approximately 0.00 kilometers of the project property.

Site INDUSTRIAL PROPERTY SERVICES	Address 10377 KENNEDY ROAD UNIONVILLE ON L6C 1N8	Distance (m) 0.0	Map Key
GATES OF MARKHAM LIMITED/ANGUS GLEN GOLF	10228 KENNEDY ROAD MARKHAM ON L6C 1N9	0.0	<u>14</u>
GATES OF MARKHAM LIMITED/ANGUS GLEN GOLF	10228 KENNEDY ROAD MARKHAM ON L6C 1N9	0.0	<u>14</u>
GATES OF MARKHAM LIMITED/ANGUS GLEN GOLF	10228 KENNEDY ROAD MARKHAM ON L6C 1N9	0.0	<u>14</u>
GATES OF MARKHAM LIMITED/ANGUS GLEN GOLF	10228 KENNEDY ROAD MARKHAM ON L6C 1N9	0.0	<u>14</u>
GATES OF MARKHAM LIMITED/ANGUS GLEN GOLF	10228 KENNEDY ROAD MARKHAM ON L6C 1N9	0.0	<u>14</u>
GATES OF MARKHAM LIMITED/ANGUS GLEN GOLF	10228 KENNEDY ROAD MARKHAM ON L6C 1N9	0.0	<u>14</u>
GATES OF MARKHAM LIMITED/ANGUS GLEN GOLF	10228 KENNEDY ROAD MARKHAM ON L6C 1N9	0.0	<u>14</u>
GATES OF MARKHAM LIMITED/ANGUS GLEN GOLF	10228 KENNEDY ROAD MARKHAM ON	0.0	<u>14</u>
GATES OF MARKHAM LIMITED/ANGUS GLEN GOLF	10228 KENNEDY ROAD MARKHAM ON L6C 1N9	0.0	<u>14</u>
GATES OF MARKHAM LIMITED/ANGUS GLEN GOLF	10228 KENNEDY ROAD MARKHAM ON L6C 1N9	0.0	<u>14</u>

<u>Site</u>	<u>Address</u>	Distance (m)	Map Key
GATES OF MARKHAM LIMITED/ANGUS GLEN GOLF	10228 KENNEDY ROAD MARKHAM ON L6C 1N9	0.0	<u>14</u>
GATES OF MARKHAM LIMITED/ANGUS GLEN GOLF	10228 KENNEDY ROAD MARKHAM ON L6C 1N9	0.0	14
GATES OF MARKHAM LIMITED/ANGUS GLEN GOLF	10228 KENNEDY ROAD MARKHAM ON L6C 1N9	0.0	14
Imperial Oil	4522 Major Mackenzie Drive East Markham ON L6C 1K6	0.0	31
WINDMILLS GOLF CLUB LTD.	KENNEDY ROAD, NORTH OF MAJOR MCKENZIE C/O BOX 426 UNIONVILLE ON L3R 5V1	0.0	<u>35</u>
WINDMILLS GOLF CLUB LTD. 41-313	KENNEDY ROAD, NORTH OF MAJOR MCKENZIE C/O BOX 426 UNIONVILLE ON L3R 5V1	0.0	<u>35</u>

PINC - Pipeline Incidents

A search of the PINC database, dated Feb 28, 2021 has found that there are 1 PINC site(s) within approximately 0.00 kilometers of the project property.

<u>Site</u>	<u>Address</u>	Distance (m)	<u>Map Key</u>
PIPELINE HIT - 1"	9990 KENNEDY RD, UNIT#1,,MARKHAM, ON,L6C 0M4,CA ON	0.0	<u>44</u>

SPL - Ontario Spills

A search of the SPL database, dated 1988-Sep 2020; Dec 2020-Mar 2021 has found that there are 4 SPL site(s) within approximately 0.00 kilometers of the project property.

<u>Site</u>	<u>Address</u>	Distance (m)	<u>Map Key</u>
	10476 Kennedy Road Markham ON L6C 1N9	0.0	<u>7</u>

<u>Site</u>	<u>Address</u>	Distance (m)	Map Key
TRANSPORT TRUCK	KENNEDY & MAJOR MCKENZIE, ABOVE HWY #7 MOTOR VEHICLE (OPERATING FLUID) MARKHAM TOWN ON	0.0	<u>35</u>
Enbridge Gas Distribution	9990 Kennedy Rd., Unit #1 Markham ON	0.0	<u>44</u>
MAPLE LEAF CARTAGE	4495 MAJOR MACKENZIE RD. E. & KENNEDY TRANSPORT TRUCK (CARGO) MARKHAM TOWN ON L6C 1K4	0.0	<u>45</u>

WWIS - Water Well Information System

A search of the WWIS database, dated Sep 30, 2021 has found that there are 36 WWIS site(s) within approximately 0.00 kilometers of the project property.

Site	<u>Address</u>	Distance (m)	Map Key
	ON	0.0	1
	Well ID: 7260145		
	lot 23 con 6 ON	0.0	<u>3</u>
	Well ID: 6903827		
	ON	0.0	<u>4</u>
	Well ID: 7250028		
	10476 KENNEDY ROAD lot 23 con 5 ON	0.0	<u>5</u>
	Well ID: 6929295		
	lot 24 con 5 ON	0.0	<u>6</u>
	Well ID: 6903578		
	lot 24 con 5 ON	0.0	<u>8</u>
	Well ID: 7340440		

c	i٤	^
J	IL	c

<u>Address</u>	Distance (m)	Map Key
KENNEDY ROAD & MAJOR MACKENZIE Markham ON	0.0	<u>9</u>
Well ID: 7111114		
KENNEDY RD lot 24 con 6 UNIONVILLE ON	0.0	<u>10</u>
Well ID: 7193824		
lot 24 con 6 ON	0.0	<u>11</u>
Well ID: 7370389		
lot 24 con 5 ON	0.0	<u>12</u>
Well ID: 6908817		
lot 22 con 5 ON	0.0	<u>13</u>
Well ID: 6903575		
lot 24 con 6 ON	0.0	<u>15</u>
Well ID: 6903829		
lot 21 con 5 ON	0.0	<u>17</u>
Well ID: 6923625		
lot 21 con 6 ON	0.0	<u>18</u>
Well ID: 6903819		
10715 KENNEDY RD lot 25 con 6 Markham ON	0.0	<u>19</u>
Well ID: 7181506		
10725 KENNEDY RD lot 25 con 6 UNIONVILLE ON	0.0	<u>21</u>
Well ID: 6929074		
lot 21 con 6 ON	0.0	<u>22</u>
Well ID: 6912949		
lot 25 con 6 ON	0.0	<u>23</u>

Site	<u>Address</u>	Distance (m)	Map Key
	Well ID: 6919388		
	lot 21 con 5 ON	0.0	<u>24</u>
	Well ID: 6923480		
	lot 21 con 5 ON	0.0	<u>25</u>
	Well ID: 6922816		
	lot 25 con 6 ON	0.0	<u>26</u>
	Well ID: 6903831		
	ON	0.0	<u>27</u>
	Well ID: 7218632		
	KENNEDY RD. lot 25 con 6 Markham ON	0.0	<u>28</u>
	Well ID: 7134480		
	lot 21 con 6 ON	0.0	<u>29</u>
	Well ID: 6903820		
	lot 25 con 6 ON	0.0	<u>30</u>
	Well ID: 6903830		
	4522 MAHOR MACKENZIE DR MARKHAM ON	0.0	<u>33</u>
	Well ID: 6930839		
	MAJOR MACKENZIE DR. lot 21 con 5 Markham ON	0.0	<u>34</u>
	Well ID: 7141955		
	ELGIN MILLS RD UNIONVILLE ON	0.0	<u>36</u>
	Well ID: 7040063		

lot 20 con 5 ON

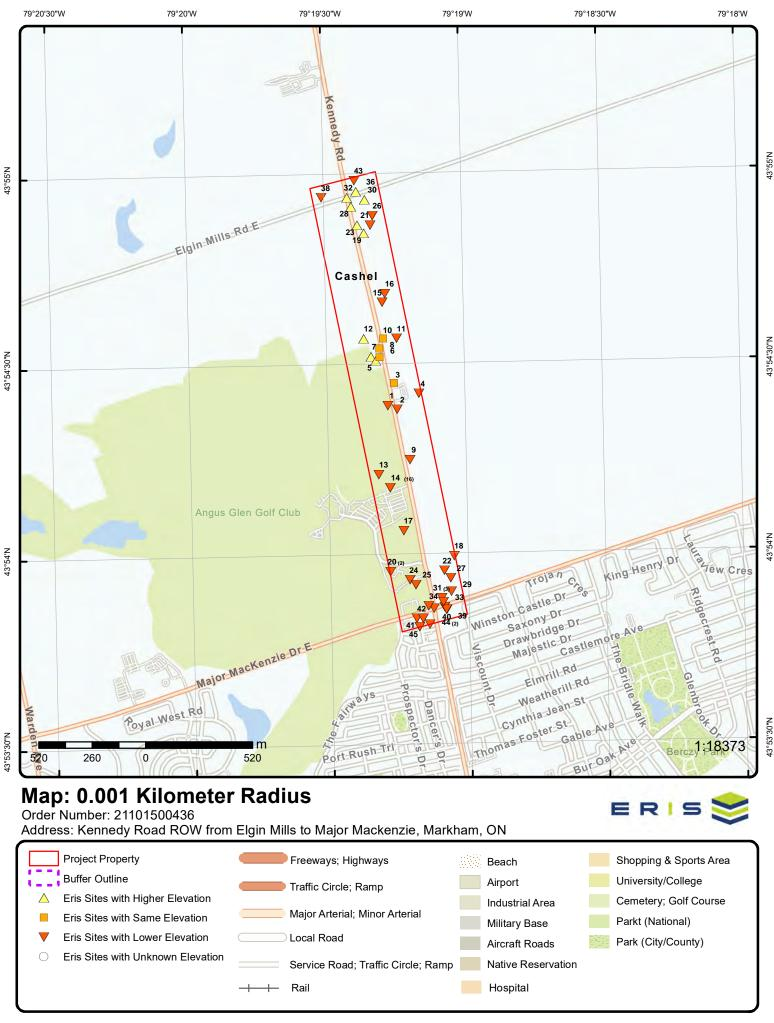
Well ID: 6925330

0.0

<u>37</u>

_	• • •	
•	ıtΔ	
·	110	

<u>Address</u>	Distance (m)	<u>Map Key</u>
lot 20 con 5 ON	0.0	<u>37</u>
Well ID: 6925331		
lot 26 con 5 ON	0.0	38
Well ID: 6922426		
MAJOR MAKENZIE 16TH AVE. lot 20 con 6 MARKHAM ON	0.0	<u>39</u>
Well ID: 7136856		
MAJOR MACKENZIE lot 20 con 6 MARKHAM ON	0.0	<u>40</u>
Well ID: 7206235		
lot 20 con 5 ON	0.0	<u>41</u>
Well ID: 6915314		
lot 20 con 5 ON	0.0	<u>42</u>
Well ID: 6924816		
lot 26 con 6 ON	0.0	<u>43</u>
Well ID: 6903836		





Aerial Year: 2019 Order Number: 21101500436

Address: Kennedy Road ROW from Elgin Mills to Major Mackenzie, Markham,



Topographic Map

Address: Kennedy Road ROW from Elgin Mills to Major Mackenzie, ON



Order Number: 21101500436

Detail Report

Мар Кеу	Number Record		Direction/ Distance (m)	Elev/Diff (m)	Site	DB
1	1 of 1		SSW/0.0	220.2 / -0.65	ON	wwis
Well ID:		7260145			Data Entry Status:	Yes
Constructio	n Date:				Data Src:	
Primary Wat	ter Use:				Date Received:	3/30/2016
Sec. Water l					Selected Flag:	TRUE
Final Well S	tatus:				Abandonment Rec:	
Water Type:	;				Contractor:	6809
Casing Mate	erial:				Form Version:	8
Audit No:		C29948			Owner:	
Tag:		A177533			Street Name:	
Constructio	n				County:	YORK AND TORONTO
Method:					-	
Elevation (n	n):				Municipality:	MARKHAM TOWN (MARKHAM TWP)
Elevation Re	eliability:				Site Info:	
Depth to Be	drock:				Lot:	
Well Depth:					Concession:	
Overburden	/Bedrock:				Concession Name:	
Pump Rate:					Easting NAD83:	
Static Water	r Level:				Northing NAD83:	
Flowing (Y/I	N):				Zone:	
Flow Rate:					UTM Reliability:	
Clear/Cloud	ly:					
PDF URL (Ma	ap):					
Additional D	etail(s) (Ma	<u>p)</u>				
Well Comple	eted Date:	,	2015/03/25			
Year Comple			2015			
Depth (m):	, tou.	-				
Latitude:		4	43.9065036494243			
Longitude: Path:			79.3213898960085			
Bore Hole In	formation					
Bore Hole II	D:	100591633	36		Elevation:	
DP2BR:					Elevrc:	
Spatial State	us:				Zone:	17
Code OB:					East83:	634793.00
Code OB De	esc:				North83:	4862858.00
Open Hole:					Org CS:	UTM83
Cluster Kind	d:				UTMRC:	4
Date Comple	eted:	25-Mar-20	15 00:00:00		UTMRC Desc:	margin of error : 30 m - 100 m
Remarks:					Location Method:	wwr
Elevrc Desc:						
Location Sol						
Improvemen						
lmprovemen						
Source Revi		ent:				
Sunnlier Cor	mmont.					

Order No: 21101500436

Supplier Comment:

Map Key Number of Direction/ Elev/Diff Site DB Records Distance (m) (m)

INDUSTRIAL PROPERTY SERVICES

YORK AND TORONTO

Order No: 21101500436

GEN

10377 KENNEDY ROAD
UNIONVILLE ON L6C 1N8

219.9 / -1.00

 Generator No:
 ON0640300
 Status:

 SIC Code:
 6351
 Co Admin:

SE/0.0

SIC Description: GARAGES(GEN. REPAIR) Choice of Contact:
Approval Years: 86,87,88,89,90 Phone No Admin:

PO Box No: Contam. Facility:
Country: MHSW Facility:

Detail(s)

2

Waste Class: 213

1 of 1

Waste Class Desc: PETROLEUM DISTILLATES

Waste Class: 252

Waste Class Desc: WASTE OILS & LUBRICANTS

3 1 of 1 NNE/0.0 220.9 / 0.00 lot 23 con 6 ON WWIS

Well ID: 6903827 Data Entry Status:

Construction Date: Data Src:

 Primary Water Use:
 Livestock
 Date Received:
 7/18/1963

 Sec. Water Use:
 Domestic
 Selected Flag:
 TRUE

 Final Well Status:
 Water Supply
 Abandonment Rec:

Water Supply

Water Type:
Casing Material:
Audit No:

Water Supply
Abandonment Rec:
Stratus:
Stratus:
Stratus:
Abandonment Rec:
Stratus:

Tag: Street Name: Construction County:

Method:

Elevation (m):Municipality:MARKHAM TOWN (MARKHAM TWP)Elevation Reliability:Site Info:

Depth to Bedrock:Lot:023Well Depth:Concession:06

Overburden/Bedrock:Concession Name:CONPump Rate:Easting NAD83:Static Water Level:Northing NAD83:

Flow Rate:

Northing NAD83:

Flowing (Y/N):

Zone:

UTM Reliability:

Clear/Cloudy:
PDF URL (Map):

Additional Detail(s) (Map)

 Well Completed Date:
 1963/01/10

 Year Completed:
 1963

 Depth (m):
 56.388

Latitude: 43.9074703762729 **Longitude:** -79.3210053112164

Path:

Bore Hole Information

 Bore Hole ID:
 10494554
 Elevation:

 DP2BR:
 Elevrc:

Spatial Status: Zone: 17

Code OB: East83: 634821.70

DB Map Key Number of Direction/ Elev/Diff Site Records Distance (m) (m)

Location Method:

4862966.00

Order No: 21101500436

Code OB Desc: North83: Org CS:

Open Hole:

Cluster Kind: UTMRC: Date Completed: 10-Jan-1963 00:00:00 UTMRC Desc: margin of error: 100 m - 300 m

Remarks: Elevrc Desc:

Location Source Date: Improvement Location Source:

Improvement Location Method: Source Revision Comment: Supplier Comment:

Overburden and Bedrock

Materials Interval

Formation ID: 932721514

Layer: 5 Color: 6 General Color: **BROWN**

Mat1: **MEDIUM SAND** Most Common Material:

Mat2: Mat2 Desc: Mat3: Mat3 Desc:

Formation Top Depth: 47.0 Formation End Depth: 53.0 Formation End Depth UOM:

Overburden and Bedrock

Materials Interval

932721519 Formation ID: Layer: 10 Color: 3 General Color: **BLUE** 09 Mat1:

Most Common Material: MEDIUM SAND

Mat2: Mat2 Desc: Mat3: Mat3 Desc:

Formation Top Depth: 180.0 Formation End Depth: 185.0 Formation End Depth UOM: ft

Overburden and Bedrock

Materials Interval

Formation ID: 932721513

Layer: 4 Color: 6 General Color: **BROWN** Mat1: 05 CLAY Most Common Material:

Mat2: Mat2 Desc: Mat3: Mat3 Desc:

40.0 Formation Top Depth: Formation End Depth: 47.0 Formation End Depth UOM: ft

Map Key Number of Direction/ Elev/Diff Site DB
Records Distance (m) (m)

Overburden and Bedrock

Materials Interval

Formation ID: 932721518

 Layer:
 9

 Color:
 3

 General Color:
 BLUE

 Mat1:
 05

 Most Common Material:
 CLAY

 Mat2:
 12

 Mat2 Desc:
 STONES

Mat3: Mat3 Desc:

Formation Top Depth: 145.0 Formation End Depth: 180.0 Formation End Depth UOM: ft

Overburden and Bedrock Materials Interval

Formation ID: 932721511

Layer: 2 **Color:** 6

 General Color:
 BROWN

 Mat1:
 05

 Most Common Material:
 CLAY

 Mat2:
 12

 Mat2 Desc:
 STONES

Mat3: Mat3 Desc:

Formation Top Depth: 4.0
Formation End Depth: 36.0
Formation End Depth UOM: ft

Overburden and Bedrock

Materials Interval

Formation ID: 932721512

 Layer:
 3

 Color:
 6

 General Color:
 BROWN

 Mat1:
 09

Most Common Material: MEDIUM SAND

Mat2: Mat2 Desc: Mat3: Mat3 Desc:

Formation Top Depth: 36.0 Formation End Depth: 40.0 Formation End Depth UOM: ft

Overburden and Bedrock

Materials Interval

Formation ID: 932721515

 Layer:
 6

 Color:
 3

 General Color:
 BLUE

 Mat1:
 05

 Most Common Material:
 CLAY

Mat2: Mat2 Desc:

Map Key Number of Direction/ Elev/Diff Site DB Records Distance (m) (m)

Mat3: Mat3 Desc:

Formation Top Depth: 53.0 Formation End Depth: 80.0 Formation End Depth UOM: ft

Overburden and Bedrock Materials Interval

Formation ID: 932721510

Layer: Color:

General Color:

Mat1: 11

Most Common Material:GRAVELMat2:05Mat2 Desc:CLAY

Mat3:

Mat3 Desc:

Formation Top Depth: 0.0 Formation End Depth: 4.0 Formation End Depth UOM: ft

Overburden and Bedrock

Materials Interval

 Formation ID:
 932721516

 Layer:
 7

 Color:
 2

 General Color:
 GREY

 Mat1:
 05

 Most Common Material:
 CLAY

 Mat2:
 12

STONES

Mat2 Desc: Mat3: Mat3 Desc:

Formation Top Depth: 80.0 Formation End Depth: 116.0 Formation End Depth UOM: ft

Overburden and Bedrock

Materials Interval

Formation ID: 932721517

 Layer:
 8

 Color:
 3

 General Color:
 BLUE

 Mat1:
 05

 Most Common Material:
 CLAY

Mat2: Mat2 Desc: Mat3: Mat3 Desc:

Formation Top Depth: 116.0 Formation End Depth: 145.0 Formation End Depth UOM: ft

Method of Construction & Well

<u>Use</u>

Method Construction ID: 966903827

Method Construction Code: 1

Map Key Number of Direction/ Elev/Diff Site DB
Records Distance (m) (m)

Method Construction:

Cable Tool

Other Method Construction:

Pipe Information

Alt Name:

 Pipe ID:
 11043124

 Casing No:
 1

 Comment:
 1

Construction Record - Casing

 Casing ID:
 930806806

 Layer:
 1

 Material:
 1

 Open Hole or Material:
 STEEL

 Depth From:
 181.0

 Casing Diameter:
 7.0

 Casing Diameter UOM:
 inch

 Casing Depth UOM:
 ft

Construction Record - Screen

 Screen ID:
 933387722

 Layer:
 1

 Slot:
 006

 Screen Top Depth:
 181.0

 Screen End Depth:
 185.0

Screen Material:

Screen Depth UOM: ft Screen Diameter UOM: inch Screen Diameter: 7.0

Results of Well Yield Testing

Pump Test ID: 996903827

Pump Set At:

Static Level:45.0Final Level After Pumping:110.0Recommended Pump Depth:180.0Pumping Rate:10.0

Flowing Rate:

Recommended Pump Rate: 10.0
Levels UOM: ft
Rate UOM: GPM
Water State After Test Code: 1
Water State After Test: CLEAR
Pumping Test Method: 1
Pumping Duration HR: 12

Water Details

Flowing:

Pumping Duration MIN:

Water ID: 933987472

 Layer:
 1

 Kind Code:
 1

 Kind:
 FRESH

 Water Found Depth:
 180.0

 Water Found Depth UOM:
 ft

0 No Map Key Number of Direction/ Elev/Diff Site DΒ Records Distance (m) (m)

E/0.0 219.9 / -1.00 4 1 of 1 **WWIS** ON

Well ID: 7250028

Construction Date: Primary Water Use: Sec. Water Use: Final Well Status: Water Type: Casing Material:

Audit No: C26805 A169148 Tag:

Construction Method: Elevation (m): Elevation Reliability: Depth to Bedrock: Well Depth:

Overburden/Bedrock: Pump Rate: Static Water Level: Flowing (Y/N): Flow Rate: Clear/Cloudy:

PDF URL (Map):

Additional Detail(s) (Map)

Well Completed Date: 2014/09/09 2014 Year Completed:

Depth (m):

Latitude: 43.9069980027494 -79.3194955657692 Longitude:

Path:

Bore Hole Information

Bore Hole ID: 1005740833

DP2BR: Spatial Status: Code OB: Code OB Desc: Open Hole: Cluster Kind:

Date Completed: 09-Sep-2014 00:00:00

Remarks: Elevrc Desc:

Location Source Date:

Improvement Location Source: Improvement Location Method: Source Revision Comment: Supplier Comment:

1 of 1

10476 KENNEDY ROAD lot 23 con 5

ON

6929295 Data Entry Status:

Data Src:

221.4 / 0.56

8/24/2005 Date Received: Selected Flag: TRUE

Abandonment Rec:

Data Entry Status: Yes

Data Src:

Date Received: 10/14/2015 Selected Flag: TRUE Abandonment Rec: 7215

Contractor: Form Version: 8 Owner:

Street Name:

YORK AND TORONTO County:

MARKHAM TOWN (MARKHAM TWP) Municipality: Site Info:

Lot: Concession: Concession Name: Easting NAD83: Northing NAD83: Zone: UTM Reliability:

Elevation:

Elevrc: Zone: 17

East83: 634944.00 4862916.00 North83: Org CS: UTM83 UTMRC:

margin of error: 30 m - 100 m **UTMRC Desc:**

Location Method:

erisinfo.com | Environmental Risk Information Services

NNW/0.0

32

5

Well ID:

Order No: 21101500436

WWIS

Domestic

Final Well Status:

Water Supply

Construction Date:

Primary Water Use:

Sec. Water Use:

Map Key Number of Direction/ Elev/Diff Site DΒ Records Distance (m) (m)

Water Type: Contractor: 1663 Casing Material: Form Version:

Z24753 Audit No: Owner: A013038 10476 KENNEDY ROAD Tag: Street Name:

Construction County: YORK AND TORONTO Method: Elevation (m): Municipality: MARKHAM TOWN (MARKHAM TWP)

Elevation Reliability: Site Info: Depth to Bedrock: Lot: 023

Well Depth: Concession: 05 Overburden/Bedrock: Concession Name:

Pump Rate: Easting NAD83: Static Water Level: Northing NAD83: Flowing (Y/N): Zone:

Flow Rate: UTM Reliability:

PDF URL (Map): https://d2khazk8e83rdv.cloudfront.net/moe_mapping/downloads/2Water/Wells_pdfs/692\6929295.pdf

Additional Detail(s) (Map)

Clear/Cloudy:

2005/06/08 Well Completed Date: Year Completed: 2005 60.9 Depth (m):

Latitude: 43.9084765750874 Longitude: -79.322081645911 Path: 692\6929295.pdf

Bore Hole Information

Bore Hole ID: 11328264 Elevation: DP2BR: Elevrc:

Spatial Status: Zone: 17 634733.00 Code OB: East83: Code OB Desc: North83: 4863076.00 Open Hole: Org CS: UTM83 Cluster Kind: UTMRC:

Date Completed: 08-Jun-2005 00:00:00 **UTMRC Desc:** margin of error: 30 m - 100 m

Order No: 21101500436

Remarks: Location Method: wwr Elevrc Desc:

Location Source Date:

Improvement Location Source: Improvement Location Method: Source Revision Comment:

Supplier Comment:

Overburden and Bedrock

Materials Interval

933038745 Formation ID:

Layer: 2 Color: General Color: **GREY** Mat1: 05 Most Common Material: **CLAY** Mat2: 12 **STONES** Mat2 Desc:

Mat3:

Mat3 Desc: Formation Top Depth:

42.0 Formation End Depth: 51.20000076293945

Formation End Depth UOM:

DB Map Key Number of Direction/ Elev/Diff Site Records Distance (m) (m)

Overburden and Bedrock

Materials Interval

Formation ID: 933038739

Layer: Color: 6 General Color: **BROWN** 05 Mat1: Most Common Material: CLAY

Mat2: Mat2 Desc: Mat3: Mat3 Desc:

Formation Top Depth: 0.0

4.869999885559082 Formation End Depth:

Formation End Depth UOM:

Overburden and Bedrock

Materials Interval

933038742 Formation ID:

Layer: Color: 2 **GREY** General Color: Mat1: 05 Most Common Material: CLAY Mat2: 11 Mat2 Desc: **GRAVEL**

Mat3: Mat3 Desc:

30.799999237060547 Formation Top Depth: Formation End Depth: 35.060001373291016

Formation End Depth UOM:

Overburden and Bedrock

Materials Interval

Formation ID: 933038747

9 Layer: 2 Color: **GREY** General Color: 05 Mat1: Most Common Material: CLAY 06 Mat2: Mat2 Desc: SILT

Mat3:

Mat3 Desc:

Formation Top Depth: 53.900001525878906 Formation End Depth: 60.900001525878906

Formation End Depth UOM:

Overburden and Bedrock

Materials Interval

933038741 Formation ID:

Layer: 2 Color: General Color: **GREY** Mat1: 28 Most Common Material: SAND Mat2: **GRAVEL** Mat2 Desc:

Map Key Number of Direction/ Elev/Diff Site DB
Records Distance (m) (m)

Mat3: Mat3 Desc:

 Formation Top Depth:
 29.799999237060547

 Formation End Depth:
 30.799999237060547

Formation End Depth UOM: m

Overburden and Bedrock

Materials Interval

Formation ID: 933038743

 Layer:
 5

 Color:
 2

 General Color:
 GREY

 Mat1:
 08

Most Common Material: FINE SAND

Mat2: Mat2 Desc: Mat3: Mat3 Desc:

 Formation Top Depth:
 35.060001373291016

 Formation End Depth:
 39.599998474121094

Formation End Depth UOM: m

Overburden and Bedrock

Materials Interval

Formation ID: 933038746

 Layer:
 8

 Color:
 2

 General Color:
 GREY

 Mat1:
 08

Most Common Material: FINE SAND

Mat2: Mat2 Desc: Mat3: Mat3 Desc:

 Formation Top Depth:
 51.20000076293945

 Formation End Depth:
 53.900001525878906

Formation End Depth UOM: m

Overburden and Bedrock

Materials Interval

Formation ID: 933038740

 Layer:
 2

 Color:
 6

 General Color:
 BROWN

 Mat1:
 05

 Most Common Material:
 CLAY

 Mat2:
 11

 Mat2 Desc:
 GRAVEL

 Mat3:
 12

 Mat3 Desc:
 STONES

 Formation Top Depth:
 4.869999885559082

 Formation End Depth:
 29.799999237060547

Formation End Depth UOM: m

Overburden and Bedrock

Materials Interval

Formation ID: 933038744

Layer: 6

 Color:
 2

 General Color:
 GREY

 Mat1:
 28

 Most Common Material:
 SAND

 Mat2:
 11

 Mat2 Desc:
 GRAVEL

Mat3: Mat3 Desc:

Formation Top Depth: 39.599998474121094

Formation End Depth: 42.0 Formation End Depth UOM: m

Annular Space/Abandonment

Sealing Record

 Plug ID:
 933275738

 Layer:
 1

 Plug From:
 0.0

 Plug To:
 6.0

 Plug Depth UOM:
 m

Annular Space/Abandonment

Sealing Record

 Plug ID:
 933275737

 Layer:
 2

 Plug From:
 6.0

 Plug To:
 50.0

 Plug Depth UOM:
 m

Method of Construction & Well

<u>Use</u>

Method Construction ID:966929295Method Construction Code:2

Method Construction: Rotary (Convent.)

Other Method Construction:

Pipe Information

 Pipe ID:
 11343119

 Casing No:
 1

Comment: Alt Name:

Construction Record - Casing

Casing ID: 930873245

Layer: 1
Material: 1
Open Hole or Material: STEEL

Depth From: 0.0

Depth To: 52.099998474121094

Casing Diameter: 15.800000190734863

Casing Diameter UOM: cm
Casing Depth UOM: m

Construction Record - Screen

Screen ID: 933414334

Layer: 1

Slot: 8

 Screen Top Depth:
 52.099998474121094

 Screen End Depth:
 53.599998474121094

Screen Material: 1
Screen Depth UOM: m
Screen Diameter UOM: cm
Screen Diameter: 15.0

Results of Well Yield Testing

Pump Test ID: 11353378

Pump Set At:

Static Level: 26.0

Final Level After Pumping: 37.20000076293945

Recommended Pump Depth:

Pumping Rate: 79.0

Flowing Rate:

Recommended Pump Rate:

Levels UOM:mRate UOM:LPMWater State After Test Code:1Water State After Test:CLEARPumping Test Method:1Pumping Duration HR:1

Flowing:

Draw Down & Recovery

Pumping Duration MIN:

Pump Test Detail ID:11438824Test Type:Draw Down

Test Duration: 40

Test Level: 36.599998474121094

0

Test Level UOM: m

Draw Down & Recovery

 Pump Test Detail ID:
 11438825

 Test Type:
 Recovery

 Test Duration:
 40

 Test Level:
 28.0

 Test Level UOM:
 m

Draw Down & Recovery

Pump Test Detail ID:11438826Test Type:Draw Down

Test Duration: 30

Test Level: 35.900001525878906

Test Level UOM: m

Draw Down & Recovery

Pump Test Detail ID:11438830Test Type:RecoveryTest Duration:30

Test Level: 28.299999237060547

Test Level UOM: m

Draw Down & Recovery

Number of Direction/ Elev/Diff Site DΒ Map Key Records Distance (m) (m)

Pump Test Detail ID: 11438829 Test Type: Draw Down

Test Duration: 60

37.20000076293945 Test Level:

Test Level UOM:

Draw Down & Recovery

Pump Test Detail ID: 11438827 Test Type: Recovery Test Duration: 15

28.600000381469727 Test Level:

Test Level UOM: m

Draw Down & Recovery

11438828 Pump Test Detail ID: Test Type: Draw Down

Test Duration: 15

35.099998474121094 Test Level:

Test Level UOM: m

Water Details

6

Water ID: 934063869

Layer: Kind Code: Kind: **FRESH**

Water Found Depth: 31.0 Water Found Depth UOM: m

1 of 1

Well ID: 6903578 **Construction Date:**

Primary Water Use: Livestock **Domestic** Sec. Water Use: Final Well Status: Water Supply

Water Type: Casing Material: Audit No:

Tag: Construction

Method:

Elevation (m): Elevation Reliability:

Depth to Bedrock: Well Depth: Overburden/Bedrock:

Pump Rate:

Static Water Level: Flowing (Y/N):

Flow Rate: Clear/Cloudy: NNW/0.0 220.9 / 0.00 lot 24 con 5

ON

Data Entry Status: Data Src:

12/20/1960 Date Received: TRUE Selected Flag:

Abandonment Rec:

Contractor: 1413 Form Version:

Owner: Street Name:

YORK AND TORONTO County:

Municipality: MARKHAM TOWN (MARKHAM TWP)

WWIS

Order No: 21101500436

Site Info:

Lot: 024 Concession: 05 CON Concession Name:

Easting NAD83: Northing NAD83:

Zone:

UTM Reliability:

PDF URL (Map): https://d2khazk8e83rdv.cloudfront.net/moe_mapping/downloads/2Water/Wells_pdfs/690\6903578.pdf

Additional Detail(s) (Map)

1960/11/16 Well Completed Date:

 Year Completed:
 1960

 Depth (m):
 30.7848

 Latitude:
 43.9086261522126

 Longitude:
 -79.3218445614883

 Path:
 690\6903578.pdf

Bore Hole Information

Bore Hole ID: 10494306

DP2BR:
Spatial Status:
Code OB:
Code OB Desc:
Open Hole:
Cluster Kind:

Date Completed: 16-Nov-1960 00:00:00 **Remarks:**

Elevrc Desc:

Location Source Date:

Improvement Location Source: Improvement Location Method: Source Revision Comment:

Supplier Comment:

Overburden and Bedrock

Materials Interval

 Formation ID:
 932720399

 Layer:
 2

 Color:
 3

 General Color:
 BLUE

 Mat1:
 05

 Most Common Material:
 CLAY

Mat2: 12
Mat2 Desc: STONES

Mat3:

Mat3 Desc:

Formation Top Depth: 15.0 Formation End Depth: 100.0 Formation End Depth UOM: ft

Overburden and Bedrock

Materials Interval

Formation ID: 932720400

Layer: 3

Color:

General Color:

Mat1: 11

Most Common Material: GRAVEL

Mat2: Mat2 Desc: Mat3: Mat3 Desc:

Formation Top Depth: 100.0 Formation End Depth: 101.0 Formation End Depth UOM: ft

Overburden and Bedrock Materials Interval

Formation ID: 932720398

Elevation: Elevrc:

Zone: 17

East83: 634751.70 **North83**: 4863093.00

Org CS:

UTMRC:

UTMRC Desc: margin of error : 100 m - 300 m

Location Method: p5

 Layer:
 1

 Color:
 6

 General Color:
 BROWN

 Mat1:
 05

 Most Common Material:
 CLAY

Mat2: Mat2 Desc: Mat3:

Mat3 Desc:

Formation Top Depth: 0.0 Formation End Depth: 15.0 Formation End Depth UOM: ft

Method of Construction & Well

<u>Use</u>

Method Construction ID:966903578Method Construction Code:1Method Construction:Cable Tool

Other Method Construction:

Pipe Information

Alt Name:

 Pipe ID:
 11042876

 Casing No:
 1

 Comment:
 1

Construction Record - Casing

Casing ID: 930806552

Layer: 1
Material: 1

Open Hole or Material: STEEL

Depth From:

Depth To: 100.0
Casing Diameter: 5.0
Casing Diameter UOM: inch
Casing Depth UOM: ft

Results of Well Yield Testing

Pump Test ID: 996903578

Pump Set At:

Static Level:60.0Final Level After Pumping:70.0Recommended Pump Depth:70.0Pumping Rate:8.0

Flowing Rate:

Recommended Pump Rate: 8.0
Levels UOM: ft
Rate UOM: GPM
Water State After Test Code: 1

Water State After Test: CLEAR
Pumping Test Method: 1
Pumping Duration HR: 3
Pumping Duration MIN: 0
Flowing: No

Water Details

Water ID: 933987224

Number of Direction/ Elev/Diff Site DΒ Map Key Records Distance (m) (m) Layer: Kind Code: **FRESH** Kind: Water Found Depth: 100.0 Water Found Depth UOM: ft 7 1 of 1 NNW/0.0 221.9 / 1.00 10476 Kennedy Road SPL Markham ON L6C 1N9 5152-63FP49 Ref No: Discharger Report: Site No: Material Group: Chemical Incident Dt: 8/1/2004 Health/Env Conseq: Client Type: Year: Incident Cause: Sector Type: Incident Event: Agency Involved: 28 Contaminant Code: Nearest Watercourse: **FERTILIZER** Contaminant Name: Site Address: Contaminant Limit 1: Site District Office: York-Durham Contam Limit Freq 1: Site Postal Code: Contaminant UN No Site Region: Central Site Municipality: Markham **Environment Impact:** Not Anticipated Nature of Impact: Soil Contamination Site Lot: Receiving Medium: I and Site Conc: Receiving Env: Northina: MOE Response: Easting: Site Geo Ref Accu: Dt MOE Arvl on Scn: MOE Reported Dt: 8/1/2004 Site Map Datum: Spill to Land **Dt Document Closed:** SAC Action Class: Incident Reason: Source Type:

ANGUS GLEN GOLF COURSE<UNOFFICIAL>

Angus Glen Golf, fire run-off of fert./fungicide

8 1 of 1 NNW/0.0 220.9 / 0.00 lot 24 con 5 **WWIS** ON Well ID: 7340440 Data Entry Status: **Construction Date:** Data Src: Primary Water Use: Date Received: 8/30/2019 Sec. Water Use: Selected Flag: **TRUE** Final Well Status: Abandoned-Other Abandonment Rec: Yes 5459 Water Type: Contractor: Casing Material: Form Version: Audit No: Z304006 Owner: Street Name: Tag: Construction YORK AND TORONTO County: Method: Elevation (m): Municipality: MARKHAM TOWN (MARKHAM TWP) Elevation Reliability: Site Info: Depth to Bedrock: Lot: 024 Well Depth: 05 Concession: Overburden/Bedrock: CON Concession Name: Pump Rate: Easting NAD83: Static Water Level: Northing NAD83: Flowing (Y/N): Zone: UTM Reliability: Flow Rate: Clear/Cloudy:

https://d2khazk8e83rdv.cloudfront.net/moe_mapping/downloads/2Water/Wells_pdfs/734\7340440.pdf

Order No: 21101500436

PDF URL (Map):

Site Name: Site County/District: Site Geo Ref Meth: Incident Summary:

Contaminant Qty:

Elevation:

17

634750.00 4863135.00

margin of error: 30 m - 100 m

Order No: 21101500436

UTM83

Elevrc:

East83:

North83: Org CS:

UTMRC: UTMRC Desc:

Location Method:

Zone:

Additional Detail(s) (Map)

Well Completed Date: Year Completed:

Depth (m):

 Latitude:
 43.9090044540613

 Longitude:
 -79.3218551007304

 Path:
 734\7340440.pdf

Bore Hole Information

Bore Hole ID: 1007609282

DP2BR:
Spatial Status:
Code OB:
Code OB Desc:
Open Hole:
Cluster Kind:
Date Completed:
Remarks:
Elevrc Desc:

Location Source Date:

Improvement Location Source: Improvement Location Method: Source Revision Comment:

Supplier Comment:

Overburden and Bedrock

Materials Interval

Formation ID: 1008122564

Layer: Color:

General Color:

Mat1:

Most Common Material:

Mat2: Mat2 Desc: Mat3: Mat3 Desc:

Formation Top Depth:
Formation End Depth:
Formation End Depth UOM:
ft

Method of Construction & Well

Use

Method Construction ID: 1008122569

Method Construction Code: Method Construction: Other Method Construction:

Pipe Information

Pipe ID: 1008122563

Casing No:

Comment: Alt Name:

Construction Record - Casing

erisinfo.com | Environmental Risk Information Services

Casing ID:

1008122567

Layer: Material:

Open Hole or Material:

Depth From: Depth To: Casing Diameter:

Casing Diameter UOM: inch Casing Depth UOM:

Construction Record - Screen

1008122568 Screen ID:

Layer: Slot:

Screen Top Depth: Screen End Depth: Screen Material:

Screen Depth UOM: ft Screen Diameter UOM: inch Screen Diameter:

Water Details

Water ID: 1008122566

Layer: Kind Code: Kind:

Water Found Depth: Water Found Depth UOM: ft

Hole Diameter

1008122565 Hole ID: Diameter: 4.0 Depth From: 180.0 Depth To: 0.0 Hole Depth UOM: ft inch Hole Diameter UOM:

SSE/0.0 219.9 / -1.00 KENNEDY ROAD & MAJOR MACKENZIE 9 1 of 1 **WWIS** Markham ON

Well ID: 7111114 **Construction Date:**

Primary Water Use: Monitoring

Sec. Water Use: **Observation Wells** Final Well Status:

Water Type: Casing Material:

Audit No: Z80083

A066770 Tag: Construction

Method: Elevation (m): Elevation Reliability: Depth to Bedrock: Well Depth:

Overburden/Bedrock: Pump Rate: Static Water Level: Flowing (Y/N):

Data Entry Status:

Data Src:

Date Received: 9/8/2008 TRUE Selected Flag:

Abandonment Rec:

Contractor: 6809 Form Version:

Owner:

KENNEDY ROAD & MAJOR MACKENZIE Street Name:

MARKHAM TOWN (MARKHAM TWP)

YORK AND TORONTO County:

Municipality: Site Info:

Lot: Concession: Concession Name: Easting NAD83: Northing NAD83:

Zone:

erisinfo.com | Environmental Risk Information Services

UTM Reliability: Flow Rate:

Clear/Cloudy:

 $https://d2khazk8e83rdv.cloudfront.net/moe_mapping/downloads/2Water/Wells_pdfs/711\T11114.pdf$ PDF URL (Map):

Additional Detail(s) (Map)

2008/06/05 Well Completed Date: Year Completed: 2008 Depth (m): 7.62

43.9041171281719 Latitude: -79.3201245473158 Longitude: Path: 711\7111114.pdf

Bore Hole Information

1001786194 Bore Hole ID: Elevation: DP2BR: Elevrc:

Spatial Status: Zone: 17 Code OB: East83: 634900.00 4862595.00 Code OB Desc: North83: UTM83 Open Hole: Org CS: Cluster Kind: UTMRC:

05-Jun-2008 00:00:00 Date Completed: **UTMRC Desc:** margin of error: 10 - 30 m Location Method: wwr

Remarks: Elevrc Desc:

Location Source Date:

Improvement Location Source: Improvement Location Method: Source Revision Comment: Supplier Comment:

Overburden and Bedrock Materials Interval

Formation ID: 1001817513

Layer: Color: 6 **BROWN** General Color: Mat1: 02 **TOPSOIL** Most Common Material:

Mat2: Mat2 Desc: Mat3: Mat3 Desc:

Formation Top Depth: 0.0 2.0

Formation End Depth: Formation End Depth UOM:

Overburden and Bedrock

Materials Interval

Formation ID: 1001817515

Layer: 3 Color: 2 General Color: **GREY** 28 Mat1: Most Common Material: SAND

Mat2: Mat2 Desc:

Mat3:

Mat3 Desc: WATER-BEARING

Order No: 21101500436

Formation Top Depth: 17.0
Formation End Depth: 25.0
Formation End Depth UOM: ft

Overburden and Bedrock

Materials Interval

Formation ID: 1001817514

 Layer:
 2

 Color:
 6

 General Color:
 BROWN

 Mat1:
 28

 Most Common Material:
 SAND

 Mat2:
 06

 Mat2 Desc:
 SILT

Mat3: Mat3 Desc:

Formation Top Depth: 2.0
Formation End Depth: 17.0
Formation End Depth UOM: ft

Annular Space/Abandonment

Sealing Record

Plug ID: 1001817517

 Layer:
 1

 Plug From:
 0.0

 Plug To:
 18.0

 Plug Depth UOM:
 ft

Annular Space/Abandonment

Sealing Record

Plug ID: 1001817518

 Layer:
 2

 Plug From:
 18.0

 Plug To:
 25.0

 Plug Depth UOM:
 ft

Method of Construction & Well

<u>Use</u>

Method Construction ID:1001817523Method Construction Code:E

Method Construction: Auger

Other Method Construction:

Pipe Information

Pipe ID: 1001817512

Casing No:

Comment: Alt Name:

Construction Record - Casing

Casing ID: 1001817520

Layer: 1 Material: 5

Open Hole or Material:PLASTICDepth From:0.0

Depth To:20.0Casing Diameter:2.0Casing Diameter UOM:inchCasing Depth UOM:ft

Construction Record - Screen

Screen ID: 1001817521

Layer: Slot:

Screen Top Depth: Screen End Depth: Screen Material: Screen Depth UOM: Screen Diameter UOM:

Screen Diameter:

Water Details

Water ID: 1001817519

Layer: Kind Code: Kind:

Water Found Depth:

Water Found Depth UOM: ft

Hole Diameter

 Hole ID:
 1001817516

 Diameter:
 8.25

 Depth From:
 0.0

 Depth To:
 25.0

 Hole Depth UOM:
 ft

 Hole Diameter UOM:
 inch

Observation Wells

1 of 1 N/0.0 220.9 / 0.00 KENNEDY RD lot 24 con 6 WWIS

Well ID: 7193824

Construction Date: Primary Water Use: Sec. Water Use:

Final Well Status:

Water Type:

Casing Material:

Audit No: Z159486

Tag:
Construction
Method:
Elevation (m):

Elevation Reliability: Depth to Bedrock: Well Depth:

Overburden/Bedrock: Pump Rate:

Static Water Level: Flowing (Y/N): Flow Rate: Clear/Cloudy: Data Entry Status: Data Src:

Date Received:12/19/2012Selected Flag:TRUEAbandonment Rec:YesContractor:5459

Form Version: 7
Owner:

Street Name: KENNEDY RD

County: YORK AND TORONTO

Municipality: MARKHAM TOWN (MARKHAM TWP)

Site Info:

 Lot:
 024

 Concession:
 06

 Concession Name:
 CON

Concession Name: Easting NAD83: Northing NAD83: Zone:

UTM Reliability:

PDF URL (Map): https://d2khazk8e83rdv.cloudfront.net/moe_mapping/downloads/2Water/Wells_pdfs/719\7193824.pdf

Additional Detail(s) (Map)

Well Completed Date: 2012/12/04 Year Completed: 2012

Depth (m):

 Latitude:
 43.9094239693004

 Longitude:
 -79.3216066899164

 Path:
 719\7193824.pdf

Bore Hole Information

Bore Hole ID: 1004222518

DP2BR: Spatial Status: Code OB: Code OB Desc: Open Hole: Cluster Kind:

Date Completed: 04-Dec-2012 00:00:00

Remarks: Elevrc Desc:

Location Source Date:

Improvement Location Source: Improvement Location Method: Source Revision Comment: Supplier Comment:

Method of Construction & Well

<u>Use</u>

Method Construction ID: 1004682793

Method Construction Code: Method Construction: Other Method Construction:

Pipe Information

Pipe ID: 1004682785

Casing No:

Comment: Alt Name:

Construction Record - Casing

Casing ID: 1004682791

Layer: 1 Material: 5

Open Hole or Material: PLASTIC

Depth From:

Depth To:

Casing Diameter: 2.0
Casing Diameter UOM: inch
Casing Depth UOM: ft

Construction Record - Screen

Screen ID: 1004682792

Layer: Slot:

Screen Top Depth: Screen End Depth: Elevation: Elevrc:

Zone: 17 **East83:** 634769.00

 North83:
 4863182.00

 Org CS:
 UTM83

 UTMRC:
 4

UTMRC Desc: margin of error: 30 m - 100 m

Location Method: ww

DB Number of Direction/ Elev/Diff Site Map Key Records Distance (m) (m)

Screen Material: Screen Depth UOM: ft Screen Diameter UOM:

Screen Diameter:

inch

Water Details

1004682790 Water ID:

Layer: Kind Code: Kind:

Water Found Depth: ft Water Found Depth UOM:

Hole Diameter

1004682789 Hole ID:

Diameter: Depth From: Depth To:

Hole Depth UOM: ft Hole Diameter UOM: inch

11 1 of 1 NNE/0.0 220.1 / -0.73 lot 24 con 6 **WWIS** ON

Well ID: 7370389 Data Entry Status: Yes **Construction Date:** Data Src:

10/8/2020 Primary Water Use: Date Received: Selected Flag: Sec. Water Use: TRUE Final Well Status: Abandonment Rec:

Water Type: Contractor: 7230 Casing Material: Form Version:

C49851 Audit No: Owner: A287777 Street Name: Tag: Construction County: YORK AND TORONTO

Method: Elevation (m): Municipality: MARKHAM TOWN (MARKHAM TWP)

Elevation Reliability: Site Info: Depth to Bedrock: 024 Lot: Well Depth: Concession: 06

Overburden/Bedrock: CON Concession Name: Easting NAD83: Pump Rate:

Static Water Level: Northing NAD83: Flowing (Y/N): Zone:

Flow Rate: UTM Reliability: Clear/Cloudy:

Bore Hole Information

Bore Hole ID: 1008483923 Elevation: DP2BR: Elevrc:

Spatial Status: Zone: 17 Code OB: East83: 634835.00 Code OB Desc: North83: 4863184.00 Open Hole: Org CS: UTM83 **UTMRC:** Cluster Kind:

Date Completed: 07-Aug-2020 00:00:00 UTMRC Desc: margin of error: 30 m - 100 m

Order No: 21101500436

Remarks: Location Method:

Location Source Date:

Improvement Location Source:

Elevrc Desc:

Number of Direction/ Elev/Diff Site DΒ Map Key Records Distance (m) (m)

Improvement Location Method: Source Revision Comment:

Supplier Comment:

1 of 1 NNW/0.0 221.9 / 1.00 lot 24 con 5 12 **WWIS** ON

Well ID: 6908817 Data Entry Status:

Construction Date: Data Src:

11/20/1968 Primary Water Use: Date Received: Sec. Water Use: TRUE Selected Flag:

Final Well Status: Abandoned-Supply Abandonment Rec: Water Type: Contractor: 5420 Casing Material: Form Version: 1

Audit No: Owner: Tag: Street Name:

Construction YORK AND TORONTO County: Method:

Elevation (m): Municipality: MARKHAM TOWN (MARKHAM TWP) Elevation Reliability: Site Info:

Depth to Bedrock: 024 Lot: Well Depth: Concession: 05

Overburden/Bedrock: Concession Name: CON Pump Rate: Easting NAD83:

Static Water Level: Northing NAD83: Flowing (Y/N): Zone:

Flow Rate: UTM Reliability: Clear/Cloudy:

 $https://d2khazk8e83rdv.cloudfront.net/moe_mapping/downloads/2Water/Wells_pdfs/690\end{figure} absolute for the control of th$ PDF URL (Map):

Additional Detail(s) (Map)

Well Completed Date: 1968/09/24 Year Completed: 1968 Depth (m): 16.764

43.9094502094831 Latitude: Longitude: -79.322780337891 Path: 690\6908817.pdf

Bore Hole Information

Bore Hole ID: 10499501 Elevation: DP2BR: Elevrc:

Spatial Status: Zone: 17 Code OB: East83: 634674.70 Code OB Desc: North83: 4863183.00

Open Hole: Org CS: Cluster Kind: UTMRC:

24-Sep-1968 00:00:00 UTMRC Desc: margin of error: 30 m - 100 m Date Completed: Remarks: Location Method: p4

Order No: 21101500436

Elevrc Desc:

Location Source Date: Improvement Location Source: Improvement Location Method:

Source Revision Comment: Supplier Comment:

Overburden and Bedrock **Materials Interval**

932743984 Formation ID:

 Layer:
 2

 Color:
 6

 General Color:
 BROWN

 Mat1:
 05

Mat1: 05
Most Common Material: CLAY

Mat2: Mat2 Desc: Mat3: Mat3 Desc:

Formation Top Depth: 1.0
Formation End Depth: 15.0
Formation End Depth UOM: ft

Overburden and Bedrock

Materials Interval

Formation ID: 932743985

 Layer:
 3

 Color:
 3

 General Color:
 BLUE

 Mat1:
 05

 Most Common Material:
 CLAY

Mat2: Mat2 Desc: Mat3: Mat3 Desc:

Formation Top Depth: 15.0
Formation End Depth: 55.0
Formation End Depth UOM: ft

Overburden and Bedrock

Materials Interval

Formation ID: 932743983

Layer: 1

Color:

General Color:

Mat1: 02

Most Common Material: TOPSOIL

Mat2: Mat2 Desc: Mat3: Mat3 Desc:

Formation Top Depth: 0.0 Formation End Depth: 1.0 Formation End Depth UOM: ft

Method of Construction & Well

<u>Use</u>

Method Construction ID: 966908817

Method Construction Code:

Method Construction: Cable Tool

Other Method Construction:

Pipe Information

Pipe ID: 11048071

Casing No:

Comment: Alt Name:

SSW/0.0 217.5 / -3.33 13 1 of 1 lot 22 con 5 **WWIS** ON

Data Entry Status:

Order No: 21101500436

Well ID: 6903575

Construction Date: Data Src: Primary Water Use: Livestock Date Received: 2/11/1963 TRUE Sec. Water Use: Domestic Selected Flag: Final Well Status: Water Supply Abandonment Rec:

Water Type: Contractor: 5420 Casing Material: Form Version: 1 Audit No: Owner: Tag: Street Name:

Construction YORK AND TORONTO County:

Method: MARKHAM TOWN (MARKHAM TWP) Elevation (m): Municipality:

Elevation Reliability: Site Info: Depth to Bedrock: Lot: 022 Well Depth: 05 Concession:

Overburden/Bedrock: Concession Name: CON Pump Rate: Easting NAD83:

Static Water Level: Northing NAD83: Flowing (Y/N): Zone: UTM Reliability: Flow Rate: Clear/Cloudy:

PDF URL (Map): https://d2khazk8e83rdv.cloudfront.net/moe_mapping/downloads/2Water/Wells_pdfs/690\6903575.pdf

Additional Detail(s) (Map)

Well Completed Date: 1962/11/23 1962 Year Completed: Depth (m): 7.62

Latitude: 43.9034876377458 -79.3220138602958 Longitude: Path: 690\6903575.pdf

Bore Hole Information

Bore Hole ID: 10494303 Elevation:

DP2BR: Elevrc: Spatial Status: Zone: 17 Code OB: East83: 634749.70 Code OB Desc: North83: 4862522.00 Open Hole: Org CS:

Cluster Kind: UTMRC:

5 23-Nov-1962 00:00:00 margin of error: 100 m - 300 m Date Completed: **UTMRC Desc:**

Remarks: Location Method:

Elevrc Desc: Location Source Date: Improvement Location Source:

Overburden and Bedrock

Improvement Location Method: **Source Revision Comment:** Supplier Comment:

Materials Interval

932720383 Formation ID:

Layer:

Color: General Color:

02 Mat1:

Most Common Material: TOPSOIL

Mat2: Mat2 Desc: Mat3: Mat3 Desc:

Formation Top Depth: 0.0 Formation End Depth: 1.0 Formation End Depth UOM: ft

Overburden and Bedrock

Materials Interval

Formation ID: 932720385

Layer: 3

Color:

General Color:

Mat1: 11

Most Common Material: GRAVEL

Mat2: Mat2 Desc: Mat3: Mat3 Desc:

Formation Top Depth: 8.0
Formation End Depth: 25.0
Formation End Depth UOM: ft

Overburden and Bedrock

Materials Interval

Formation ID: 932720384

 Layer:
 2

 Color:
 5

 General Color:
 YELLOW

 Mat1:
 05

 Most Common Material:
 CLAY

Mat2: Mat2 Desc: Mat3: Mat3 Desc:

Formation Top Depth: 1.0 Formation End Depth: 8.0

Formation End Depth UOM: ft

Method of Construction & Well

<u>Use</u>

Method Construction ID:966903575Method Construction Code:6

Method Construction: Boring

Other Method Construction:

Pipe Information

 Pipe ID:
 11042873

 Casing No:
 1

Comment: Alt Name:

Construction Record - Casing

Casing ID: 930806549

Layer:

DB Map Key Number of Direction/ Elev/Diff Site Records Distance (m) (m) Material: Open Hole or Material: CONCRETE Depth From: 25.0 Depth To: Casing Diameter: 34.0 inch Casing Diameter UOM: Casing Depth UOM: ft Results of Well Yield Testing 996903575 Pump Test ID: Pump Set At: 10.0 Static Level: Final Level After Pumping: Recommended Pump Depth: 22.0 Pumping Rate: Flowing Rate: Recommended Pump Rate: 5.0 Levels UOM: ft Rate UOM: **GPM** Water State After Test Code: Water State After Test: **CLEAR** Pumping Test Method: Pumping Duration HR: **Pumping Duration MIN:** No Flowing: Water Details Water ID: 933987220 Layer: Kind Code: **FRESH** Kind: Water Found Depth: 9.0 Water Found Depth UOM: ft 14 1 of 16 S/0.0 217.0 / -3.89 GATES OF MARKHAM LIMITED/ANGUS GLEN **GEN GOLF** 10228 KENNEDY ROAD **MARKHAM ON L6C 1N9** ON1839100 Generator No: Status: SIC Code: 0122 Co Admin: HORSE FARMS SIC Description: Choice of Contact: Approval Years: 94,95,96,97,98,99,00,01,02,03,04,05,06,07,08 Phone No Admin: PO Box No: Contam. Facility: Country: MHSW Facility: Detail(s) Waste Class: 221 LIGHT FUELS Waste Class Desc: Waste Class: 213 Waste Class Desc: PETROLEUM DISTILLATES Waste Class: 252 Waste Class Desc: WASTE OILS & LUBRICANTS

217.0 / -3.89

Angus Glen Farm (1996) Ltd

10228 Kennedy Rd

DTNK

Order No: 21101500436

S/0.0

14

2 of 16

Number of Direction/ Elev/Diff Site DΒ Map Key

Records Distance (m) (m)

MARKHAM ON L6C 1N9

c/o Jayne Bull

10060 Kennedy Rd

Marshall Fuels & Haulage

Order No: 21101500436

Delisted Commercial Fuel Oil

Tanks

Licence No: 34777 Facility Type: Fuel Type: Registration No: 200204-1995

Posse File No: **Corrosion Protection:** Posse Reg No: NBR: Instance No: Contact Name:

Status Name: Contact Address: Tank Type: Contact Address2:

Tank Size: 500 gal Contact Suite: Fiberglass Tank Material: Contact City: Markham Tk Age(as of 9 yrs Contact Prov: ON

05/1992): Tank Address: 10228 Kennedy Rd Contact Postal: L6C 1N9

Instance Type: Province: Instance Creation Dt: Letter Sent: Instance Install Dt: Context: Item: Distributor:

Item Desc: Comments: Device Instld Loc:

Original Source: **CFOT** Record Date: Up to Apr 2013

217.0 / -3.89 3 of 16 S/0.0 GATES OF MARKHAM LIMITED/ANGUS GLEN 14 **GEN**

Status:

Co Admin:

Choice of Contact:

Phone No Admin:

GOLF 10228 KENNEDY ROAD

MARKHAM ON L6C 1N9

Generator No: ON1839100 713910, 112110 SIC Code:

SIC Description: Golf Courses and Country Clubs, Beef Cattle

Ranching and Farming including Feedlots

Approval Years: 2009

PO Box No: Contam. Facility: Country: MHSW Facility:

Detail(s)

Description:

Waste Class: 213

Waste Class Desc: PETROLEUM DISTILLATES

Waste Class: 221

LIGHT FUELS Waste Class Desc:

Waste Class: 252

Waste Class Desc: WASTE OILS & LUBRICANTS

ON1839100

4 of 16 S/0.0 217.0 / -3.89 GATES OF MARKHAM LIMITED/ANGUS GLEN 14 **GEN**

Status:

Co Admin:

GOLF 10228 KENNEDY ROAD

MARKHAM ON L6C 1N9

SIC Code: 713910, 112110 Golf Courses and Country Clubs, Beef Cattle SIC Description:

Choice of Contact: Ranching and Farming including Feedlots

Approval Years: Phone No Admin:

Generator No:

Number of Direction/ Elev/Diff Site DΒ Map Key

Distance (m) PO Box No: Contam. Facility: Country: MHSW Facility:

(m)

Detail(s)

Waste Class: 221

Records

Waste Class Desc: LIGHT FUELS

Waste Class: 252

Waste Class Desc: WASTE OILS & LUBRICANTS

Waste Class:

PETROLEUM DISTILLATES Waste Class Desc:

S/0.0 14 5 of 16 217.0 / -3.89 GATES OF MARKHAM LIMITED/ANGUS GLEN **GEN**

GOLF

Status:

Co Admin: Choice of Contact:

10228 KENNEDY ROAD MARKHAM ON L6C 1N9

ON1839100 Generator No: SIC Code: 713910, 112110

SIC Description: Golf Courses and Country Clubs, Beef Cattle

Approval Years:

PO Box No:

Ranching and Farming including Feedlots

Country:

Phone No Admin: Contam. Facility: MHSW Facility:

Detail(s)

Waste Class:

WASTE OILS & LUBRICANTS Waste Class Desc:

Waste Class: 213

Waste Class Desc: PETROLEUM DISTILLATES

Waste Class: 221

Waste Class Desc: LIGHT FUELS

6 of 16 14 S/0.0 217.0 / -3.89 GATES OF MARKHAM LIMITED/ANGUS GLEN **GEN**

GOLF

Status:

10228 KENNEDY ROAD MARKHAM ON L6C 1N9

Order No: 21101500436

ON1839100 Generator No: SIC Code: 713910

SIC Description: Golf Courses and Country Clubs

Approval Years: 2012

PO Box No:

Co Admin:

Choice of Contact: Phone No Admin: Contam. Facility:

Country:

MHSW Facility:

Detail(s)

Waste Class:

Waste Class Desc: PETROLEUM DISTILLATES

Waste Class:

WASTE OILS & LUBRICANTS Waste Class Desc:

Waste Class: 221

LIGHT FUELS Waste Class Desc:

7 of 16 S/0.0 217.0 / -3.89 14 GATES OF MARKHAM LIMITED/ANGUS GLEN **GOLF**

10228 KENNEDY ROAD

MARKHAM ON

Generator No: ON1839100 713910 SIC Code:

SIC Description: **GOLF COURSES AND COUNTRY CLUBS**

2013

Approval Years: PO Box No: Country:

Co Admin:

Status:

Choice of Contact: Phone No Admin: Contam. Facility: MHSW Facility:

Detail(s)

Waste Class: 252

Waste Class Desc: WASTE OILS & LUBRICANTS

Waste Class:

Waste Class Desc: PETROLEUM DISTILLATES

Waste Class: 221

LIGHT FUELS Waste Class Desc:

14 8 of 16 S/0.0 217.0 / -3.89 ANGUS GLEN FARM (1996) LTD

10228 KENNEDY RD MARKHAM L6C 1N9 ON CA

FS Fuel Oil Tank

Facility Type:

Fuel Type:

Distributor:

Letter Sent:

Comments:

Province:

Context:

Nbr:

Corrosion Protect:

Fuel Oil Tank Item Description: Licence No: Instance Type:

Registration No: Posse File No: Posse Reg No: Status Name:

Single Wall UST

Tank Type: Tank Size: 2273

Tank Material: Fiberglass (FRP)

50401832 Instance No: Inst Creation Date: 7/11/2007 Inst Install Date: 7/11/2007

FS FUEL OIL TANK Item:

Tank Age (as of 05/1992):

10228 KENNEDY RD MARKHAM L6C 1N9 ON CA Device Installed Location:

S/0.0

Description: **NULL**

Contact Name: Contact Address: Contact Address2: Contact Suite: Contact City: **Contact Prov:** Contact Postal:

GATES OF MARKHAM LIMITED/ANGUS GLEN

GOLF

217.0 / -3.89

10228 KENNEDY ROAD MARKHAM ON L6C 1N9

Generator No: ON1839100 SIC Code: 713910

9 of 16

GOLF COURSES AND COUNTRY CLUBS SIC Description:

Approval Years: 2016

PO Box No: Country: Canada Status: Co Admin: Randy Noel Choice of Contact: CO_OFFICIAL Phone No Admin: 905-887-0090 Ext.212

Contam. Facility: No MHSW Facility: Nο

erisinfo.com | Environmental Risk Information Services

56

14

Order No: 21101500436

GEN

CFOT

GEN

Number of Direction/ Elev/Diff Site DΒ Map Key

Records Distance (m)

(m)

Detail(s)

Waste Class: 221

Waste Class Desc: LIGHT FUELS

Waste Class: 213

PETROLEUM DISTILLATES Waste Class Desc:

Waste Class:

WASTE OILS & LUBRICANTS Waste Class Desc:

14 10 of 16 S/0.0 217.0 / -3.89 GATES OF MARKHAM LIMITED/ANGUS GLEN **GEN**

GOLF

10228 KENNEDY ROAD MARKHAM ON L6C 1N9

Generator No: ON1839100 713910

SIC Code: SIC Description: **GOLF COURSES AND COUNTRY CLUBS**

Approval Years: 2015

PO Box No:

Country: Canada Co Admin: Randy Noel Choice of Contact: CO OFFICIAL Phone No Admin: 905-887-0090 Ext.212

Contam. Facility: Nο MHSW Facility: No

Detail(s)

Waste Class: 252

Waste Class Desc: WASTE OILS & LUBRICANTS

Waste Class:

PETROLEUM DISTILLATES Waste Class Desc:

Waste Class:

LIGHT FUELS Waste Class Desc:

14 11 of 16 S/0.0 217.0 / -3.89 GATES OF MARKHAM LIMITED/ANGUS GLEN

GOLF 10228 KENNEDY ROAD MARKHAM ON L6C 1N9

Generator No: ON1839100 SIC Code: 713910

SIC Description: **GOLF COURSES AND COUNTRY CLUBS**

Approval Years: 2014

PO Box No:

Canada Country:

Status: Co Admin: Randy Noel Choice of Contact: CO ÓFFICIAL

905-887-0090 Ext.212

GEN

Order No: 21101500436

Contam. Facility: Nο MHSW Facility: No

Phone No Admin:

Detail(s)

252 Waste Class:

Waste Class Desc: WASTE OILS & LUBRICANTS

Waste Class: 221

Waste Class Desc: LIGHT FUELS

Waste Class:

Waste Class Desc: PETROLEUM DISTILLATES

14 12 of 16 S/0.0 217.0 / -3.89 GATES OF MARKHAM LIMITED/ANGUS GLEN **GEN GOLF**

Number of Direction/ Elev/Diff Site DΒ Map Key

Records Distance (m) (m)

> 10228 KENNEDY ROAD **MARKHAM ON L6C 1N9**

Generator No: ON1839100

SIC Code: SIC Description:

Approval Years:

As of Dec 2018

PO Box No:

Canada Country:

Status: Registered

Co Admin:

Choice of Contact: Phone No Admin: Contam. Facility: MHSW Facility:

Detail(s)

Waste Class: 213 I

Waste Class Desc: Petroleum distillates

Waste Class: 221 I Waste Class Desc: Light fuels

Waste Class: 252 L

Waste Class Desc: Waste crankcase oils and lubricants

13 of 16 S/0.0 217.0 / -3.89 14 GATES OF MARKHAM LIMITED/ANGUS GLEN GEN

GOLF

10228 KENNEDY ROAD MARKHAM ON L6C 1N9

Generator No: ON1839100 Status: Registered

SIC Code:

SIC Description:

Approval Years: As of Jul 2020

PO Box No:

Country: Canada Co Admin:

Choice of Contact: Phone No Admin: Contam. Facility:

MHSW Facility:

Detail(s)

221 I Waste Class: Waste Class Desc: Light fuels

Waste Class: 252 L

Waste Class Desc: Waste crankcase oils and lubricants

Waste Class:

Petroleum distillates Waste Class Desc:

14 of 16 S/0.0 217.0 / -3.89 ANGUS GLEN FARM (1996) LTD 14 **DTNK**

10228 KENNEDY RD MARKHAM L6C 1N9 ON CA

ON

Delisted Fuel Storage Tank

50401832 Instance No: Creation Date: 7/5/2009 3:12:17 AM

Status: Active

Instance Type:

Overfill Prot Type: Facility Location:

10228 KENNEDY RD MARKHAM L6C 1N9 ON

Order No: 21101500436

Piping SW Steel: Fuel Type: Cont Name: Piping SW Galvan: Capacity: 2273 Tanks SW Steel: Tank Material: Fiberglass (FRP) Piping Underground:

Corrosion Prot: NULL No Underground:

Max Hazard Rank: Tank Type: Single Wall UST **NULL** Install Year: 1993 Max Hazard Rank 1: NULL

Number of Direction/ Elev/Diff Site DΒ Map Key Records Distance (m) (m)

FS FUEL OIL TANK Facility Type:

Device Installed Loc: Fuel Type 2: Fuel Type 3: Item:

Fuel Oil Tank Item Description: Model: NULL **NULL** Description: Instance Creation Dt: 7/11/2007 Instance Install Dt: 7/11/2007 NULL Manufacturer: Serial No: NULL **ULC Standard:** NULL

Quantity: 1 Unit of Measure: EΑ

Parent Fac Type:

NULL TSSA Base Sched Cycle 1: TSSA Base Sched Cycle 2: **NULL FST** Original Source:

Record Date: 31-MAY-2021 Nxt Period Start Dt: Program Area 1: NULL Program Area 2: **NULL** Nxt Period Strt Dt 2: NULL Risk Based Periodic: NULL Vol of Directives: NULL Years in Service: 3.7 Created Date: 11-JUL-07 Federal Device: NULL Periodic Exempt: NULL NULL Statutory Interval: Rcomnd Insp Interval: NULL Recommended Toler: NULL

ANGUS GLEN GOLF CLUB Panam Venue Name:

NULL

External Identifier:

15 of 16 14

S/0.0

217.0 / -3.89

GATES OF MARKHAM LIMITED/ANGUS GLEN

GEN

GEN

Order No: 21101500436

GOLF

10228 KENNEDY ROAD **MARKHAM ON L6C 1N9**

Generator No: ON1839100

SIC Code:

SIC Description:

As of Nov 2021 Approval Years:

PO Box No:

Country: Canada Status: Registered

Co Admin:

Choice of Contact: Phone No Admin: Contam. Facility: MHSW Facility:

Detail(s)

Waste Class: 221 I Waste Class Desc: Light fuels

Waste Class: 252 L

Waste Class Desc: Waste crankcase oils and lubricants

Waste Class: 213 T

Waste Class Desc: Petroleum distillates

S/0.0 217.0 / -3.89 14 16 of 16

GATES OF MARKHAM LIMITED/ANGUS GLEN

GOLF

10228 KENNEDY ROAD **MARKHAM ON L6C 1N9**

ON1839100 Generator No:

SIC Code:

SIC Description:

Approval Years: As of Feb 2022

PO Box No:

Canada Country:

Status: Registered

Co Admin: Choice of Contact:

Phone No Admin: Contam. Facility: MHSW Facility:

Detail(s)

Waste Class: 221 I Waste Class Desc: Light fuels

Waste Class: 213 T

Number of Direction/ Elev/Diff Site DΒ Map Key Records Distance (m)

Petroleum distillates Waste Class Desc:

Waste Class: 252 I

Waste Class Desc: Waste crankcase oils and lubricants

15 1 of 1 N/0.0 220.2 / -0.67 lot 24 con 6 **WWIS**

Well ID: 6903829

Data Entry Status: Construction Date: Data Src:

2/11/1963 Primary Water Use: Date Received: Livestock Sec. Water Use: **Domestic** Selected Flag: TRUE

Final Well Status: Water Supply Abandonment Rec: Water Type: Contractor: 5420 Form Version: Casing Material: Audit No: Owner:

Street Name: Tag:

Construction County: YORK AND TORONTO Method:

MARKHAM TOWN (MARKHAM TWP) Elevation (m): Municipality: Elevation Reliability: Site Info:

Depth to Bedrock: Lot: 024 Well Depth: Concession: 06

Overburden/Bedrock: CON Concession Name: Pump Rate: Easting NAD83:

Static Water Level: Northing NAD83: Flowing (Y/N): Zone:

Flow Rate: UTM Reliability: Clear/Cloudy:

https://d2khazk8e83rdv.cloudfront.net/moe_mapping/downloads/2Water/Wells_pdfs/690\6903829.pdf PDF URL (Map):

Additional Detail(s) (Map)

1962/10/02 Well Completed Date: Year Completed: 1962 57.6072 Depth (m):

Latitude: 43.9110087173755 -79.3216156950653 Longitude: Path: 690\6903829.pdf

Bore Hole Information

10494556 Bore Hole ID: Elevation: DP2BR: Elevrc:

Spatial Status: Zone: Code OB: East83: 634764.70 Code OB Desc: North83: 4863358.00

Open Hole: Org CS: Cluster Kind: **UTMRC**:

Date Completed: 02-Oct-1962 00:00:00 **UTMRC Desc:** margin of error: 100 m - 300 m

Order No: 21101500436

Remarks: Location Method: Elevrc Desc:

Location Source Date:

Improvement Location Source: Improvement Location Method: Source Revision Comment:

Supplier Comment:

Overburden and Bedrock

Materials Interval

Formation ID: 932721527

Layer:

Color: General Color:

Mat1:

PREVIOUSLY DUG Most Common Material:

Mat2: Mat2 Desc: Mat3: Mat3 Desc:

Formation Top Depth: 0.0 Formation End Depth: 24.0 Formation End Depth UOM: ft

Overburden and Bedrock

Materials Interval

932721530 Formation ID:

Layer: 4

Color:

General Color:

Mat1: 12 **STONES** Most Common Material: 05 Mat2:

Mat2 Desc: CLAY 12 Mat3: Mat3 Desc: **STONES** Formation Top Depth: 112.0

Formation End Depth: 179.0 Formation End Depth UOM:

Overburden and Bedrock

Materials Interval

Formation ID: 932721529

Layer:

Color:

General Color:

05 Mat1: Most Common Material: CLAY Mat2: 12 Mat2 Desc: **STONES**

Mat3: Mat3 Desc:

Formation Top Depth: 53.0 112.0 Formation End Depth:

Formation End Depth UOM:

Overburden and Bedrock

Materials Interval

932721531 Formation ID:

Layer:

Color:

General Color:

Mat1: 09

Most Common Material: MEDIUM SAND

Mat2:

GRAVEL Mat2 Desc:

Mat3: Mat3 Desc:

Formation Top Depth: 179.0

183.0 Formation End Depth:

Formation End Depth UOM:

Overburden and Bedrock

Materials Interval

Formation ID: 932721532

Layer:

Color: General Color:

Mat1: 05 CLAY Most Common Material: 09 Mat2:

MEDIUM SAND Mat2 Desc:

Mat3:

Mat3 Desc:

Formation Top Depth: 183.0 Formation End Depth: 188.0 Formation End Depth UOM: ft

Overburden and Bedrock

Materials Interval

Formation ID: 932721528

Layer:

Color:

General Color:

Mat1: 05 Most Common Material: CLAY 09 Mat2:

Mat2 Desc: **MEDIUM SAND**

Mat3: Mat3 Desc:

24.0 Formation Top Depth: Formation End Depth: 53.0 Formation End Depth UOM:

Overburden and Bedrock

Materials Interval

Formation ID: 932721533

Layer:

Color:

General Color:

Mat1:

Most Common Material: **GRAVEL**

Mat2: Mat2 Desc: Mat3: Mat3 Desc:

188.0 Formation Top Depth: Formation End Depth: 189.0

Formation End Depth UOM: ft

Method of Construction & Well

<u>Use</u>

966903829 **Method Construction ID:**

Method Construction Code:

Method Construction: Cable Tool

Other Method Construction:

Pipe Information

Order No: 21101500436

Pipe ID: 11043126

Casing No:

Comment: Alt Name:

Construction Record - Casing

Casing ID: 930806808

Layer: 1
Material: 1
Open Hole or Material: STEEL

Depth From:

Depth To: 189.0
Casing Diameter: 4.0
Casing Diameter UOM: inch
Casing Depth UOM: ft

Results of Well Yield Testing

Pump Test ID: 996903829

Pump Set At:

Static Level:34.0Final Level After Pumping:50.0Recommended Pump Depth:50.0Pumping Rate:8.0Flowing Rate:

Recommended Pump Rate: 5.0 Levels UOM: ft Rate UOM: **GPM** Water State After Test Code: Water State After Test: **CLEAR** Pumping Test Method: **Pumping Duration HR:** 6 **Pumping Duration MIN:** 0 Flowing: No

Water Details

16

Water ID: 933987474 **Layer:** 1

 Kind Code:
 1

 Kind:
 FRESH

 Water Found Depth:
 189.0

 Water Found Depth UOM:
 ft

Order No: 20111219035

1 of 1

Status: C

 Report Type:
 Custom Report

 Report Date:
 12/28/2011 1:54:32 PM

 Date Received:
 12/19/2011 1:54:33 PM

Previous Site Name:

Lot/Building Size: 42 acres

Additional Info Ordered: Fire Insur. Maps and/or Site Plans;

N/0.0

219.9 / -1.00

10539 Kennedy Road Markham ON L6C 1N8

Nearest Intersection: Municipality:

 Client Prov/State:
 ON

 Search Radius (km):
 0.25

 X:
 -79.315663

 Y:
 43.91699

17 1 of 1 S/0.0 211.2 / -9.68 lot 21 con 5

Order No: 21101500436

EHS

WWIS

Well ID: 6923625

Construction Date:

Primary Water Use: Irrigation Date Received: Selected Flag: Sec. Water Use:

Final Well Status: Water Supply Water Type:

Casing Material:

156508 Audit No:

Tag:

Construction Method: Elevation (m):

Elevation Reliability: Depth to Bedrock: Well Depth:

Overburden/Bedrock:

Pump Rate: Static Water Level: Flowing (Y/N): Flow Rate: Clear/Cloudy:

Data Entry Status:

Data Src:

7/29/1996 TRUE

Abandonment Rec:

3108 Contractor: Form Version: 1

Owner: Street Name:

County: YORK AND TORONTO

Municipality:

MARKHAM TOWN (MARKHAM TWP)

Order No: 21101500436

Site Info:

Lot: Concession: 05 Concession Name: CON

Easting NAD83: Northing NAD83: Zone: UTM Reliability:

PDF URL (Map): https://d2khazk8e83rdv.cloudfront.net/moe_mapping/downloads/2Water/Wells_pdfs/692\6923625.pdf

Additional Detail(s) (Map)

Well Completed Date: 1996/06/20 Year Completed: 1996 Depth (m): 40.2336

Latitude: 43.9010086914756 Longitude: -79.3205855343863 692\6923625.pdf Path:

Bore Hole Information

Bore Hole ID: 10513927

DP2BR: Spatial Status: Code OB: Code OB Desc: Open Hole: Cluster Kind:

Date Completed: 20-Jun-1996 00:00:00

Remarks: Elevrc Desc:

Location Source Date:

Improvement Location Source: Improvement Location Method: Source Revision Comment: Supplier Comment:

Overburden and Bedrock

Materials Interval

Formation ID: 932820385 Layer:

Color: General Color: **BLUE** Mat1: 05 Most Common Material: **CLAY** Mat2: GRAVEL Mat2 Desc:

Elevation: Elevrc:

Zone:

634870.00 East83: North83: 4862249.00 Org CS: N83

UTMRC: UTMRC Desc: margin of error: 30 m - 100 m

Location Method:

3

Mat3: Mat3 Desc:

Formation Top Depth: 32.0 Formation End Depth: 110.0 Formation End Depth UOM: ft

Overburden and Bedrock

Materials Interval

Formation ID: 932820386

 Layer:
 3

 Color:
 3

 General Color:
 BLUE

 Mat1:
 28

 Most Common Material:
 SAND

Mat2: Mat2 Desc: Mat3: Mat3 Desc:

Formation Top Depth: 110.0 Formation End Depth: 132.0 Formation End Depth UOM: ft

Overburden and Bedrock

Materials Interval

Formation ID: 932820384

 Layer:
 1

 Color:
 6

 General Color:
 BROWN

Mat1: 05 CLAY Most Common Material: Mat2: 28 Mat2 Desc: SAND Mat3: 11 **GRAVEL** Mat3 Desc: Formation Top Depth: 0.0 Formation End Depth: 32.0 Formation End Depth UOM: ft

Annular Space/Abandonment

Sealing Record

 Plug ID:
 933216790

 Layer:
 2

 Plug From:
 18.0

 Plug To:
 111.0

 Plug Depth UOM:
 ft

Annular Space/Abandonment

Sealing Record

 Plug ID:
 933216789

 Layer:
 1

 Plug From:
 0.0

 Plug To:
 18.0

 Plug Depth UOM:
 ft

Method of Construction & Well

<u>Use</u>

Method Construction ID: 966923625

Method Construction Code:

Method Construction: Rotary (Convent.)

Other Method Construction:

Pipe Information

Pipe ID: 11062497

Casing No: Comment: Alt Name:

Construction Record - Casing

Casing ID: 930828262

Layer: 2
Material: 1
Open Hole or Material: STEEL

Depth From:
Depth To: 116.0
Casing Diameter: 5.0
Casing Diameter UOM: inch
Casing Depth UOM: ft

Construction Record - Casing

Casing ID: 930828261

Layer: 1
Material: 1
Open Hole or Material: STEEL

Depth From:

Depth To: 111.0
Casing Diameter: 6.0
Casing Diameter UOM: inch
Casing Depth UOM: ft

Construction Record - Screen

Screen ID: 933399317

 Layer:
 1

 Slot:
 010

 Screen Top Depth:
 116.0

 Screen End Depth:
 131.0

Screen Material:
Screen Depth UOM:
Screen Diameter UOM:
inch
screen Diameter:
6.0

Results of Well Yield Testing

Pump Test ID: 996923625

Pump Set At:

Static Level: 31.0
Final Level After Pumping: 72.0
Recommended Pump Depth:

Pumping Rate: 90.0 Flowing Rate:

Recommended Pump Rate:

Levels UOM: ft
Rate UOM: GPM
Water State After Test Code: 1
Water State After Test: CLEAR

Order No: 21101500436

	Number of Records	Direction/ Distance (m)	Elev/Diff (m)	Site	DB
Pumping Dura	ation HR:	1			
Pumping Duration MIN:		30			
Flowing:		No			

Pump Test Detail ID: 934637432 Draw Down Test Type: Test Duration: 30

Test Level: 70.0 Test Level UOM: ft

Draw Down & Recovery

Pump Test Detail ID: 934362906 Test Type: Draw Down Test Duration: 15 69.0 Test Level: Test Level UOM: ft

Draw Down & Recovery

Pump Test Detail ID: 934877686 Test Type: Draw Down

Test Duration: 45 71.0 Test Level: Test Level UOM: ft

Draw Down & Recovery

935150568 Pump Test Detail ID: Test Type: Draw Down

Test Duration: 60 Test Level: 72.0 Test Level UOM: ft

Water Details

Water ID: 934006130 Layer: Kind Code: **FRESH** Kind:

Water Found Depth: 110.0 Water Found Depth UOM: ft

<u>18</u> 1 o	f 1	SSE/0.0	211.9 / -8.96	lot 21 con 6 ON		wwis
Well ID:	6903819			Data Entry Status:		
Construction Date	e <i>:</i>			Data Src:	1	
Primary Water Us	e: Livestock			Date Received:	9/6/1962	
Sec. Water Use:	Domestic	Domestic		Selected Flag:	TRUE	
Final Well Status:	Water Supp	Water Supply		Abandonment Rec:		
Water Type:		, ,		Contractor:	5420	
Casing Material:				Form Version:	1	

Audit No: Owner: Tag: Street Name:

YORK AND TORONTO Construction County: Method:

MARKHAM TOWN (MARKHAM TWP) Municipality: Elevation (m): Elevation Reliability: Site Info:

Order No: 21101500436

Depth to Bedrock:

Well Depth:
Overburden/Bedrock:

Pump Rate: Static Water Level:

Flowing (Y/N):

Flow Rate: Clear/Cloudy:
 Lot:
 021

 Concession:
 06

 Concession Name
 600

Concession: 06
Concession Name: CON
Easting NAD83:
Northing NAD83:

Zone:

Elevation:

635115.70

4862128.00

margin of error: 100 m - 300 m

Order No: 21101500436

Elevrc:

East83:

North83:

Org CS:

UTMRC:

UTMRC Desc:

Location Method:

Zone:

UTM Reliability:

PDF URL (Map): https://d2khazk8e83rdv.cloudfront.net/moe_mapping/downloads/2Water/Wells_pdfs/690\6903819.pdf

Additional Detail(s) (Map)

 Well Completed Date:
 1962/06/16

 Year Completed:
 1962

 Depth (m):
 7.9248

 Latitude:
 43.8998747210079

 Longitude:
 -79.3175580307156

 Path:
 690\6903819.pdf

Bore Hole Information

Bore Hole ID: 10494546

DP2BR: Spatial Status:

P2BR:

Code OB Desc:
Open Hole:

Cluster Kind:

Date Completed: 16-Jun-1962 00:00:00

Remarks:

Elevrc Desc: Location Source Date:

Improvement Location Source: Improvement Location Method: Source Revision Comment:

Supplier Comment:

Overburden and Bedrock

Materials Interval

Formation ID: 932721479

Layer: 1

Color:

General Color:

Mat1: 02

Most Common Material: TOPSOIL

Mat2: Mat2 Desc: Mat3: Mat3 Desc:

Formation Top Depth: 0.0 Formation End Depth: 1.0 Formation End Depth UOM: ft

Overburden and Bedrock

Materials Interval

Formation ID: 932721482

Layer: 4

Color: General Color:

Mat1: 10

Most Common Material: COARSE SAND

Mat2: Mat2 Desc: Mat3: Mat3 Desc:

Formation Top Depth: 12.0
Formation End Depth: 26.0
Formation End Depth UOM: ft

Overburden and Bedrock

Materials Interval

Formation ID: 932721480

 Layer:
 2

 Color:
 5

 General Color:
 YELLOW

 Mat1:
 05

 Most Common Material:
 CLAY

Mat2:09Mat2 Desc:MEDIUM SAND

Mat3: Mat3 Desc:

Formation Top Depth: 1.0
Formation End Depth: 5.0
Formation End Depth UOM: ft

Overburden and Bedrock

Materials Interval

Formation ID: 932721481

Layer: 3 Color:

General Color:

Mat1: 11

Most Common Material: GRAVEL

Mat2: Mat2 Desc: Mat3: Mat3 Desc:

Formation Top Depth: 5.0
Formation End Depth: 12.0
Formation End Depth UOM: ft

Method of Construction & Well

<u>Use</u>

Method Construction ID: 966903819

Method Construction Code: 6
Method Construction: Boring

Other Method Construction:

Pipe Information

Pipe ID: 11043116

Casing No: 1
Comment:

Construction Record - Casing

Casing ID: 930806798

Alt Name:

DΒ Map Key Number of Direction/ Elev/Diff Site Records Distance (m) (m) Layer: Material: CONCRETE Open Hole or Material: Depth From: Depth To: 26.0 34.0 Casing Diameter: Casing Diameter UOM: inch Casing Depth UOM: ft Results of Well Yield Testing 996903819 Pump Test ID: Pump Set At: Static Level: 10.0 Final Level After Pumping: Recommended Pump Depth: 25.0 Pumping Rate: Flowing Rate: Recommended Pump Rate: 10.0 Levels UOM: Rate UOM: **GPM** Water State After Test Code: **CLEAR** Water State After Test: Pumping Test Method: **Pumping Duration HR: Pumping Duration MIN:** Flowing: No Water Details Water ID: 933987464 Layer: 1 Kind Code: Kind: **FRESH** Water Found Depth: 10.0 Water Found Depth UOM: ft 10715 KENNEDY RD lot 25 con 6 1 of 1 N/0.0 221.8 / 0.98 19 **WWIS** Markham ON Well ID: 7181506 Data Entry Status: **Construction Date:** Data Src: Primary Water Use: Date Received: 5/24/2012 **Domestic** TRUE Sec. Water Use: Selected Flag: Abandonment Rec: Final Well Status: 0 Water Type: Contractor: 1413 Casing Material: Form Version: 7 Audit No: Z147583 Owner: 10715 KENNEDY RD Tag: A124868 Street Name: YORK AND TORONTO Construction County: Method: MARKHAM TOWN (MARKHAM TWP) Elevation (m): Municipality: Elevation Reliability: Site Info: 025 Depth to Bedrock: Lot: Well Depth: Concession: 06 Overburden/Bedrock: Concession Name: CON Easting NAD83: Pump Rate:

Northing NAD83:

UTM Reliability:

Order No: 21101500436

Zone:

Flowing (Y/N):

Clear/Cloudy:

Flow Rate:

Static Water Level:

DB Map Key Number of Direction/ Elev/Diff Site Distance (m) (m)

Records

Well Completed Date: 2012/04/27 Year Completed: 2012 Depth (m): 39.0144

Latitude: 43.9140672269972 -79.3226593524047 Longitude:

Path:

Bore Hole Information

Additional Detail(s) (Map)

Bore Hole ID: 1003799050 DP2BR:

Spatial Status: Code OB: Code OB Desc: Open Hole: Cluster Kind:

Date Completed: 27-Apr-2012 00:00:00

Remarks: Elevrc Desc:

Location Source Date:

Improvement Location Source: Improvement Location Method: Source Revision Comment:

Supplier Comment:

Overburden and Bedrock

Materials Interval

1004320156 Formation ID:

Layer: 3 Color: 2 General Color: **GREY** Mat1: 05 Most Common Material: CLAY Mat2: 12 **STONES** Mat2 Desc: Mat3: 85 Mat3 Desc: SOFT Formation Top Depth: 34.0 Formation End Depth: 62.0 Formation End Depth UOM: ft

Overburden and Bedrock

Materials Interval

Formation ID: 1004320157

Layer: 4 2 Color: General Color: **GREY** Mat1: 05 Most Common Material: CLAY 12 Mat2: Mat2 Desc: **STONES** Mat3: 73 Mat3 Desc: HARD Formation Top Depth: 62.0 Formation End Depth: 110.0 Formation End Depth UOM:

Elevation:

Elevrc: Zone:

634674.00 East83: 4863696.00 North83: UTM83 Org CS: UTMRC:

UTMRC Desc: margin of error: 30 m - 100 m

17

Location Method: wwr

Overburden and Bedrock

Materials Interval

1004320158 Formation ID:

Layer: 5 2 Color: General Color: **GREY** Mat1: 05 Most Common Material: CLAY

Mat2: Mat2 Desc:

Mat3: 66 Mat3 Desc: **DENSE** Formation Top Depth: 110.0 Formation End Depth: 119.0 Formation End Depth UOM: ft

Overburden and Bedrock

Materials Interval

1004320155 Formation ID:

Layer: 2 Color: General Color: **BROWN** Mat1: 28 SAND Most Common Material: Mat2: 06 Mat2 Desc: SILT Mat3: 79 Mat3 Desc: **PACKED** Formation Top Depth: 17.0 Formation End Depth: 34.0 Formation End Depth UOM: ft

Overburden and Bedrock

Materials Interval

Formation ID: 1004320154

Layer: 1

Color: 6 **BROWN** General Color: Mat1: 05 Most Common Material: CLAY

Mat2:

Mat2 Desc:

73 Mat3: Mat3 Desc: HARD Formation Top Depth: 0.0 17.0 Formation End Depth: Formation End Depth UOM: ft

Overburden and Bedrock

Materials Interval

1004320159 Formation ID:

Layer: 6 Color: General Color: **GREY** 28 Mat1: SAND Most Common Material: Mat2: Mat2 Desc: **GRAVEL** Mat3:

Mat3 Desc: COARSE-GRAINED

Formation Top Depth: 119.0 Formation End Depth: 128.0 Formation End Depth UOM: ft

Annular Space/Abandonment

Sealing Record

Plug ID: 1004320167

 Layer:
 1

 Plug From:
 0.0

 Plug To:
 20.0

 Plug Depth UOM:
 ft

Method of Construction & Well

<u>Use</u>

Method Construction ID: 1004320166

Method Construction Code: 2

Method Construction: Rotary (Convent.)

Other Method Construction:

Pipe Information

 Pipe ID:
 1004320152

 Casing No:
 0

Casing No: Comment:

Alt Name:

Construction Record - Casing

Casing ID: 1004320163

 Layer:
 1

 Material:
 1

 Open Hole or Material:
 STEEL

 Depth From:
 0.0

 Depth To:
 125.0

 Casing Diameter:
 6.25

 Casing Diameter UOM:
 inch

 Casing Depth UOM:
 ft

Construction Record - Screen

Screen ID: 1004320164

 Layer:
 1

 Slot:
 18

 Screen Top Depth:
 125.0

 Screen End Depth:
 128.0

 Screen Material:
 1

 Screen Depth UOM:
 ft

 Screen Diameter UOM:
 inch

 Screen Diameter:
 5.5

Results of Well Yield Testing

Pump Test ID: 1004320153

 Pump Set At:
 60.0

 Static Level:
 22.0

 Final Level After Pumping:
 110.0

 Recommended Pump Depth:
 60.0

 Pumping Rate:
 50.0

DB Number of Direction/ Elev/Diff Site Map Key Records Distance (m) (m) Flowing Rate: Recommended Pump Rate: 10.0 Levels UOM: ft Rate UOM: **GPM** Water State After Test Code: **CLEAR** Water State After Test: Pumping Test Method: 0 **Pumping Duration HR:** 1 **Pumping Duration MIN:** Flowing: Water Details Water ID: 1004320162 Layer: Kind Code: 1 **FRESH** Kind: Water Found Depth: 128.0 Water Found Depth UOM: ft **Hole Diameter** Hole ID: 1004320161 Diameter: 8.0 Depth From: 20.0 110.0 Depth To: Hole Depth UOM: ft Hole Diameter UOM: inch Hole Diameter 1004320160 Hole ID: Diameter: 10.0 Depth From: 0.0 Depth To: 20.0 Hole Depth UOM: ft Hole Diameter UOM: inch 1 of 2 S/0.0 203.7/ -17.19 Angus Glen Development (2003) Ltd. 20 **ECA** 10080 Kennedy Rd Markham ON L6C 1N9 Approval No: 0018-8V8S66 **MOE District:** Approval Date: 2012-06-19 City: Longitude: Status: Approved Record Type: **ECA** Latitude: **IDS** Geometry X: Link Source: SWP Area Name: Geometry Y: ECA-MUNICIPAL AND PRIVATE SEWAGE WORKS Approval Type: Project Type: MUNICIPAL AND PRIVATE SEWAGE WORKS **Business Name:** Angus Glen Development (2003) Ltd. 10080 Kennedy Rd Address: Full Address: Full PDF Link: https://www.accessenvironment.ene.gov.on.ca/instruments/9043-8U5NR4-14.pdf PDF Site Location:

Order No: 20320200309 Nearest Intersection:

203.7/ -17.19

10080 Kennedy Road

Markham ON

EHS

Order No: 21101500436

S/0.0

20

2 of 2

Status: C

Report Type: Standard Express Report

Report Date: 03-DEC-20 Date Received: 02-DEC-20

Previous Site Name: Lot/Building Size: Additional Info Ordered: Municipality:

Client Prov/State: MD Search Radius (km): .25

X: -79.3214218 **Y**: 43.8992225

21 1 of 1 N/0.0 220.2 / -0.61 10725 KENNEDY RD lot 25 con 6 WWIS

Well ID: 6929074

Construction Date:

Primary Water Use: Domestic

Sec. Water Use:

Final Well Status: Water Supply

Water Type: Casing Material:

Audit No: Z27529 **Tag:** A022617

Construction Method: Elevation (m): Elevation Reliability:

Elevation Reliability: Depth to Bedrock: Well Depth:

Overburden/Bedrock: Pump Rate: Static Water Level: Flowing (Y/N): Flow Rate: Clear/Cloudy: Data Entry Status:

Data Src:

Date Received:7/5/2005Selected Flag:TRUE

Abandonment Rec:

Contractor: 1413 Form Version: 3 Owner:

Street Name: 10725 KENNEDY RD
County: YORK AND TORONTO

Municipality: MARKHAM TOWN (MARKHAM TWP)

Site Info:

 Lot:
 025

 Concession:
 06

Concession Name: Easting NAD83: Northing NAD83: Zone: UTM Reliability:

PDF URL (Map): https://d2khazk8e83rdv.cloudfront.net/moe_mapping/downloads/2Water/Wells_pdfs/692\6929074.pdf

Additional Detail(s) (Map)

 Well Completed Date:
 2005/05/02

 Year Completed:
 2005

 Depth (m):
 13.71

 Latitude:
 43.9144125512441

 Longitude:
 -79.3222635528205

 Path:
 692\6929074.pdf

Bore Hole Information

Bore Hole ID: 11328043 **DP2BR:**

Spatial Status: Code OB: Code OB Desc: Open Hole: Cluster Kind:

Date Completed: 02-May-2005 00:00:00

Remarks: Elevrc Desc:

Location Source Date:

Improvement Location Source: Improvement Location Method: Source Revision Comment: Supplier Comment: Elevation: Elevrc: Zone:

Zone: 17
East83: 634705.00
North83: 4863735.00
Org CS: UTM83
UTMRC: 4

UTMRC Desc: margin of error : 30 m - 100 m

Order No: 21101500436

Location Method: www

Overburden and Bedrock

Materials Interval

Formation ID: 933038062

 Layer:
 3

 Color:
 6

 General Color:
 BROWN

 Mat1:
 28

 Most Common Material:
 SAND

Mat2: Mat2 Desc: Mat3: Mat3 Desc:

Formation Top Depth: 10.65999984741211 **Formation End Depth:** 13.71000038146973

Formation End Depth UOM: m

Overburden and Bedrock Materials Interval

Formation ID: 933038061

Layer: 2 **Color:** 6

 General Color:
 BROWN

 Mat1:
 28

 Most Common Material:
 SAND

 Mat2:
 05

 Mat2 Desc:
 CLAY

 Mat3:
 74

 Mat3 Desc:
 LAYERED

 Formation Top Depth:
 3.0399999618530273

Formation End Depth: 10.65999984741211

Formation End Depth UOM: m

Overburden and Bedrock

Materials Interval

Formation ID: 933038060

 Layer:
 1

 Color:
 6

 General Color:
 BROWN

 Mat1:
 05

 Most Common Material:
 CLAY

Mat2: Mat2 Desc:

 Mat3:
 85

 Mat3 Desc:
 SOFT

 Formation Top Depth:
 0.0

Formation End Depth: 3.0399999618530273

Formation End Depth UOM: m

Annular Space/Abandonment

Sealing Record

 Plug ID:
 933271913

 Layer:
 1

Plug From: 0.0

Plug To: 6.090000152587891

Plug Depth UOM: m

Method of Construction & Well

<u>Use</u>

Method Construction ID: 966929074

Method Construction Code: Method Construction:

Rotary (Air)

Other Method Construction:

Pipe Information

Pipe ID: 11342898 Casing No:

Comment: Alt Name:

Construction Record - Casing

Casing ID: 930873031

Layer: 1 Material: Open Hole or Material: STEEL Depth From:

Depth To: 12.800000190734863 15.869999885559082 Casing Diameter:

Casing Diameter UOM: cm Casing Depth UOM: m

Construction Record - Screen

Screen ID: 933413376

Layer: 1 14 Slot:

Screen Top Depth: 12.800000190734863 13.710000038146973 Screen End Depth:

Screen Material: Screen Depth UOM: m Screen Diameter UOM: cm

Screen Diameter: 13.970000267028809

Results of Well Yield Testing

Pump Test ID: 11353317 Pump Set At: 10.0 Static Level: 3.0 Final Level After Pumping: 10.0 Recommended Pump Depth: 10.0 Pumping Rate: 75.0 Flowing Rate: Recommended Pump Rate: 28.0 Levels UOM: m LPM Rate UOM: Water State After Test Code:

Water State After Test: **CLEAR** Pumping Test Method: **Pumping Duration HR:** 1

Pumping Duration MIN:

Flowing:

Water Details

934061699 Water ID:

Layer: 1 Kind Code: **FRESH** Kind:

Water Found Depth: 13.0 Water Found Depth UOM: m

Hole Diameter

Hole ID: 11549174

Diameter: 25.399999618530273

Depth From: 0.0

Depth To: 6.090000152587891

Hole Depth UOM: m
Hole Diameter UOM: cm

Hole Diameter

Hole ID: 11549173

 Diameter:
 20.31999969482422

 Depth From:
 6.090000152587891

 Depth To:
 10.65999984741211

Hole Depth UOM: m
Hole Diameter UOM: cm

22 1 of 1 SSE/0.0 209.8 / -11.02 lot 21 con 6
ON WWIS

Well ID: 6912949 Data Entry Status:

Construction Date: Data Src:

Primary Water Use:DomesticDate Received:12/9/1975Sec. Water Use:0Selected Flag:TRUE

Final Well Status:Water SupplyAbandonment Rec:Water Type:Contractor:5459Casing Material:Form Version:1

Casing Material: Form Version: 1
Audit No: Owner:
Tag: Street Name:

Construction County: Method:

Elevation (m): Municipality: MARKHAM TOWN (MARKHAM TWP)

Elevation Reliability:

Depth to Bedrock:

Well Depth:

Concession:

Overburden/Redrock:

Concession Name:

CON

 Overburden/Bedrock:
 Concession Name:
 CON

 Pump Rate:
 Easting NAD83:

 Static Water Level:
 Northing NAD83:

Flowing (Y/N): Zone:

Flow Rate: UTM Reliability: Clear/Cloudy:

PDF URL (Map): https://d2khazk8e83rdv.cloudfront.net/moe_mapping/downloads/2Water/Wells_pdfs/691\6912949.pdf

Additional Detail(s) (Map)

 Well Completed Date:
 1975/10/27

 Year Completed:
 1975

 Depth (m):
 9.144

 Latitude:
 43.8992353501677

 Longitude:
 -79.3181612642298

 Path:
 691\6912949.pdf

Bore Hole Information

 Bore Hole ID:
 10503543
 Elevation:

 DP2BR:
 Elevrc:

YORK AND TORONTO

Zone:

East83:

North83:

Org CS:

UTMRC:

UTMRC Desc:

Location Method:

17

635068.70

4862056.00

margin of error: 30 m - 100 m

Spatial Status: Code OB: Code OB Desc:

Code OB Desc: Open Hole:

Cluster Kind:

Date Completed: 27-Oct-1975 00:00:00

Remarks: Elevrc Desc:

Location Source Date:

Improvement Location Source: Improvement Location Method: Source Revision Comment: Supplier Comment:

Overburden and Bedrock

Materials Interval

Formation ID: 932762628

 Layer:
 2

 Color:
 6

 General Color:
 BROWN

 Mat1:
 11

 Most Common Material:
 GRAVEL

 Mat2:
 28

 Mat2 Desc:
 SAND

Mat3: Mat3 Desc:

Formation Top Depth: 14.0 Formation End Depth: 30.0 Formation End Depth UOM: ft

Overburden and Bedrock

Materials Interval

Formation ID: 932762627

Layer: 1 Color: 6

General Color: BROWN Mat1: 05
Most Common Material: CLAY

Mat2: Mat2 Desc: Mat3: Mat3 Desc:

Formation Top Depth: 0.0 Formation End Depth: 14.0 Formation End Depth UOM: ft

Method of Construction & Well

<u>Use</u>

Method Construction ID: 966912949

Method Construction Code: 2

Method Construction: Rotary (Convent.)

Other Method Construction:

Pipe Information

Pipe ID: 11052113

Casing No:

Comment: Alt Name:

Construction Record - Casing

Casing ID: 930816537 Layer: Material: Open Hole or Material: STEEL Depth From: Depth To: 26.0 Casing Diameter: 6.0 Casing Diameter UOM: inch Casing Depth UOM: ft

Construction Record - Screen

Screen ID: 933392259 Layer: 1 050 Slot: Screen Top Depth: 26.0 Screen End Depth: 30.0 Screen Material:

Screen Depth UOM: ft Screen Diameter UOM: inch Screen Diameter: 6.0

Results of Well Yield Testing

Pump Test ID: 996912949

Pump Set At: Static Level:

14.0 Final Level After Pumping: 30.0 Recommended Pump Depth: 30.0 Pumping Rate: 10.0 Flowing Rate: Recommended Pump Rate: 10.0

Levels UOM: ft **GPM** Rate UOM: Water State After Test Code: **CLEAR** Water State After Test: Pumping Test Method: 3 **Pumping Duration HR:** Pumping Duration MIN: 0 Flowing: No

Water Details

Water ID: 933996135 Layer: Kind Code: 5 Not stated Kind: Water Found Depth: 14.0 Water Found Depth UOM: ft

NNW/0.0 222.9 / 2.00 lot 25 con 6 1 of 1 23 **WWIS** ON

Well ID: 6919388 Data Entry Status:

Construction Date: Data Src:

3/3/1988 Primary Water Use: Domestic Date Received: TRUE Sec. Water Use: Selected Flag:

Final Well Status: Water Supply Abandonment Rec:

Water Type:Contractor:3108Casing Material:Form Version:1

Audit No: 13897 Owner:
Tag: Street Name:

ConstructionCounty:YORK AND TORONTOMethod:

Elevation (m):Municipality:MARKHAM TOWN (MARKHAM TWP)Elevation Reliability:Site Info:

 Depth to Bedrock:
 Lot:
 025

 Well Depth:
 Concession:
 06

 Overburden/Bedrock:
 Concession Name:
 CON

Pump Rate:Easting NAD83:Static Water Level:Northing NAD83:Flowing (Y/N):Zone:

Flow Rate: UTM Reliability: Clear/Cloudy:

PDF URL (Map): https://d2khazk8e83rdv.cloudfront.net/moe_mapping/downloads/2Water/Wells_pdfs/691\6919388.pdf

Additional Detail(s) (Map)

 Well Completed Date:
 1988/02/24

 Year Completed:
 1988

 Depth (m):
 54.2544

 Latitude:
 43.9144152500418

 Longitude:
 -79.3230605812254

 Path:
 691\6919388.pdf

Bore Hole Information

 Bore Hole ID:
 10509711
 Elevation:

 DP2BR:
 Elevrc:

 Spatial Status:
 Zone:
 17

 Code OB:
 East83:
 634641.00

 Code OB Desc:
 North83:
 4863734.00

Open Hole: Org CS:
Cluster Kind: UTMRC:

Date Completed:24-Feb-1988 00:00:00UTMRC Desc:margin of error: 3 - 10 m

Order No: 21101500436

Remarks: Location Method: gps
Elevrc Desc:

Location Source Date:
Improvement Location Source:

Improvement Location Method: Source Revision Comment:

Supplier Comment:

Overburden and Bedrock

Materials Interval

Formation ID: 932796265

 Layer:
 6

 Color:
 3

 General Color:
 BLUE

 Mat1:
 05

 Most Common Material:
 CLAY

 Mat2:
 81

 Mat2 Desc:
 SANDY

Mat3: Mat3 Desc:

Formation Top Depth: 89.0 Formation End Depth: 129.0

Formation End Depth: 128
Formation End Depth UOM: ft

Overburden and Bedrock

Materials Interval

Formation ID: 932796260

Layer: 1

Color: General Color:

Mat1: 02

Most Common Material: TOPSOIL

Mat2: Mat2 Desc: Mat3: Mat3 Desc:

Formation Top Depth: 0.0 Formation End Depth: 2.0 Formation End Depth UOM: ft

Overburden and Bedrock

Materials Interval

Formation ID: 932796262

 Layer:
 3

 Color:
 6

General Color: BROWN **Mat1:** 28

Most Common Material: SAND

Mat2: Mat2 Desc: Mat3: Mat3 Desc:

Formation Top Depth: 14.0 Formation End Depth: 38.0 Formation End Depth UOM: ft

Overburden and Bedrock

Materials Interval

Formation ID: 932796263

Layer: 4 3 Color: BLUE General Color: 05 Mat1: Most Common Material: CLAY 28 Mat2: Mat2 Desc: SAND Mat3: 11 Mat3 Desc: **GRAVEL** Formation Top Depth: 38.0 Formation End Depth: 71.0 Formation End Depth UOM: ft

Overburden and Bedrock

Materials Interval

Formation ID: 932796267

 Layer:
 8

 Color:
 3

 General Color:
 BLUE

 Mat1:
 28

 Most Common Material:
 SAND

Mat2: Mat2 Desc:

Mat3: Mat3 Desc:

175.0 Formation Top Depth: Formation End Depth: 178.0 Formation End Depth UOM:

Overburden and Bedrock

Materials Interval

Formation ID: 932796264

5 Layer: Color: 3 General Color: **BLUE** Mat1: 05 Most Common Material: CLAY

Mat2: Mat2 Desc: Mat3: Mat3 Desc:

Formation Top Depth: 71.0 Formation End Depth: 89.0 Formation End Depth UOM: ft

Overburden and Bedrock

Materials Interval

Formation ID: 932796266 Layer:

Color: 3 General Color: **BLUE** 05 Mat1: Most Common Material: CLAY Mat2: Mat2 Desc: **GRAVEL**

Mat3: Mat3 Desc:

129.0 Formation Top Depth: Formation End Depth: 175.0 Formation End Depth UOM: ft

Overburden and Bedrock

Materials Interval

Formation ID: 932796261

2 Layer: Color: **BROWN** General Color: Mat1: 05 CLAY Most Common Material: Mat2: 28 Mat2 Desc: SAND Mat3: 11 Mat3 Desc: **GRAVEL** Formation Top Depth: 2.0 Formation End Depth: 14.0

Method of Construction & Well

Formation End Depth UOM:

<u>Use</u>

Method Construction ID: 966919388

Method Construction Code: 2

ft

Method Construction:

Rotary (Convent.)

Other Method Construction:

Pipe Information

 Pipe ID:
 11058281

 Casing No:
 1

 Comment:
 1

Comment: Alt Name:

Construction Record - Casing

 Casing ID:
 930823403

 Layer:
 1

 Material:
 1

 Open Hole or Material:
 STEEL

 Depth From:
 175.0

 Casing Diameter:
 6.0

 Casing Diameter UOM:
 inch

 Casing Depth UOM:
 ft

Construction Record - Screen

Screen ID: 933396383

 Layer:
 1

 Slot:
 008

 Screen Top Depth:
 175.0

 Screen End Depth:
 178.0

Screen Material:

Screen Depth UOM: ft Screen Diameter UOM: inch Screen Diameter: 6.0

Results of Well Yield Testing

Pump Test ID: 996919388

Pump Set At:

Static Level:27.0Final Level After Pumping:100.0Recommended Pump Depth:110.0Pumping Rate:15.0

Flowing Rate:

Recommended Pump Rate: 10.0
Levels UOM: ft
Rate UOM: GPM
Water State After Test Code: 1
Water State After Test: CLEAR
Pumping Test Method: 1
Pumping Duration HR: 2

Pumping Duration MIN: 0
Flowing: No

Water Details

Water ID: 934002338

 Layer:
 1

 Kind Code:
 1

 Kind:
 FRESH

 Water Found Depth:
 175.0

 Water Found Depth UOM:
 ft

Order No: 21101500436

1 of 1 S/0.0 204.2 / -16.61 24 lot 21 con 5 **WWIS**

Well ID: 6923480

Construction Date: Primary Water Use: Not Used

Sec. Water Use:

Final Well Status: Abandoned-Other

Water Type:

Casing Material:

Audit No: 166860

Tag:

Construction Method: Elevation (m): Elevation Reliability:

Depth to Bedrock: Well Depth:

Overburden/Bedrock: Pump Rate:

Static Water Level: Flowing (Y/N): Flow Rate: Clear/Cloudy:

ON

Data Entry Status:

Data Src:

Date Received: 2/6/1996 TRUE Selected Flag:

Abandonment Rec:

Contractor: 5459 Form Version: 1

Owner: Street Name:

YORK AND TORONTO County:

MARKHAM TOWN (MARKHAM TWP)

Order No: 21101500436

Municipality:

Site Info: Lot: 021

05 Concession: Concession Name: CON

Easting NAD83: Northing NAD83: Zone: UTM Reliability:

PDF URL (Map): https://d2khazk8e83rdv.cloudfront.net/moe_mapping/downloads/2Water/Wells_pdfs/692\6923480.pdf

Additional Detail(s) (Map)

Well Completed Date: 1995/12/07 1995 Year Completed:

Depth (m):

Latitude: 43.8988520683997 -79.3202601734731 Longitude: Path: 692\6923480.pdf

Bore Hole Information

Bore Hole ID: 10513782

DP2BR: Spatial Status: Code OB: Code OB Desc: Open Hole:

Cluster Kind:

Date Completed: 07-Dec-1995 00:00:00

Remarks: Elevrc Desc:

Location Source Date:

Improvement Location Source: Improvement Location Method: Source Revision Comment: Supplier Comment:

Annular Space/Abandonment

Sealing Record

933216554 Plug ID: 3 Layer: Plug From: 18.0 19.0 Plug To: Plug Depth UOM: ft

Elevation: Elevrc:

Zone: 17

East83: 634901.00 North83: 4862010.00

Org CS:

UTMRC:

margin of error: 3 - 10 m **UTMRC Desc:**

Location Method: gps

Annular Space/Abandonment

Sealing Record

 Plug ID:
 933216553

 Layer:
 2

 Plug From:
 10.0

 Plug To:
 18.0

 Plug Depth UOM:
 ft

Annular Space/Abandonment

Sealing Record

 Plug ID:
 933216552

 Layer:
 1

 Plug From:
 9.0

Plug From:9.0Plug To:10.0Plug Depth UOM:ft

Method of Construction & Well

Use

Method Construction ID:966923480Method Construction Code:0Method Construction:Not Known

Other Method Construction:

Pipe Information

 Pipe ID:
 11062352

 Casing No:
 1

Comment: Alt Name:

Construction Record - Casing

Casing ID: 930828075

Layer: 1

Material:

Open Hole or Material:

Depth From: Depth To:

Casing Diameter: 24.0
Casing Diameter UOM: inch
Casing Depth UOM: ft

25 1 of 1 S/0.0 204.3 / -16.56 lot 21 con 5 ON WWIS

Well ID: 6922816 Data Entry Status:

Construction Date:Data Src:1Primary Water Use:DomesticDate Received:9/2/1994Sec. Water Use:Selected Flag:TRUE

Final Well Status: Water Supply
Water Type:
Abandonment Rec:
Contractor: 3108

Casing Material: Form Version: 1
Audit No: 143817 Owner:

Tag:Street Name:ConstructionCounty:YORK AND TORONTO

Elevation (m): Municipality: MARKHAM TOWN (MARKHAM TWP)

Order No: 21101500436

Method:

DB Map Key Number of Direction/ Elev/Diff Site

Records Distance (m) (m)

Elevation Reliability: Site Info: Depth to Bedrock: 021 Lot: 05 Well Depth: Concession: Overburden/Bedrock: CON Concession Name:

Pump Rate: Easting NAD83: Northing NAD83: Static Water Level: Flowing (Y/N): Zone:

UTM Reliability: Flow Rate: Clear/Cloudy:

https://d2khazk8e83rdv.cloudfront.net/moe_mapping/downloads/2Water/Wells_pdfs/692\6922816.pdf PDF URL (Map):

Additional Detail(s) (Map)

Well Completed Date: 1994/08/11 Year Completed: 1994 Depth (m): 71.628

43.8986309488286 Latitude: Longitude: -79.3199177506641 Path: 692\6922816.pdf

Bore Hole Information

10513119 Bore Hole ID: Elevation: DP2BR: Elevrc:

Spatial Status: Zone: 17 Code OB: East83: 634929.00 Code OB Desc: North83: 4861986.00 Open Hole: Org CS: N83 Cluster Kind: UTMRC:

11-Aug-1994 00:00:00 margin of error: 30 m - 100 m Date Completed: **UTMRC Desc:**

Order No: 21101500436

Remarks: **Location Method:** Elevrc Desc:

Location Source Date: Improvement Location Source:

Improvement Location Method: Source Revision Comment: Supplier Comment:

Overburden and Bedrock

Materials Interval

Formation ID: 932816176

Layer: 6 3 Color: General Color: **BLUE** Mat1: 05

Most Common Material: CLAY Mat2: Mat2 Desc:

Mat3: Mat3 Desc: Formation Top Depth: 85.0

Formation End Depth: 195.0 Formation End Depth UOM:

Overburden and Bedrock

Materials Interval

Formation ID: 932816178

Layer: 8 3 Color:

 General Color:
 BLUE

 Mat1:
 05

 Most Common Material:
 CLAY

 Mat2:
 28

 Mat2 Desc:
 SAND

Mat3: Mat3 Desc:

Formation Top Depth: 200.0 Formation End Depth: 226.0 Formation End Depth UOM: ft

Overburden and Bedrock

Materials Interval

 Formation ID:
 932816175

 Layer:
 5

Color: 3
General Color: BLUE
Mat1: 05
Most Common Material: CLAY
Mat2: 28
Mat2 Desc: SAND

Mat3: Mat3 Desc:

Formation Top Depth: 83.0 Formation End Depth: 85.0 Formation End Depth UOM: ft

Overburden and Bedrock

Materials Interval

Formation ID: 932816172

 Layer:
 2

 Color:
 6

 General Color:
 BROWN

 Mat1:
 05

 Most Common Material:
 CLAY

 Mat2:
 11

 Mat2 Desc:
 GRAVEL

Mat3: Mat3 Desc:

Formation Top Depth: 3.0
Formation End Depth: 34.0
Formation End Depth UOM: ft

Overburden and Bedrock

Materials Interval

Formation ID: 932816180

 Layer:
 10

 Color:
 3

 General Color:
 BLUE

 Mat1:
 17

 Most Common Material:
 SHALE

Mat2: Mat2 Desc: Mat3: Mat3 Desc:

Formation Top Depth: 233.0 Formation End Depth: 235.0 Formation End Depth UOM: ft

Overburden and Bedrock

Materials Interval

Formation ID: 932816171

Layer:

Color:

General Color:

Mat1: 02

Most Common Material: TOPSOIL

Mat2:

Mat2 Desc: Mat3: Mat3 Desc:

Formation Top Depth: 0.0 Formation End Depth: 3.0 Formation End Depth UOM: ft

Overburden and Bedrock

Materials Interval

Formation ID: 932816179

 Layer:
 9

 Color:
 3

 General Color:
 BLUE

 Mat1:
 05

 Most Common Material:
 CLAY

 Mat2:
 73

 Mat2 Desc:
 HARD

Mat3:

Mat3 Desc:

Formation Top Depth: 226.0 Formation End Depth: 233.0 Formation End Depth UOM: ft

Overburden and Bedrock

Materials Interval

Formation ID: 932816173

 Layer:
 3

 Color:
 3

 General Color:
 BLUE

 Mat1:
 05

 Most Common Material:
 CLAY

Mat2: Mat2 Desc: Mat3: Mat3 Desc:

Formation Top Depth: 34.0 **Formation End Depth:** 79.0

Formation End Depth UOM: 19.0

Overburden and Bedrock

Materials Interval

Formation ID: 932816177

 Layer:
 7

 Color:
 3

 General Color:
 BLUE

 Mat1:
 28

 Most Common Material:
 SAND

Mat2: Mat2 Desc: Mat3:

Mat3 Desc:

Formation Top Depth: 195.0 Formation End Depth: 200.0 Formation End Depth UOM: ft

Overburden and Bedrock

Materials Interval

Formation ID: 932816174

Layer:

Color:

General Color:

Mat1: 28
Most Common Material: SAND

Mat2: Mat2 Desc: Mat3: Mat3 Desc:

Formation Top Depth: 79.0 Formation End Depth: 83.0

ft

Annular Space/Abandonment

Formation End Depth UOM:

Sealing Record

 Plug ID:
 933215530

 Layer:
 3

 Plug From:
 75.0

 Plug To:
 76.0

 Plug Depth UOM:
 ft

Annular Space/Abandonment

Sealing Record

Plug ID: 933215529

 Layer:
 2

 Plug From:
 75.0

 Plug Depth UOM:
 ft

Annular Space/Abandonment

Sealing Record

Plug ID: 933215528

 Layer:
 1

 Plug From:
 0.0

 Plug To:
 20.0

 Plug Depth UOM:
 ft

Method of Construction & Well

<u>Use</u>

Method Construction ID: 966922816

Method Construction Code: 2

Method Construction: Rotary (Convent.)

Other Method Construction:

Pipe Information

Pipe ID: 11061689

Casing No:

Comment: Alt Name:

Construction Record - Casing

Casing ID: 930827358

Layer: 1
Material: 1

Open Hole or Material: STEEL

Depth From:

Depth To: 76.0
Casing Diameter: 6.0
Casing Diameter UOM: inch
Casing Depth UOM: ft

Construction Record - Screen

Screen ID: 933398748

 Layer:
 1

 Slot:
 012

 Screen Top Depth:
 79.0

 Screen End Depth:
 83.0

Screen Material:

Screen Depth UOM: ft Screen Diameter UOM: inch Screen Diameter: 6.0

Results of Well Yield Testing

Pump Test ID: 996922816

Pump Set At:

6.0 Static Level: Final Level After Pumping: 78.0 Recommended Pump Depth: 78.0 Pumping Rate: 5.0 Flowing Rate: 4.0 Recommended Pump Rate: Levels UOM: Rate UOM: **GPM** Water State After Test Code: **CLEAR** Water State After Test: Pumping Test Method: Pumping Duration HR: 6 **Pumping Duration MIN:** 0 No Flowing:

Draw Down & Recovery

 Pump Test Detail ID:
 934634589

 Test Type:
 Draw Down

 Test Duration:
 30

 Test Level:
 78.0

 Test Level UOM:
 ft

Draw Down & Recovery

 Pump Test Detail ID:
 934875977

 Test Type:
 Draw Down

 Test Duration:
 45

 Test Level:
 78.0

 Test Level UOM:
 ft

Order No: 21101500436

Draw Down & Recovery

 Pump Test Detail ID:
 934360705

 Test Type:
 Draw Down

 Test Duration:
 15

 Test Level:
 78.0

 Test Level UOM:
 ft

Draw Down & Recovery

 Pump Test Detail ID:
 935149403

 Test Type:
 Draw Down

 Test Duration:
 60

 Test Level:
 78.0

 Test Level UOM:
 ft

Water Details

Water ID: 934005460 **Layer:** 1

Kind Code: 1
Kind: FRESH
Water Found Depth: 79.0
Water Found Depth UOM: ft

26 1 of 1 N/0.0 219.9 / -1.00 lot 25 con 6 ON WWIS

Well ID: 6903831 Data Entry Status:

Construction Date: Data Src:

Primary Water Use: Livestock Date Received: 1/29/1962
Sec. Water Use: Domestic Selected Flag: TRUE
Final Well Status: Water Supply Abandonment Rec:

Water Type: Contractor: 3108
Casing Material: Form Version: 1
Audit No: Owner:
Tag: Street Name:

 Construction
 County:
 YORK AND TORONTO

 Method:

 Elevation (m):
 Municipality:
 MARKHAM TOWN (MARKHAM TWP)

 Elevation Reliability:
 Site Info:

Depth to Bedrock: Lot: 025
Well Depth: Concession: 06

 Well Depth:
 Concession:
 06

 Overburden/Bedrock:
 Concession Name:
 CON

 Pump Rate:
 Easting NAD83:

Fump Rate: Easting NAD83:
Static Water Level: Northing NAD83:
Flowing (Y/N): Zone:
Flow Rate: UTM Reliability:
Clear/Cloudy:

PDF URL (Map): https://d2khazk8e83rdv.cloudfront.net/moe_mapping/downloads/2Water/Wells_pdfs/690\6903831.pdf

Order No: 21101500436

Additional Detail(s) (Map)

 Well Completed Date:
 1961/12/15

 Year Completed:
 1961

 Depth (m):
 27.432

 Latitude:
 43.9148244017584

 Longitude:
 -79.3221062569547

 Path:
 690\6903831.pdf

Bore Hole Information

Bore Hole ID: 10494558

DP2BR: Spatial Status: Code OB: Code OB Desc:

Open Hole: Cluster Kind:

Date Completed: 15-Dec-1961 00:00:00

Remarks: Elevrc Desc:

Location Source Date:

Improvement Location Source: Improvement Location Method: Source Revision Comment: Supplier Comment:

Overburden and Bedrock

Materials Interval

Formation ID: 932721537

Layer: 1

Color:

General Color:

Mat1: 23

Most Common Material: PREVIOUSLY DUG

Mat2: Mat2 Desc: Mat3: Mat3 Desc:

Formation Top Depth: 0.0 Formation End Depth: 27.0 Formation End Depth UOM: ft

Overburden and Bedrock

Materials Interval

Formation ID: 932721538

 Layer:
 2

 Color:
 3

 General Color:
 BLUE

 Mat1:
 05

 Most Common Material:
 CLAY

Mat2: Mat2 Desc: Mat3: Mat3 Desc:

Formation Top Depth: 27.0
Formation End Depth: 40.0
Formation End Depth UOM: ft

Overburden and Bedrock

Materials Interval

Formation ID: 932721539

Layer: 3

Color:

General Color:

 Mat1:
 05

 Most Common Material:
 CLAY

 Mat2:
 09

Mat2 Desc: MEDIUM SAND

Elevation: Elevrc:

Zone: 17

East83: 634716.70 **North83**: 4863781.00

Org CS:

UTMRC:

UTMRC Desc: margin of error: 100 m - 300 m

Location Method: p5

Mat3: Mat3 Desc:

Formation Top Depth: 40.0 Formation End Depth: 75.0 Formation End Depth UOM: ft

Overburden and Bedrock

Materials Interval

Formation ID: 932721540

Layer: Color:

General Color:

Mat1: 09

Most Common Material: MEDIUM SAND

Mat2: Mat2 Desc: Mat3: Mat3 Desc:

Formation Top Depth: 75.0 Formation End Depth: 90.0 Formation End Depth UOM: ft

Method of Construction & Well

<u>Use</u>

Method Construction ID: 966903831

Method Construction Code:

Method Construction: Cable Tool

Other Method Construction:

Pipe Information

Pipe ID: 11043128

Casing No:

Comment: Alt Name:

Construction Record - Casing

Casing ID: 930806810

Layer: 1
Material: 1

Open Hole or Material: STEEL

Depth From:

Depth To: 78.0
Casing Diameter: 4.0
Casing Diameter UOM: inch
Casing Depth UOM: ft

Construction Record - Screen

Screen ID: 933387724

Layer:

 Slot:
 004

 Screen Top Depth:
 78.0

 Screen End Depth:
 82.0

Screen Material:

Screen Depth UOM: ft Screen Diameter UOM: inch Screen Diameter: 4.0

Order No: 21101500436

Results of Well Yield Testing

Pump Test ID: 996903831

Pump Set At:

Static Level: 30.0 Final Level After Pumping: 60.0 Recommended Pump Depth: 70.0 Pumping Rate: 4.0 Flowing Rate: Recommended Pump Rate: 3.0 Levels UOM: ft Rate UOM: **GPM** Water State After Test Code: Water State After Test: **CLEAR Pumping Test Method: Pumping Duration HR:** 2 Pumping Duration MIN: 0 Flowing: No

Water Details

Well ID:

Construction Date:

Primary Water Use:

Sec. Water Use:

Water Type:

Audit No:

Tag: Construction

Method: Elevation (m):

Final Well Status:

Casing Material:

Elevation Reliability:

Overburden/Bedrock:

Depth to Bedrock: Well Depth:

Static Water Level:

Pump Rate:

Flow Rate:

Flowing (Y/N):

Clear/Cloudy:

Water ID: 933987476 Layer: Kind Code: 1 Kind: **FRESH** Water Found Depth: 75.0 Water Found Depth UOM:

27 1 of 1 SSE/0.0 209.9 / -10.97

7218632

C24338

A153753

Data Entry Status: Yes

Data Src:

ON

Date Received: TRUE Selected Flag: Abandonment Rec: 7230 Contractor:

Form Version: 8

Owner: Street Name:

County: YORK AND TORONTO

Lot: Concession: Concession Name: Easting NAD83: Northing NAD83: Zone:

PDF URL (Map):

Additional Detail(s) (Map)

Well Completed Date: 2013/11/05 Year Completed: 2013

Depth (m):

Latitude: 43.8988968057202 -79.3177935154836 Longitude:

erisinfo.com | Environmental Risk Information Services

WWIS

3/28/2014

MARKHAM TOWN (MARKHAM TWP)

Municipality: Site Info:

UTM Reliability:

Number of Direction/ Elev/Diff Site DΒ Map Key Records Distance (m) (m)

Path:

Bore Hole Information

Bore Hole ID: 1004727479 Elevation: DP2BR: Elevro:

Spatial Status: Zone: 17 635099.00 Code OB: East83: Code OB Desc: North83: 4862019.00 Open Hole: Org CS: UTM83

Cluster Kind: **UTMRC:** Date Completed: margin of error: 30 m - 100 m 05-Nov-2013 00:00:00 UTMRC Desc:

Remarks: Location Method: wwr

Elevrc Desc:

Location Source Date:

Improvement Location Source: Improvement Location Method: Source Revision Comment: Supplier Comment:

> 1 of 1 NNW/0.0 222.9 / 2.00 KENNEDY RD. lot 25 con 6 28 **WWIS** Markham ON

Well ID: 7134480 Data Entry Status:

Construction Date:

Primary Water Use: Monitoring

Sec. Water Use:

Final Well Status: Abandoned-Other

Water Type: Casing Material:

Audit No: Z101430

A064966 Tag: Construction

Method: Elevation (m): Elevation Reliability: Depth to Bedrock:

Well Depth: Overburden/Bedrock:

Pump Rate: Static Water Level: Flowing (Y/N): Flow Rate:

Clear/Cloudy:

Data Src:

Date Received: 11/19/2009 TRUE Selected Flag: Abandonment Rec: Yes 5459 Contractor: Form Version: 7

Owner:

KENNEDY RD. Street Name: County: YORK AND TORONTO

MARKHAM TOWN (MARKHAM TWP) Municipality:

Order No: 21101500436

Site Info:

Lot: 025 Concession: 06 Concession Name: CON

Easting NAD83: Northing NAD83:

Zone:

UTM Reliability:

PDF URL (Map): https://d2khazk8e83rdv.cloudfront.net/moe_mapping/downloads/2Water/Wells_pdfs/713\7134480.pdf

Additional Detail(s) (Map)

2009/10/02 Well Completed Date: Year Completed: 2009 Depth (m): 9.144

43.9152395293898 Latitude: Longitude: -79.323398620096 Path: 713\7134480.pdf

Bore Hole Information

Bore Hole ID: 1002834714 Elevation: DP2BR: Elevro:

Spatial Status: Zone:

634612.00 Code OB: East83:

Location Method:

wwr

Order No: 21101500436

 Code OB Desc:
 North83:
 4863825.00

 Open Hole:
 Org CS:
 UTM83

 Cluster Kind:
 UTMRC:
 4

 Cluster Kind:
 UTMRC:
 4

 Date Completed:
 02-Oct-2009 00:00:00
 UTMRC Desc:
 margin of error : 30 m - 100 m

Remarks: Elevrc Desc:

Location Source Date:

Improvement Location Source: Improvement Location Method: Source Revision Comment: Supplier Comment:

Overburden and Bedrock

Materials Interval

Formation ID: 1003023688

Layer: 1

Color:

General Color:

Mat1: 24

Most Common Material: PREV. DRILLED

Mat2: Mat2 Desc: Mat3: Mat3 Desc:

Formation Top Depth: 0.0 Formation End Depth: 30.0 Formation End Depth UOM: ft

Overburden and Bedrock

Materials Interval

Formation ID: 1003023689

Layer: 2

Color:

General Color:

Mat1:

Most Common Material:

Mat2: Mat2 Desc: Mat3: Mat3 Desc:

Formation Top Depth: 30.0

Formation End Depth:
Formation End Depth UOM: ft

Annular Space/Abandonment

Sealing Record

Plug ID: 1003023692

 Layer:
 2

 Plug From:
 15.0

 Plug To:
 18.0

 Plug Depth UOM:
 ft

Annular Space/Abandonment

Sealing Record

Plug ID: 1003023691

 Layer:
 1

 Plug From:
 0.0

 Plug To:
 15.0

Plug Depth UOM:

Annular Space/Abandonment

Sealing Record

Plug ID: 1003023693

ft

 Layer:
 3

 Plug From:
 18.0

 Plug To:
 30.0

 Plug Depth UOM:
 ft

Method of Construction & Well

<u>Use</u>

Method Construction ID: 1003023698

Method Construction Code: Method Construction: Other Method Construction:

Pipe Information

Pipe ID: 1003023687

Casing No: 0

Comment: Alt Name:

Construction Record - Casing

Casing ID: 1003023695

Layer: 1 Material: 5

Open Hole or Material:PLASTICDepth From:0.0Depth To:20.0Casing Diameter:2.0Casing Diameter UOM:inchCasing Depth UOM:ft

Construction Record - Screen

Screen ID: 1003023696

 Layer:
 1

 Slot:
 10

 Screen Top Depth:
 20.0

 Screen End Depth:
 30.0

 Screen Material:
 5

 Screen Depth UOM:
 ft

 Screen Diameter UOM:
 inch

Water Details

Screen Diameter:

Water ID: 1003023694

Layer: Kind Code: Kind:

Water Found Depth:

Water Found Depth UOM: ft

Hole Diameter

2.0

 Hole ID:
 1003023690

 Diameter:
 2.0

 Depth From:
 0.0

 Depth To:
 30.0

 Hole Depth UOM:
 ft

 Hole Diameter UOM:
 inch

29 1 of 1 SSE/0.0 208.7 / -12.15 lot 21 con 6 ON WWIS

Well ID: 6903820 Data Entry Status:

Construction Date: Data Src:

Primary Water Use:DomesticDate Received:7/25/1963Sec. Water Use:0Selected Flag:TRUE

Final Well Status: Water Supply Abandonment Rec:

Water Type: Contractor: 5420
Casing Material: Form Version: 1
Audit No: Owner:

Tag: Street Name:

Construction County: YORK AND TORONTO Method:

Elevation (m):Municipality:MARKHAM TOWN (MARKHAM TWP)Elevation Reliability:Site Info:

 Elevation Reliability:
 Site Info:

 Depth to Bedrock:
 Lot:
 021

 Well Depth:
 Concession:
 06

Overburden/Bedrock:Concession.60Pump Rate:Easting NAD83:Static Water Level:Northing NAD83:

Flowing (Y/N): Zone:
Flow Rate: UTM Reliability:
Clear/Cloudy:

PDF URL (Map): https://d2khazk8e83rdv.cloudfront.net/moe_mapping/downloads/2Water/Wells_pdfs/690\6903820.pdf

Additional Detail(s) (Map)

 Well Completed Date:
 1963/06/19

 Year Completed:
 1963

 Depth (m):
 10.0584

 Latitude:
 43.8983203247961

 Longitude:
 -79.3177761315224

 Path:
 690\6903820.pdf

Bore Hole Information

 Bore Hole ID:
 10494547
 Elevation:

 DP2BR:
 Elevrc:

 Spatial Status:
 Zone:
 17

 Code OB:
 East83:
 635101.70

 Code OB Desc:
 North83:
 4861955.00

Open Hole: Org CS: Cluster Kind: UTMRC:

Date Completed: 19-Jun-1963 00:00:00 UTMRC Desc: margin of error: 100 m - 300 m

Order No: 21101500436

Remarks: Location Method: p5

Elevrc Desc:

Location Source Date:
Improvement Location Source:
Improvement Location Method:

Source Revision Comment: Supplier Comment:

Overburden and Bedrock

Materials Interval

Formation ID: 932721483

Layer:

Color:

General Color:

Mat1: 02

Most Common Material: TOPSOIL

Mat2: Mat2 Desc: Mat3: Mat3 Desc:

Formation Top Depth: 0.0 Formation End Depth: 1.0

Formation End Depth UOM:

Overburden and Bedrock

Materials Interval

Formation ID: 932721484

 Layer:
 2

 Color:
 6

 General Color:
 BROWN

 Mat1:
 05

 Most Common Material:
 CLAY

Mat2: Mat2 Desc: Mat3: Mat3 Desc:

Formation Top Depth: 1.0
Formation End Depth: 12.0
Formation End Depth UOM: ft

Overburden and Bedrock

Materials Interval

Formation ID: 932721485

 Layer:
 3

 Color:
 3

 General Color:
 BLUE

 Mat1:
 05

 Most Common Material:
 CLAY

 Mat2:
 12

 Mat2 Desc:
 STONES

Mat3: Mat3 Desc:

Formation Top Depth: 12.0 Formation End Depth: 33.0

Formation End Depth: 33.0 Formation End Depth UOM: ft

Method of Construction & Well

<u>Use</u>

Method Construction ID:966903820Method Construction Code:6

Method Construction: Boring
Other Method Construction:

Pipe Information

Pipe ID: 11043117

Casing No: Comment:

Alt Name:

Construction Record - Casing

Casing ID: 930806799

Layer: Material: 3

Open Hole or Material: CONCRETE

Depth From:

Depth To: 33.0 Casing Diameter: 34.0 Casing Diameter UOM: inch Casing Depth UOM:

Results of Well Yield Testing

Pump Test ID: 996903820

Pump Set At:

Static Level: 16.0

Final Level After Pumping:

Recommended Pump Depth: 30.0

Pumping Rate: Flowing Rate:

Recommended Pump Rate: 2.0 Levels UOM: ft

Rate UOM: **GPM** Water State After Test Code: Water State After Test: **CLEAR**

Pumping Test Method: **Pumping Duration HR: Pumping Duration MIN:**

Flowing: No

Water Details

30

Water ID: 933987465

Layer: Kind Code: Kind: **FRESH** Water Found Depth: 22.0 Water Found Depth UOM:

ON

220.9 / 0.05

N/0.0

6903830 Well ID: Construction Date:

1 of 1

Primary Water Use: **Domestic**

Sec. Water Use:

Water Supply Final Well Status:

Water Type: Casing Material: Audit No:

Tag: Construction Method: Elevation (m):

Elevation Reliability: Depth to Bedrock: Well Depth:

Data Entry Status:

lot 25 con 6

Data Src:

Date Received: 11/9/1959 Selected Flag: TRUE

Abandonment Rec:

Contractor: 1413 Form Version: 1

Owner: Street Name:

YORK AND TORONTO County:

MARKHAM TOWN (MARKHAM TWP) Municipality:

WWIS

Order No: 21101500436

Site Info:

025 Lot: 06 Concession:

DB Number of Direction/ Elev/Diff Site Map Key Records Distance (m) (m)

Overburden/Bedrock: CON Concession Name:

Pump Rate: Easting NAD83: Static Water Level: Northing NAD83:

Flowing (Y/N): Zone:

Flow Rate: UTM Reliability: Clear/Cloudy:

https://d2khazk8e83rdv.cloudfront.net/moe_mapping/downloads/2Water/Wells_pdfs/690\6903830.pdf PDF URL (Map):

Additional Detail(s) (Map)

1959/10/12 Well Completed Date: Year Completed: 1959 Depth (m): 13.1064

Latitude: 43.9155425144785 Longitude: -79.3225718180422 690\6903830.pdf Path:

Bore Hole Information

Bore Hole ID: 10494557 Elevation: DP2BR: Elevrc:

Spatial Status: Zone: 17 634677.70 Code OB: East83: Code OB Desc: North83:

4863860.00 Org CS: Open Hole:

Cluster Kind: **UTMRC**: Date Completed: 12-Oct-1959 00:00:00 **UTMRC Desc:**

margin of error: 100 m - 300 m Location Method: Remarks: р5

Order No: 21101500436

Elevrc Desc:

Location Source Date: Improvement Location Source:

Improvement Location Method: Source Revision Comment:

Supplier Comment:

Overburden and Bedrock **Materials Interval**

932721535 Formation ID:

Layer:

Color: General Color:

09 Mat1:

MEDIUM SAND Most Common Material:

Mat2:

Mat2 Desc: **GRAVEL**

Mat3:

Mat3 Desc:

15.0 Formation Top Depth: Formation End Depth: 23.0 Formation End Depth UOM:

Overburden and Bedrock

Materials Interval

932721536 Formation ID:

Layer:

Color: General Color:

Mat1: 09

MEDIUM SAND Most Common Material:

Mat2: Mat2 Desc: Mat3: Mat3 Desc:

Formation Top Depth: 23.0
Formation End Depth: 43.0
Formation End Depth UOM: ft

Overburden and Bedrock Materials Interval

Formation ID: 932721534

 Layer:
 1

 Color:
 3

 General Color:
 BLUE

 Mat1:
 05

 Most Common Material:
 CLAY

Mat2: Mat2 Desc: Mat3: Mat3 Desc:

Formation Top Depth: 0.0
Formation End Depth: 15.0
Formation End Depth UOM: ft

Method of Construction & Well

<u>Use</u>

Method Construction ID: 966903830

Method Construction Code: 1

Method Construction: Cable Tool

Other Method Construction:

Pipe Information

Pipe ID: 11043127

Casing No:

Comment: Alt Name:

Construction Record - Casing

Casing ID: 930806809

Layer: 1
Material: 1

Open Hole or Material: STEEL
Depth From:
Depth To: 43.0
Casing Diameter: 6.0
Casing Diameter UOM: inch
Casing Depth UOM: ft

Results of Well Yield Testing

Pump Test ID: 996903830

Pump Set At: Static Level: 23.0 Final Level After Pumping: 26.0

Recommended Pump Depth:

Pumping Rate: 3.0

Flowing Rate:

Recommended Pump Rate:

Order No: 21101500436

Number of Direction/ Elev/Diff Site DΒ Map Key Records Distance (m) (m) Levels UOM: ft Rate UOM: **GPM** Water State After Test Code: **CLEAR** Water State After Test: Pumping Test Method: **Pumping Duration HR: Pumping Duration MIN:** Flowing: No Water Details 933987475 Water ID: Layer: Kind Code: 1 **FRESH** Kind: Water Found Depth: 43.0 Water Found Depth UOM: ft 31 1 of 3 SSE/0.0 206.8 / -14.07 4522 Major Mackenzie Drive East **EHS** Markham ON L6C 1K6 20060503015 Major Mackenzie Drive East and Kennedy Order No: Nearest Intersection: Road (NE corner) С Status: Municipality: Report Type: Complete Report Client Prov/State: ON 5/11/2006 Report Date: Search Radius (km): 0.25 Date Received: 5/3/2006 X: -79.318528 Previous Site Name: Y: 43.897939 Lot/Building Size: Additional Info Ordered: Fire Insur. Maps and/or Site Plans 31 2 of 3 SSE/0.0 206.8 / -14.07 Imperial Oil **GEN** 4522 Maior Mackenzie Drive East Markham ON L6C 1K6 ON7158600 Generator No: Status: SIC Code: 447190 Co Admin: SIC Description: Other Gasoline Stations Choice of Contact: Approval Years: 06 Phone No Admin: PO Box No: Contam. Facility: MHSW Facility: Country: Detail(s) Waste Class: 146 OTHER SPECIFIED INORGANICS Waste Class Desc: Waste Class: 150 Waste Class Desc: **INERT INORGANIC WASTES** Waste Class: 221 Waste Class Desc: LIGHT FUELS 31 3 of 3 SSE/0.0 206.8 / -14.07 4522 MAJOR MACKENZIE DR **EHS** MARKHAM ON Order No: 20150427120 Nearest Intersection: Status: С Municipality:

Client Prov/State:

Search Radius (km):

ON

.25

Order No: 21101500436

Standard Report

01-MAY-15

Report Type:

Report Date:

Map Key Number of Direction/ Elev/Diff Site DB

-79.318365

43.89805

1

17

MARKHAM TOWN (MARKHAM TWP)

Order No: 21101500436

WWIS

4522 MAHOR MACKENZIE DR

MARKHAM ON

Municipality:

Records Distance (m) (m)

Date Received: 27-APR-15 X:
Previous Site Name: Y:
Lot/Building Size:

Additional Info Ordered:

32 1 of 1 NNW/0.0 222.1 / 1.25 Elgin Mills Rd Ekennedy Rd EHS Markham ON

mai Kriairi

Order No:20130219035Nearest Intersection:Status:CMunicipality:

 Report Type:
 Custom Report
 Client Prov/State:
 ON

 Report Date:
 28-FEB-13
 Search Radius (km):
 .25

 Date Received:
 19-FEB-13
 X:
 -79.328621

Previous Site Name: Lot/Building Size: Additional Info Ordered:

1 of 1

33

Elevation (m):

Y:

Well ID: 6930839 Data Entry Status:

Construction Date: Data Src:

SSE/0.0

Primary Water Use:Not UsedDate Received:11/7/2006Sec. Water Use:Selected Flag:TRUE

Final Well Status: Observation Wells Abandonment Rec:
Water Type: Contractor: 6032

Water Type: Contractor: 603: Casing Material: Form Version: 3

 Audit No:
 Z05116
 Owner:

 Tag:
 A005200
 Street Name:
 4522 MAHOR MACKENZIE DR

Construction County: YORK AND TORONTO Method:

206.8 / -14.02

Elevation Reliability:

Depth to Bedrock:

Well Depth:

Overburden/Bedrock:

Site Info:

Lot:

Concession:

Concession Name:

Pump Rate: Easting NAD83:
Static Water Level: Northing NAD83:
Flowing (Y/N): Zone:
Flow Rate: UTM Reliability:
Clear/Cloudy:

PDF URL (Map): https://d2khazk8e83rdv.cloudfront.net/moe_mapping/downloads/2Water/Wells_pdfs/693\6930839.pdf

Additional Detail(s) (Map)

 Well Completed Date:
 2006/05/19

 Year Completed:
 2006

 Depth (m):
 6.1

 Latitude:
 43.8978502444536

 Longitude:
 -79.3182587836571

 Path:
 693\6930839.pdf

Bore Hole Information

Bore Hole ID: 11696083 Elevation:

DP2BR: Elevrc: Spatial Status: Zone:

 Code OB:
 East83:
 635064.00

 Code OB Desc:
 North83:
 4861902.00

Org CS:

UTMRC: UTMRC Desc:

Location Method:

UTM83

wwr

margin of error: 10 - 30 m

Order No: 21101500436

Open Hole: Cluster Kind:

Date Completed: 19-May-2006 00:00:00

Remarks: Elevrc Desc:

Location Source Date: Improvement Location Source: Improvement Location Method: Source Revision Comment:

Supplier Comment:

Overburden and Bedrock

Materials Interval

933083308 Formation ID:

Layer:

Color: 6

General Color: **BROWN** Mat1: 02 Most Common Material: **TOPSOIL** Mat2: 05 Mat2 Desc: **CLAY**

Mat3: Mat3 Desc:

Formation Top Depth: 0.0

2.440000057220459 Formation End Depth:

Formation End Depth UOM:

Overburden and Bedrock

Materials Interval

Formation ID: 933083309

Layer: Color: 2 General Color: **GREY** Mat1: 34 TILL Most Common Material: Mat2: 11 Mat2 Desc: **GRAVEL** Mat3: 28 Mat3 Desc: SAND

Formation Top Depth: 2.440000057220459 Formation End Depth: 6.099999904632568

Formation End Depth UOM:

Annular Space/Abandonment

Sealing Record

Plug ID: 933308777

Layer: Plug From:

0.10000000149011612 Plug To:

Plug Depth UOM:

Annular Space/Abandonment

Sealing Record

Plug ID: 933308778

Layer:

Plug From: 0.10000000149011612 Plug To: 2.440000057220459

Plug Depth UOM:

DB Map Key Number of Direction/ Elev/Diff

Records

Distance (m)

(m)

Site

Method of Construction & Well

Method Construction ID: 966930839 **Method Construction Code:**

Method Construction: Boring

Other Method Construction:

Pipe Information

Pipe ID: 11700949 Casing No:

Comment: Alt Name:

Construction Record - Casing

Casing ID: 930892537

Layer: Material: 5

PLASTIC Open Hole or Material:

Depth From: 0.15000000596046448 3.049999952316284 Depth To:

Casing Diameter: Casing Diameter UOM: cm Casing Depth UOM: m

Construction Record - Screen

933421807 Screen ID:

Layer:

Slot:

3.049999952316284 Screen Top Depth: Screen End Depth: 6.099999904632568

Screen Material: Screen Depth UOM: m Screen Diameter UOM: cm Screen Diameter: 6.0

Hole Diameter

Hole ID: 11760352 Diameter: 20.0 Depth From: 0.0

6.099999904632568 Depth To:

Hole Depth UOM: m Hole Diameter UOM: cm

1 of 1 SSE/0.0 204.5 / -16.39 MAJOR MACKENZIE DR. lot 21 con 5 34 **WWIS** Markham ON

7141955 Well ID:

Construction Date:

Primary Water Use: Monitoring

Sec. Water Use:

Final Well Status:

Observation Wells

Water Type: Casing Material:

Audit No: Z110272 Tag: A095582

Contractor: Form Version: Owner:

Data Src:

Data Entry Status:

Abandonment Rec:

Date Received:

Selected Flag:

Street Name: MAJOR MACKENZIE DR.

3/24/2010

Order No: 21101500436

TRUE

1663

Map Key Number of Direction/ Elev/Diff Site DΒ

Records Distance (m) (m)

YORK AND TORONTO Construction County: Method:

Elevation (m): MARKHAM TOWN (MARKHAM TWP) Municipality: Site Info: Elevation Reliability:

Depth to Bedrock: Lot: 021 05 Well Depth: Concession:

Overburden/Bedrock: Concession Name: CON Easting NAD83: Pump Rate: Static Water Level: Northing NAD83:

Flowing (Y/N): Zone: UTM Reliability: Flow Rate: Clear/Cloudy:

PDF URL (Map): $https://d2khazk8e83rdv.cloudfront.net/moe_mapping/downloads/2Water/Wells_pdfs/714\1955.pdf$

Additional Detail(s) (Map)

2010/02/24 Well Completed Date: 2010 Year Completed: Depth (m): 12.8016

43.8976924364395 Latitude: -79.319159717461 Longitude: Path: 714\7141955.pdf

Bore Hole Information

Bore Hole ID: 1002952071 Elevation:

DP2BR: Elevrc: Spatial Status: Zone:

17 Code OB: East83: 634992.00 4861883.00 Code OB Desc: North83: Open Hole: Org CS: UTM83 Cluster Kind: UTMRC:

24-Feb-2010 00:00:00 UTMRC Desc: Date Completed: margin of error: 30 m - 100 m

Order No: 21101500436

Location Method: Remarks: Elevrc Desc:

Location Source Date:

Improvement Location Source: Improvement Location Method: Source Revision Comment: Supplier Comment:

Overburden and Bedrock

Materials Interval

1003152820 Formation ID:

Layer: Color:

BROWN General Color: Mat1: 05 Most Common Material: CLAY Mat2: 11 Mat2 Desc: **GRAVEL**

Mat3: Mat3 Desc:

12.0 Formation Top Depth:

Formation End Depth: 15.0 Formation End Depth UOM:

Overburden and Bedrock

Materials Interval

Formation ID: 1003152821

Layer: 5 2 Color: General Color: **GREY** Mat1: 28 SAND Most Common Material: Mat2: 11 Mat2 Desc: **GRAVEL** Mat3: 12 Mat3 Desc: **STONES** Formation Top Depth: 15.0 Formation End Depth: 18.0 Formation End Depth UOM: ft

Overburden and Bedrock

Materials Interval

Formation ID: 1003152817

Layer:

Color: 6

BROWN General Color: Mat1: 28 SAND Most Common Material: Mat2: 11 Mat2 Desc: **GRAVEL** Mat3: 01 Mat3 Desc: FILL Formation Top Depth: 0.0 Formation End Depth: 8.0

Overburden and Bedrock

Formation End Depth UOM:

Materials Interval

Formation ID: 1003152822

Layer: 6 Color: 2 General Color: **GREY** Mat1: 05 Most Common Material: CLAY Mat2: 28 Mat2 Desc: SAND Mat3: Mat3 Desc: LAYERED Formation Top Depth: 18.0 23.0 Formation End Depth: Formation End Depth UOM:

Overburden and Bedrock

Materials Interval

Formation ID: 1003152818

| Layer: 2 | 2 | Color: 2 | General Color: GREY | Mat1: 05 | Most Common Material: CLAY

Mat2: Mat2 Desc: Mat3: Mat3 Desc:

Formation Top Depth: 8.0 Formation End Depth: 10.0

Formation End Depth UOM:

Overburden and Bedrock

Materials Interval

Formation ID: 1003152819

Layer: 3 **Color:** 5

 General Color:
 YELLOW

 Mat1:
 05

 Most Common Material:
 CLAY

 Mat2:
 06

 Mat2 Desc:
 SILT

Mat3: Mat3 Desc:

Formation Top Depth: 10.0 Formation End Depth: 12.0 Formation End Depth UOM: ft

Overburden and Bedrock

Materials Interval

Formation ID: 1003152823

7 Layer: Color: General Color: **GREY** Mat1: 05 CLAY Most Common Material: 06 Mat2: Mat2 Desc: SILT Mat3: 81 SANDY Mat3 Desc: Formation Top Depth: 23.0 Formation End Depth: 42.0 Formation End Depth UOM: ft

Annular Space/Abandonment

Sealing Record

Plug ID: 1003152826

 Layer:
 2

 Plug From:
 35.0

 Plug To:
 42.0

 Plug Depth UOM:
 ft

Annular Space/Abandonment

Sealing Record

Plug ID: 1003152825

 Layer:
 1

 Plug From:
 0.0

 Plug To:
 35.0

 Plug Depth UOM:
 ft

Method of Construction & Well

<u>Use</u>

Method Construction ID: 1003152831

Method Construction Code:

Method Construction: Rotary (Convent.)

Other Method Construction:

Pipe Information

Pipe ID: 1003152816

Casing No: Comment:

Alt Name:

Construction Record - Casing

1003152828 Casing ID:

Layer: Material: 5

Open Hole or Material: **PLASTIC** Depth From: 0.0 Depth To: 37.0 Casing Diameter: 2.0 Casing Diameter UOM: inch Casing Depth UOM: ft

Construction Record - Screen

1003152829 Screen ID:

Layer: 10 Slot: Screen Top Depth: 37.0 Screen End Depth: 42.0 Screen Material: 5 Screen Depth UOM: ft inch Screen Diameter UOM: Screen Diameter: 2.5

Water Details

Water ID: 1003152827

Layer: Kind Code: Kind:

Water Found Depth:

ft Water Found Depth UOM:

Hole Diameter

Hole ID: 1003152824 Diameter: 6.125 Depth From: 0.0 Depth To: 42.0 Hole Depth UOM: ft Hole Diameter UOM: inch

35 1 of 7 SSE/0.0 205.8 / -15.04 TRANSPORT TRUCK

KENNEDY & MAJOR MCKENZIE, ABOVE HWY **#7 MOTOR VEHICLE (OPERATING FLUID)**

MARKHAM TOWN ON

Ref No: 23041

Site No:

Incident Dt: 8/2/1989 Year:

Incident Cause: TRUCK/TRAILER OVERTURN

Incident Event: Contaminant Code: Discharger Report: Material Group: Health/Env Conseq: Client Type: Sector Type: Agency Involved: Nearest Watercourse:

erisinfo.com | Environmental Risk Information Services

SPL

Map Key	Numbe Record		Elev/Diff (m)	Site	DB
Contaminan Contaminan Contam Lim Contaminan	t Limit 1: it Freq 1:			Site Address: Site District Office: Site Postal Code: Site Region:	
1: Environmen Nature of Im Receiving M Receiving E MOE Respo Dt MOE Arv MOE Report Dt Documen Incident Rea Site Name:	pact: ledium: lnv: nse: l on Scn: led Dt: nt Closed: ason:	LAND / WATER 8/2/1989 DAMAGE BY MOVING EQU	JIPMENT	Site Municipality: 27402 Site Lot: Site Conc: Northing: Easting: Site Geo Ref Accu: Site Map Datum: SAC Action Class: Source Type:	
Site County/l Site Geo Ref Incident Sun Contaminant	Meth: nmary:	TRAILER JACKNI	FES, 100 L.OF DIE	SEL FUEL TO SEWERS	
<u>35</u>	2 of 7	SSE/0.0	205.8 / -15.04	ANGUS GLEN DEVELOPMENT LTD. MAJ.MACKENZIE DR/KENNEDY RD. MARKHAM TOWN ON	CA
Certificate #: Application I Issue Date: Approval Tyl Status: Application I Client Name: Client Addre Client City: Client Postal Project Desc Contaminant Emission Co	Year: Type: ss: Code: cription:	7-0364-97- 97 5/7/1997 Municipal water Approved			
35	3 of 7	SSE/0.0	205.8 / -15.04	ANGUS GLEN DEVELOPMENT LTD. MAJ.MACKENZIE DR/KENNEDY RD. MARKHAM TOWN ON	CA
Certificate #: Application I Issue Date: Approval Tyl Status: Application I Client Name: Client Addre Client City: Client Postal Project Desc Contaminant Emission Co	Year: Type: : ss: Code: cription:	3-0472-97- 97 5/7/1997 Municipal sewage Approved			
35	4 of 7	SSE/0.0	205.8 / -15.04	MATTAMY (UNIONVILLE) INC. SE.MAJ.MACKENZIE DR/KENNEDY RD	CA

MARKHAM TOWN ON

Map Key	Number Records		Elev/Diff (m)	Site	DB
Certificate #: Application \\ Issue Date: Approval Typ Status: Application \\ Client Name: Client Addre. Client City: Client Postal Project Desc Contaminant Emission Co	Year: Type: ss: Code: cription:	7-0944-97- 97 9/15/1997 Municipal water Approved			
<u>35</u>	5 of 7	SSE/0.0	205.8 / -15.04	ANGUS GLEN DEVELOPMENT LTD. MAJOR MACKENZIE DR./KENNEDY RD MARKHAM TOWN ON	CA
Certificate #: Application Y Issue Date: Approval Typ Status: Application T Client Name: Client Addre: Client City: Client Postal Project Desc Contaminant	Year: Type: ss: Code: eription:	3-1319-96- 96 11/6/1996 Municipal sewage Approved			
Emission Co					
<u>35</u>	6 of 7	SSE/0.0	205.8/ -15.04	WINDMILLS GOLF CLUB LTD. KENNEDY ROAD, NORTH OF MAJOR MCKENZIE C/O BOX 426 UNIONVILLE ON L3R 5V1	GEN
Generator N SIC Code: SIC Descript Approval Ye PO Box No: Country:	tion: ears:	ON1185500 9651 GOLF COURSES 89		Status: Co Admin: Choice of Contact: Phone No Admin: Contam. Facility: MHSW Facility:	
<u>Detail(s)</u>					
Waste Class Waste Class		213 PETROLEUM DIST	TILLATES		
<u>35</u>	7 of 7	SSE/0.0	205.8 / -15.04	WINDMILLS GOLF CLUB LTD. 41-313 KENNEDY ROAD, NORTH OF MAJOR MCKENZIE C/O BOX 426 UNIONVILLE ON L3R 5V1	GEN
Generator N SIC Code: SIC Descript Approval Ye PO Box No: Country:	tion: ears:	ON1185500 9651 GOLF COURSES 92,93,94,95,96,97,98		Status: Co Admin: Choice of Contact: Phone No Admin: Contam. Facility: MHSW Facility:	

Number of Direction/ Elev/Diff Site DΒ Map Key Distance (m) (m)

Records

Detail(s)

Waste Class: 213

Waste Class Desc: PETROLEUM DISTILLATES

36 1 of 1 N/0.0 221.8 / 0.93 **ELGIN MILLS RD WWIS** UNIONVILLE ON

Well ID: 7040063

Construction Date:

Primary Water Use: **Domestic**

Sec. Water Use:

Final Well Status: Water Supply

Water Type:

Casing Material:

Audit No: Z56410 A050977 Tag:

Construction Method: Elevation (m): Elevation Reliability: Depth to Bedrock: Well Depth:

Overburden/Bedrock: Pump Rate: Static Water Level: Flowing (Y/N): Flow Rate: Clear/Cloudy:

Data Entry Status:

Data Src:

Date Received: 1/25/2007 Selected Flag: TRUE

Abandonment Rec:

5459 Contractor: Form Version: 3

Owner: Street Name: County:

Municipality: MARKHAM VILLAGE

ELGIN MILLS RD

YORK AND TORONTO

Site Info: Lot: Concession: Concession Name: Easting NAD83: Northing NAD83: Zone:

UTM Reliability:

https://d2khazk8e83rdv.cloudfront.net/moe_mapping/downloads/2Water/Wells_pdfs/704\7040063.pdf PDF URL (Map):

Additional Detail(s) (Map)

Well Completed Date: 2006/10/31 2006 Year Completed: Depth (m): 177

43.9159011276449 Latitude: -79.3230811175666 Longitude: Path: 704\7040063.pdf

Bore Hole Information

Bore Hole ID: 11762379 Flevation:

DP2BR: Spatial Status: Code OB: Code OB Desc: Open Hole: Cluster Kind:

31-Oct-2006 00:00:00 Date Completed:

Remarks: Elevrc Desc:

Location Source Date:

Improvement Location Source: Improvement Location Method: **Source Revision Comment:** Supplier Comment:

Elevrc: Zone:

17 634636.00 East83: North83: 4863899.00 UTM83 Org CS: UTMRC:

margin of error: 10 - 30 m UTMRC Desc:

Order No: 21101500436

Location Method: wwr

Overburden and Bedrock

Materials Interval

Formation ID: 933089349

Layer: Color: 2 **GREY** General Color: Mat1: 05 Most Common Material: CLAY Mat2: 12 **STONES** Mat2 Desc: Mat3: 06 Mat3 Desc: SILT Formation Top Depth: 39.0 128.0 Formation End Depth: Formation End Depth UOM:

Overburden and Bedrock

Materials Interval

Formation ID: 933089350

Layer: Color: 2 **GREY** General Color: 05 Mat1: Most Common Material: CLAY 12 Mat2: Mat2 Desc: **STONES** Mat3: 85 Mat3 Desc: SOFT Formation Top Depth: 128.0 Formation End Depth: 135.0 Formation End Depth UOM: m

Overburden and Bedrock

Materials Interval

Formation ID: 933089347

Layer: 2

Color: 6 General Color: **BROWN** Mat1: 05 Most Common Material: CLAY Mat2: Mat2 Desc: **STONES** Mat3: 06 SILT Mat3 Desc: Formation Top Depth: 5.0 Formation End Depth: 17.0 Formation End Depth UOM: m

Overburden and Bedrock

Materials Interval

Formation ID: 933089348

Layer: 3 Color: 6

General Color: BROWN

Mat1: 28

 Most Common Material:
 SAND

 Mat2:
 11

 Mat2 Desc:
 GRAVEL

 Mat3:
 77

Mat3 Desc: LOOSE

Formation Top Depth: 17.0
Formation End Depth: 39.0
Formation End Depth UOM: m

Overburden and Bedrock

Materials Interval

Formation ID: 933089346

 Layer:
 1

 Color:
 8

 General Color:
 BLACK

 Mat1:
 02

 Most Common Material:
 TOPSOIL

Mat2:

Mat2 Desc:

 Mat3:
 66

 Mat3 Desc:
 DENSE

 Formation Top Depth:
 0.0

 Formation End Depth:
 5.0

 Formation End Depth UOM:
 m

Overburden and Bedrock

Materials Interval

Formation ID: 933089352

Layer: 7 **Color:** 6

BROWN

Mat1:

Most Common Material:

GRAVEL

Mat2:

T7

Mat2 Desc:

LOOSE

Mat3:

08

Mat3 Desc:FINE SANDFormation Top Depth:160.0Formation End Depth:177.0Formation End Depth UOM:m

Overburden and Bedrock

Materials Interval

Formation ID: 933089351

Layer: 6 **Color:** 6

General Color: BROWN **Mat1:** 05

Most Common Material: CLAY Mat2: 12

 Mat2 Desc:
 STONES

 Mat3:
 06

 Mat3 Desc:
 SILT

 Formation Top Depth:
 135.0

 Formation End Depth:
 160.0

 Formation End Depth UOM:
 m

Annular Space/Abandonment

Sealing Record

 Plug ID:
 933312727

 Layer:
 1

 Plug From:
 0.0

 Plug To:
 2.0

Plug Depth UOM:

Method of Construction & Well

<u>Use</u>

Method Construction ID: 967040063

m

Method Construction Code: 4

Method Construction: Rotary (Air)

Other Method Construction:

Pipe Information

Pipe ID: 11770069

Casing No:

Comment: Alt Name:

Construction Record - Casing

Casing ID: 930894926

Layer: 1
Material: 1

 Open Hole or Material:
 STEEL

 Depth From:
 0.0

 Depth To:
 168.0

 Casing Diameter:
 6.0

 Casing Diameter UOM:
 cm

 Casing Depth UOM:
 m

Construction Record - Screen

Screen ID: 933422770

 Layer:
 1

 Slot:
 12

 Screen Top Depth:
 169.0

 Screen End Depth:
 175.0

 Screen Material:
 1

 Screen Depth UOM:
 m

Screen Diameter UOM: cm Screen Diameter: 6.0

Results of Well Yield Testing

 Pump Test ID:
 11776767

 Pump Set At:
 160.0

 Static Level:
 27.5

Final Level After Pumping: 133.39999389648438

Recommended Pump Depth: 160.0 **Pumping Rate:** 10.0

Flowing Rate:

Recommended Pump Rate: 8.0 **Levels UOM:** m

Rate UOM:
Water State After Test Code:
Water State After Test:
CLEAR
Pumping Test Method:
Pumping Duration HR:
1
Pumping Duration MIN:
0

Flowing:

Draw Down & Recovery

Pump Test Detail ID:11808195Test Type:Draw Down

Test Duration: 2

Test Level: 39.599998474121094

Test Level UOM: m

Draw Down & Recovery

Pump Test Detail ID:11808197Test Type:Draw Down

Test Duration:

Test Level: 46.20000076293945

Test Level UOM: m

Draw Down & Recovery

Pump Test Detail ID: 11808200
Test Type: Draw Down

Test Duration: 15

Test Level: 73.19999694824219

Test Level UOM: m

Draw Down & Recovery

Pump Test Detail ID:11808201Test Type:Draw Down

Test Duration: 20

Test Level: 82.19999694824219

Test Level UOM: m

Draw Down & Recovery

Pump Test Detail ID:11808204Test Type:Draw Down

Test Duration: 40

Test Level: 115.5999984741211

Test Level UOM:

Draw Down & Recovery

 Pump Test Detail ID:
 11808199

 Test Type:
 Draw Down

 Test Duration:
 10

 Test Level:
 62.5

 Test Level UOM:
 m

Draw Down & Recovery

 Pump Test Detail ID:
 11808203

 Test Type:
 Draw Down

 Test Duration:
 30

 Test Level:
 100.0

 Test Level UOM:
 m

Draw Down & Recovery

Pump Test Detail ID:11808202Test Type:Draw DownTest Duration:25

Test Level: 91.4000015258789

Test Level UOM: m

Draw Down & Recovery

Pump Test Detail ID: 11808206
Test Type: Draw Down

Test Duration: 60

Test Level: 133.39999389648438

Test Level UOM: m

Draw Down & Recovery

Pump Test Detail ID:11808198Test Type:Draw Down

Test Duration: 5

Test Level: 49.20000076293945

Test Level UOM: m

Draw Down & Recovery

Pump Test Detail ID:11808194Test Type:Draw Down

Test Duration:

Test Level: 35.400001525878906

Test Level UOM: m

Draw Down & Recovery

Pump Test Detail ID:11808196Test Type:Draw Down

Test Duration: 3

Test Level: 42.900001525878906

Test Level UOM: m

Draw Down & Recovery

Pump Test Detail ID:11808205Test Type:Draw Down

Test Duration: 50

Test Level: 126.19999694824219

Test Level UOM: m

Water Details

Water ID: 934083528

Layer: 1
Kind Code: 1

Kind: FRESH
Water Found Depth: 125.0
Water Found Depth UOM: m

Hole Diameter

 Hole ID:
 11848549

 Diameter:
 6.0

 Depth From:
 0.0

 Depth To:
 175.0

 Hole Depth UOM:
 m

 Hole Diameter UOM:
 cm

37 1 of 2 SSE/0.0 207.3 / -13.56 lot 20 con 5 **WWIS** ON

Well ID: 6925330 Data Entry Status:

Construction Date: Data Src: Primary Water Use: Date Received:

4/10/2000 Sec. Water Use: Selected Flag: TRUE Final Well Status: Abandoned-Other Abandonment Rec:

Water Type: 5019 Contractor:

Casing Material: Form Version: 1 Audit No: 212825 Owner:

Tag: Street Name:

Construction County: YORK AND TORONTO Method:

MARKHAM TOWN (MARKHAM TWP) Elevation (m): Municipality: Elevation Reliability: Site Info:

Depth to Bedrock: Lot: 020 Well Depth: Concession: 05 Overburden/Bedrock: CON Concession Name:

Pump Rate: Easting NAD83: Static Water Level: Northing NAD83:

Flowing (Y/N): Zone: Flow Rate: UTM Reliability:

Clear/Cloudy:

PDF URL (Map): $https://d2khazk8e83rdv.cloudfront.net/moe_mapping/downloads/2Water/Wells_pdfs/692\ \ 6925330.pdf$

Additional Detail(s) (Map)

Well Completed Date: 1999/11/23 Year Completed: 1999

Depth (m):

Latitude: 43.8976423332804 Longitude: -79.3182023807887 Path: 692\6925330.pdf

Bore Hole Information

Bore Hole ID: 10515608 Elevation: DP2BR: Elevrc:

Spatial Status: 17 Zone: Code OB: 635069.00 East83: 4861879.00 Code OB Desc: North83: Open Hole: Org CS:

Cluster Kind: UTMRC:

Date Completed: 23-Nov-1999 00:00:00 UTMRC Desc: margin of error: 3 - 10 m Remarks: Location Method: gps

Order No: 21101500436

Elevrc Desc:

Location Source Date:

Improvement Location Source: Improvement Location Method: Source Revision Comment:

Supplier Comment:

Method of Construction & Well

<u>Use</u>

Method Construction ID: 966925330

Method Construction Code:

Method Construction: Not Known

Other Method Construction:

Pipe Information

 Pipe ID:
 11064178

 Casing No:
 1

Comment: Alt Name:

37 2 of 2 SSE/0.0 207.3 / -13.56 lot 20 con 5 ON WWIS

Well ID: 6925331 Data Entry Status:

Construction Date: Data Src: 1
Primary Water Use: Date Received: 4/10/2000
Sec. Water Use: Selected Flag: TRUE

Final Well Status: Abandoned-Other Abandonment Rec:
Water Type: Contractor: 5019
Casing Material: Form Version: 1

Casing Material:

Audit No:

Tag:

Form Version:

Owner:

Street Name:

Construction County: YORK AND TORONTO Method:

Elevation (m): Municipality: MARKHAM TOWN (MARKHAM TWP)

Elevation Reliability: Site Info:
Depth to Bedrock: Lot: 020

Well Depth:Concession:05Overburden/Bedrock:Concession Name:CON

Pump Rate:Easting NAD83:Static Water Level:Northing NAD83:Flowing (Y/N):Zone:Flow Rate:UTM Reliability:Clear/Cloudy:

PDF URL (Map): https://d2khazk8e83rdv.cloudfront.net/moe_mapping/downloads/2Water/Wells_pdfs/692\6925331.pdf

Additional Detail(s) (Map)

Well Completed Date: 1999/11/23 Year Completed: 1999

Depth (m):

 Latitude:
 43.8976423332804

 Longitude:
 -79.3182023807887

 Path:
 692\6925331.pdf

Bore Hole Information

Supplier Comment:

121

Bore Hole ID: 10515609 Elevation:
DP2BR: Elevro:

 DP2BR.
 Elevic.

 Spatial Status:
 Zone:
 17

 Code OB:
 East83:
 635069.00

 Code OB Desc:
 North83:
 4861879.00

Open Hole: Org CS: Cluster Kind: UTMRC:

 Date Completed:
 23-Nov-1999 00:00:00
 UTMRC Desc:
 margin of error: 3 - 10 m

Remarks: Location Method: gps

Elevrc Desc: Location Source Date:

Improvement Location Source:
Improvement Location Method:
Source Revision Comment:

erisinfo.com | Environmental Risk Information Services

Method of Construction & Well

<u>Use</u>

Method Construction ID: 966925331

Method Construction Code: 0

Method Construction: Not Known

Other Method Construction:

Pipe Information

Pipe ID: 11064179

Casing No: Comment:

Alt Name:

38 1 of 1 NNW/0.0 218.8 / -2.07 lot 26 con 5 ON WWIS

Well ID: 6922426 Data Entry Status:

Construction Date: Data Src:

Primary Water Use:Date Received:11/18/1993Sec. Water Use:Selected Flag:TRUE

Final Well Status: Abandoned-Supply Abandonment Rec:

 Water Type:
 Contractor:
 5459

 Casing Material:
 Form Version:
 1

 Audit No:
 58256
 Owner:

Tag: Street Name:

Construction County: YORK AND TORONTO

 Method:
 Municipality:
 MARKHAM TOWN (MARKHAM TWP)

 Elevation Reliability:
 Site Info:

Depth to Bedrock: Lot: 026
Well Depth: Concession: 05

Well Depth:Concession:05Overburden/Bedrock:Concession Name:CONPump Rate:Easting NAD83:

Static Water Level:

Northing NAD83:
Flowing (Y/N):

Flow Rate:

UTM Reliability:
Clear/Cloudy:

•

PDF URL (Map): https://d2khazk8e83rdv.cloudfront.net/moe_mapping/downloads/2Water/Wells_pdfs/692\6922426.pdf

Additional Detail(s) (Map)

Well Completed Date: 1993/10/13 Year Completed: 1993

 Depth (m):

 Latitude:
 43.9156529994682

 Longitude:
 -79.3251929847007

 Path:
 692\6922426.pdf

Bore Hole Information

Bore Hole ID: 10512731 Elevation: DP2BR: Elevro:

 Spatial Status:
 Zone:
 17

 Code OB:
 East83:
 634467.00

 Code OB Desc:
 North83:
 4863868.00

 Open Hole:
 Org CS:
 N83

Cluster Kind: UTMRC: 4

Date Completed: 13-Oct-1993 00:00:00 UTMRC Desc: margin of error : 30 m - 100 m

Location Method:

Remarks:

Elevrc Desc:

Location Source Date:

Improvement Location Source: Improvement Location Method: Source Revision Comment:

Supplier Comment:

Annular Space/Abandonment

Sealing Record

933214995 Plug ID:

Layer: Plug From: 0.0 Plug To: 2.0 Plug Depth UOM: ft

Annular Space/Abandonment

Sealing Record

933214997 Plug ID:

Layer: Plug From: 9.0 12.0 Plug To: Plug Depth UOM:

Annular Space/Abandonment

Sealing Record

Plug ID: 933214996

Layer: 2.0 Plug From: Plug To: 9.0 Plug Depth UOM: ft

Method of Construction & Well

<u>Use</u>

Method Construction ID: 966922426

Method Construction Code:

Method Construction: Not Known

Other Method Construction:

Pipe Information

11061301 Pipe ID:

7136856

Casing No: Comment:

1 of 1

Alt Name:

39

MARKHAM ON

Data Entry Status:

MAJOR MAKENZIE 16TH AVE. lot 20 con 6

Well ID: Construction Date: Data Src:

Primary Water Use: Date Received: 12/29/2009 Sec. Water Use: Selected Flag: TRUE

207.7/ -13.12

Final Well Status: Abandoned-Other Abandonment Rec: Yes Water Type: Contractor: 5459 Casing Material: Form Version: 4

Audit No: Z75633 Owner:

erisinfo.com | Environmental Risk Information Services

SSE/0.0

Order No: 21101500436

WWIS

A061041 MAJOR MAKENZIE 16TH AVE. Tag: Street Name:

Construction County: YORK AND TORONTO Method:

MARKHAM TOWN (MARKHAM TWP) Elevation (m): Municipality: Elevation Reliability: Site Info:

020 Depth to Bedrock: Lot: Well Depth: Concession: 06 Overburden/Bedrock: Concession Name: CON

Pump Rate: Easting NAD83: Static Water Level: Northing NAD83: Flowing (Y/N): Zone: Flow Rate: UTM Reliability: Clear/Cloudy:

PDF URL (Map): https://d2khazk8e83rdv.cloudfront.net/moe_mapping/downloads/2Water/Wells_pdfs/713\7136856.pdf

Additional Detail(s) (Map)

Well Completed Date: 2009/11/28 Year Completed: 2009

Depth (m):

Latitude: 43.8975235037885 Longitude: -79.3180812140513 713\7136856.pdf Path:

Bore Hole Information

Bore Hole ID: 1002912510 Elevation: DP2BR: Elevrc:

Spatial Status: Zone: 635079.00 Code OB: East83: 4861866.00 Code OB Desc: North83: Open Hole: Org CS: UTM83 Cluster Kind: **UTMRC:**

margin of error: 10 - 30 m Date Completed: 28-Nov-2009 00:00:00 UTMRC Desc:

Order No: 21101500436

Remarks: Location Method: wwr Elevrc Desc:

Location Source Date: Improvement Location Source:

Improvement Location Method: Source Revision Comment: Supplier Comment:

Overburden and Bedrock **Materials Interval**

Formation ID: 1002919660

Layer:

Color: General Color:

Mat1:

Most Common Material:

Mat2: Mat2 Desc: Mat3: Mat3 Desc:

Formation Top Depth: 0.0

Formation End Depth:

Formation End Depth UOM: m

Annular Space/Abandonment

Sealing Record

Plug ID: 1002919662

Layer: Plug From: 18.0 Plug To: 6.0 Plug Depth UOM: m

Annular Space/Abandonment

Sealing Record

1002919664 Plug ID:

Layer: 4.0 Plug From: Plug To: 0.0 Plug Depth UOM:

Annular Space/Abandonment

Sealing Record

Plug ID: 1002919663

Layer: 2 Plug From: 6.0 Plug To: 4.0 Plug Depth UOM: m

Method of Construction & Well

<u>Use</u>

1002919668 **Method Construction ID:**

Method Construction Code: Method Construction: Other Method Construction:

Pipe Information

Pipe ID: 1002919659

Casing No:

Comment: Alt Name:

Construction Record - Casing

Casing ID: 1002919666

Layer: Material:

Open Hole or Material:

Depth From: Depth To:

2.0 Casing Diameter: Casing Diameter UOM: cm Casing Depth UOM:

Construction Record - Screen

Screen ID: 1002919667

Layer: Slot:

Screen Top Depth: Screen End Depth: Screen Material:

Screen Depth UOM:

Number of Direction/ Elev/Diff Site DΒ Map Key Distance (m) (m)

Records

Screen Diameter UOM: Screen Diameter:

Water Details

Water ID: 1002919665

Layer:

Kind Code: Kind:

Water Found Depth: Water Found Depth UOM: m

Hole Diameter

Hole ID: 1002919661

Diameter:

Depth From:

18.0 Depth To: Hole Depth UOM: m Hole Diameter UOM: cm

> 40 1 of 1 SSE/0.0 207.7/ -13.12 MAJOR MACKENZIE lot 20 con 6 **WWIS** MARKHAM ON

Well ID: 7206235 Data Entry Status:

Construction Date: Data Src:

Not Used 8/15/2013 Date Received: Primary Water Use: Sec. Water Use: Selected Flag: TRUE

Final Well Status: Abandoned-Other Abandonment Rec: Yes Water Type: Contractor: 5459

Casing Material: Form Version: Z168251

Audit No: Owner: Street Name: MAJOR MACKENZIE Tag:

Construction YORK AND TORONTO County: Method:

Elevation (m): Municipality: MARKHAM TOWN (MARKHAM TWP) Elevation Reliability: Site Info:

Depth to Bedrock: Lot: 020

Well Depth: Concession: 06 Overburden/Bedrock: CON Concession Name: Pump Rate: Easting NAD83:

Static Water Level: Northing NAD83:

Flowing (Y/N): Zone:

Flow Rate: UTM Reliability: Clear/Cloudy:

PDF URL (Map): https://d2khazk8e83rdv.cloudfront.net/moe_mapping/downloads/2Water/Wells_pdfs/720\7206235.pdf

Order No: 21101500436

Additional Detail(s) (Map)

Well Completed Date: 2013/07/16 Year Completed: 2013

Depth (m):

Latitude: 43.8975233205541 Longitude: -79.3180687679824 Path: 720\7206235.pdf

Bore Hole Information

1004511612 Bore Hole ID: Elevation: DP2BR: Elevrc:

Zone:

East83:

North83:

Org CS:

UTMRC:

UTMRC Desc:

Location Method:

17

635080.00

UTM83

wwr

4861866.00

margin of error: 30 m - 100 m

Spatial Status: Code OB: Code OB Desc: Open Hole: Cluster Kind:

16-Jul-2013 00:00:00 Date Completed:

Remarks: Elevrc Desc:

Location Source Date:

Improvement Location Source: Improvement Location Method: Source Revision Comment: Supplier Comment:

Annular Space/Abandonment

Sealing Record

1004985326 Plug ID:

Layer: Plug From: 0.0 Plug To: Plug Depth UOM: ft

Annular Space/Abandonment

Sealing Record

Plug ID: 1004985327 Layer: 2 Plug From: 19.0 0.0 Plug To:

Plug Depth UOM: ft

Annular Space/Abandonment

Sealing Record

Plug ID: 1004985328

Layer: 3 Plug From: 20.0 19.0 Plug To: Plug Depth UOM: ft

Method of Construction & Well

Use

Method Construction ID: 1004985325

Method Construction Code: Method Construction: Other Method Construction:

Pipe Information

Pipe ID: 1004985318

Casing No:

Comment: Alt Name:

Construction Record - Casing

Casing ID: 1004985322

Layer: Material:

Open Hole or Material:

Depth From:
Depth To:
Casing Diameter:
Casing Diameter IIO

Casing Diameter UOM: inch Casing Depth UOM: ft

Construction Record - Screen

Screen ID: 1004985323

ft

inch

Layer: Slot:

Screen Top Depth: Screen End Depth: Screen Material: Screen Depth UOM: Screen Diameter UOM:

Water Details

Screen Diameter:

Water ID: 1004985321

Layer: Kind Code: Kind:

Water Found Depth:

Water Found Depth UOM: ft

Hole Diameter

 Hole ID:
 1004985320

 Diameter:
 6.0

 Depth From:
 20.0

 Depth To:
 0.0

 Hole Depth UOM:
 ft

 Hole Diameter UOM:
 inch

41 1 of 1 S/0.0 202.6 / -18.26 lot 20 con 5 ON WWIS

Well ID: 6915314

Construction Date:
Primary Water Use: Domestic

Sec. Water Use: 0
Final Well Status: Water Supply

Final Well Status: Water Water Type:
Casing Material:

Audit No:
Tag:
Construction
Method:
Elevation (m):
Elevation Reliability:

Depth to Bedrock:

Well Depth:
Overburden/Bedrock:

Pump Rate: Static Water Level: Flowing (Y/N): Flow Rate: Clear/Cloudy: Data Entry Status: Data Src:

Date Received: 2/1/1980 Selected Flag: TRUE

Abandonment Rec:
Contractor: 1350
Form Version: 1

Owner: Street Name:

County: YORK AND TORONTO

Municipality: Site Info:

 Lot:
 020

 Concession:
 05

 Concession Name:
 CON

Easting NAD83: Northing NAD83: Zone: UTM Reliability: MARKHAM TOWN (MARKHAM TWP)

PDF URL (Map):

Additional Detail(s) (Map)

 Well Completed Date:
 1979/11/01

 Year Completed:
 1979

 Depth (m):
 24.384

 Latitude:
 43.8971629391534

 Longitude:
 -79.319888067471

Path:

Bore Hole Information

Bore Hole ID: 10505879

DP2BR: Spatial Status: Code OB: Code OB Desc: Open Hole:

Cluster Kind:
Date Completed: 01-Nov-1979 00:00:00

Remarks: Elevrc Desc:

Location Source Date:

Improvement Location Source: Improvement Location Method: Source Revision Comment: Supplier Comment:

Overburden and Bedrock

Materials Interval

Formation ID: 932774722

 Layer:
 1

 Color:
 2

 General Color:
 GREY

 Mat1:
 05

 Most Common Material:
 CLAY

Mat2: Mat2 Desc: Mat3: Mat3 Desc:

Formation Top Depth: 0.0 Formation End Depth: 18.0 Formation End Depth UOM: ft

Overburden and Bedrock

Materials Interval

 Formation ID:
 932774724

 Layer:
 3

| Color: | 2 | GREY | Mat1: | 11 | Most Common Material: | GRAVEL | Mat2: | 14 |

Mat2 Desc: HARDPAN

Mat3: Mat3 Desc:

Formation Top Depth: 65.0
Formation End Depth: 80.0
Formation End Depth UOM: ft

Elevation: Elevrc:

Zone: 17 **East83:** 634934.70 **North83:** 4861823.00

Org CS:

UTMRC: 4

UTMRC Desc: margin of error : 30 m - 100 m

Location Method: p-

Overburden and Bedrock

Materials Interval

Formation ID: 932774723

2 Layer: Color: 2 General Color: **GREY** Mat1: 06 Most Common Material: SILT 05 Mat2: Mat2 Desc: CLAY Mat3: 12 Mat3 Desc: **STONES** Formation Top Depth: 18.0 Formation End Depth: 65.0 Formation End Depth UOM: ft

Method of Construction & Well

<u>Use</u>

Method Construction ID: 966915314

Method Construction Code: 1

Method Construction: Cable Tool

Other Method Construction:

Pipe Information

Pipe ID: 11054449

Casing No: Comment: Alt Name:

Construction Record - Casing

Casing ID: 930819021

Layer: 1
Material: 1
Open Hole or Material: STEEL

Depth From:

Depth To:65.0Casing Diameter:6.0Casing Diameter UOM:inchCasing Depth UOM:ft

Construction Record - Casing

Casing ID: 930819022

Layer: 2 Material: 4

Open Hole or Material: OPEN HOLE

Depth From:

Depth To: 80.0
Casing Diameter:
Casing Diameter UOM: inch

Casing Depth UOM:

Results of Well Yield Testing

Pump Test ID: 996915314

Pump Set At:

• •	Number of Records	Direction/ Distance (m)	Elev/Diff (m)	Site		DB
Static Level: Final Level After Recommended Pumping Rate: Flowing Rate: Recommended Levels UOM: Rate UOM: Water State After Pumping Test M Pumping Durati Pumping Durati Flowing:	Pump Depth: Pump Rate: er Test Code: er Test: Method: ion HR:	5.0 35.0 40.0 10.0 10.0 ft GPM 2 CLOUDY 2 2				
Draw Down & R	ecovery					
Pump Test Deta Test Type: Test Duration: Test Level: Test Level UOM		934359356 Recovery 15 5.0 ft				
Water Details						
Water ID: Layer: Kind Code: Kind: Water Found De Water Found De		933998506 1 1 FRESH 65.0 ft				
42	1 of 1	S/0.0	205.3 / -15.53	lot 20 con 5 ON		wwis
Well ID: Construction D Primary Water Sec. Water Use Final Well State Water Type: Casing Materia Audit No: Tag: Construction Method: Elevation (m): Elevation Relia Depth to Bedro Well Depth: Overburden/Be Pump Rate: Static Water Le Flowing (Y/N): Flow Rate: Clear/Cloudy:	Use: Domes: us: Wate I: 1954 bility: edrock:	estic er Supply		Data Entry Status: Data Src: Date Received: Selected Flag: Abandonment Rec: Contractor: Form Version: Owner: Street Name: County: Municipality: Site Info: Lot: Concession: Concession Name: Easting NAD83: Northing NAD83: Zone: UTM Reliability:	1 3/9/1999 TRUE 5459 1 YORK AND TORONTO MARKHAM TOWN (MARKHAM TWE) 020 05 CON	P)
PDF URL (Map):	:	https://d2khazk8e83	Brdv.cloudfront.net	/moe_mapping/downloads	/2Water/Wells_pdfs/692\6924816.pdf	
Additional Detai	il(s) (Map)					

Order No: 21101500436

Well Completed Date: 1999/02/15

 Year Completed:
 1999

 Depth (m):
 53.34

 Latitude:
 43.8971573925472

 Longitude:
 -79.3195109535611

 Path:
 692\6924816.pdf

Bore Hole Information

Bore Hole ID: 10515094

DP2BR:
Spatial Status:
Code OB:
Code OB Desc:
Open Hole:
Cluster Kind:

Date Completed: 15-Feb-1999 00:00:00 **Remarks:**

Elevrc Desc:

Location Source Date:

Improvement Location Source: Improvement Location Method: Source Revision Comment:

Supplier Comment:

Overburden and Bedrock

Materials Interval

Formation ID: 932825357

 Layer:
 7

 Color:
 2

 General Color:
 GREY

 Mat1:
 17

 Most Common Material:
 SHALE

Mat2: Mat2 Desc: Mat3: Mat3 Desc:

Formation Top Depth: 140.0 Formation End Depth: 175.0 Formation End Depth UOM: ft

Overburden and Bedrock

Materials Interval

Formation ID: 932825355

 Layer:
 5

 Color:
 4

 General Color:
 GREEN

 Mat1:
 05

Most Common Material: Mat2:

Mat2 Desc: Mat3: Mat3 Desc:

Formation Top Depth: 99.0 Formation End Depth: 116.0 Formation End Depth UOM: ft

Overburden and Bedrock

Materials Interval

Formation ID: 932825356

Elevation: Elevrc:

Zone: 17

East83: 634965.00 **North83**: 4861823.00

Org CS:

UTMRC: 2

UTMRC Desc: margin of error: 3 - 10 m

Location Method: gps

CLAY

 Layer:
 6

 Color:
 2

 General Color:
 GREY

 Mat1:
 05

 Most Common Material:
 CLAY

Mat2: Mat2 Desc: Mat3: Mat3 Desc:

Formation Top Depth: 116.0 Formation End Depth: 140.0 Formation End Depth UOM: ft

Overburden and Bedrock

Materials Interval

Formation ID: 932825351

Layer: 1 Color: 6

General Color: BROWN Mat1: 05
Most Common Material: CLAY

Mat2: Mat2 Desc: Mat3: Mat3 Desc:

Formation Top Depth: 0.0 Formation End Depth: 20.0 Formation End Depth UOM: ft

Overburden and Bedrock

Materials Interval

Formation ID: 932825354

 Layer:
 4

 Color:
 2

 General Color:
 GREY

 Mat1:
 05

 Most Common Material:
 CLAY

 Mat2:
 06

SILT

Mat2 Desc: Mat3: Mat3 Desc:

Formation Top Depth: 98.0 Formation End Depth: 99.0 Formation End Depth UOM: ft

Overburden and Bedrock

Materials Interval

Formation ID: 932825353

 Layer:
 3

 Color:
 2

 General Color:
 GREY

 Mat1:
 05

 Most Common Material:
 CLAY

Mat2: Mat2 Desc: Mat3: Mat3 Desc:

Formation Top Depth: 48.0 Formation End Depth: 98.0 Formation End Depth UOM: ft

Overburden and Bedrock

Materials Interval

Formation ID: 932825352

 Layer:
 2

 Color:
 2

 General Color:
 GREY

 Mat1:
 05

 Most Common Material:
 CLAY

 Mat2:
 12

 Mat2 Desc:
 STONES

Mat3: Mat3 Desc:

Formation Top Depth: 20.0 Formation End Depth: 48.0 Formation End Depth UOM: ft

Annular Space/Abandonment

Sealing Record

Plug ID: 933218175

 Layer:
 1

 Plug From:
 0.0

 Plug To:
 20.0

 Plug Depth UOM:
 ft

Method of Construction & Well

<u>Use</u>

Method Construction ID: 966924816

Method Construction Code:

Method Construction: Cable Tool

Other Method Construction:

Pipe Information

Pipe ID: 11063664

Casing No:

Comment: Alt Name:

Construction Record - Casing

Casing ID: 930829417

Layer: 1
Material: 1
Open Hole or Material: STEEL

Depth From:

Depth To: 147.0
Casing Diameter: 6.0
Casing Diameter UOM: inch
Casing Depth UOM: ft

Construction Record - Casing

Casing ID: 930829418

Layer: 2
Material: 4

Open Hole or Material: OPEN HOLE

Depth From:

Depth To: 175.0
Casing Diameter: 6.0
Casing Diameter UOM: inch
Casing Depth UOM: ft

Results of Well Yield Testing

Pump Test ID: 996924816

Pump Set At:

Static Level:12.0Final Level After Pumping:160.0Recommended Pump Depth:160.0Pumping Rate:2.0

Flowing Rate:

Recommended Pump Rate:

Levels UOM: ft
Rate UOM: GPM
Water State After Test Code: 1
Water State After Test: CLEAR
Pumping Test Method: 2
Pumping Duration HR: 5
Pumping Duration MIN: 30
Flowing: No

Draw Down & Recovery

 Pump Test Detail ID:
 934365147

 Test Type:
 Draw Down

 Test Duration:
 15

 Test Level:
 100.0

 Test Level UOM:
 ft

Draw Down & Recovery

 Pump Test Detail ID:
 935151685

 Test Type:
 Draw Down

 Test Duration:
 60

 Test Level:
 160.0

 Test Level UOM:
 ft

Draw Down & Recovery

 Pump Test Detail ID:
 934888021

 Test Type:
 Draw Down

 Test Duration:
 45

 Test Level:
 160.0

 Test Level UOM:
 ft

Draw Down & Recovery

 Pump Test Detail ID:
 934631399

 Test Type:
 Draw Down

 Test Duration:
 30

 Test Level:
 160.0

 Test Level UOM:
 ft

Water Details

Water ID: 934007012

Layer: 1
Kind Code: 1

Number of Direction/ Elev/Diff Site DΒ Map Key

FRESH

Water Found Depth: 146.0 Water Found Depth UOM: ft

Kind:

Records

N/0.0 219.6 / -1.25 lot 26 con 6 43 1 of 1 **WWIS** ON

6903836 Well ID: Data Entry Status:

Distance (m)

Construction Date: Data Src:

Primary Water Use: Domestic Date Received: 8/20/1963 Sec. Water Use: Selected Flag: TRUE 0

(m)

Final Well Status: Water Supply Abandonment Rec:

Water Type: Contractor: 5420 Casing Material: Form Version: 1 Audit No:

Owner: Tag: Street Name:

Construction YORK AND TORONTO County: Method:

Elevation (m): Municipality: MARKHAM TOWN (MARKHAM TWP) Elevation Reliability: Site Info:

Depth to Bedrock: 026 Lot: Well Depth: Concession: 06

Overburden/Bedrock: Concession Name: CON Pump Rate: Easting NAD83:

Static Water Level: Northing NAD83: Flowing (Y/N): Zone:

Flow Rate: UTM Reliability: Clear/Cloudy:

 $https://d2khazk8e83rdv.cloudfront.net/moe_mapping/downloads/2Water/Wells_pdfs/690\ \ 6903836.pdf$ PDF URL (Map):

Additional Detail(s) (Map)

Well Completed Date: 1963/07/03 Year Completed: 1963 Depth (m): 11.2776

43.916379632755 Latitude: Longitude: -79.323171053817 Path: 690\6903836.pdf

Bore Hole Information

Bore Hole ID: 10494563 Elevation: DP2BR: Elevrc:

Spatial Status: Zone: 17 Code OB: East83: 634627.70 Code OB Desc: North83: 4863952.00

Open Hole: Org CS:

Cluster Kind: UTMRC: 03-Jul-1963 00:00:00 UTMRC Desc:

margin of error: 100 m - 300 m Date Completed: Remarks: Location Method: р5

Order No: 21101500436

Elevrc Desc:

Location Source Date: Improvement Location Source: Improvement Location Method:

Overburden and Bedrock **Materials Interval**

Source Revision Comment: Supplier Comment:

932721562 Formation ID:

Layer: 2 **Color**: 5

General Color: YELLOW
Mat1: 05
Most Common Material: CLAY

Mat2: Mat2 Desc: Mat3: Mat3 Desc:

Formation Top Depth: 1.0
Formation End Depth: 10.0
Formation End Depth UOM: ft

Overburden and Bedrock

Materials Interval

Formation ID: 932721561

Layer: 1 Color:

General Color:

Mat1: 02
Most Common Material: TOPSOIL

Mat2: Mat2 Desc: Mat3: Mat3 Desc:

Formation Top Depth: 0.0 Formation End Depth: 1.0 Formation End Depth UOM: ft

Overburden and Bedrock

Materials Interval

Formation ID: 932721563

Layer: 3

Color:

General Color:

Mat1: 08

Most Common Material: FINE SAND

Mat2: Mat2 Desc: Mat3: Mat3 Desc:

Formation Top Depth: 10.0 Formation End Depth: 25.0 Formation End Depth UOM: ft

Overburden and Bedrock

Materials Interval

Formation ID: 932721564

Layer: 4

Color:

General Color:

Mat1: 11

Most Common Material: GRAVEL

Mat2: Mat2 Desc: Mat3: Mat3 Desc:

Formation Top Depth: 25.0 Formation End Depth: 37.0 Formation End Depth UOM: ft

Method of Construction & Well

Method Construction ID: 966903836 **Method Construction Code:** Method Construction: Boring

Other Method Construction:

Pipe Information

Pipe ID: 11043133 Casing No: Comment:

Alt Name:

Construction Record - Casing

930806815 Casing ID: Layer:

Material: 3

CONCRETE Open Hole or Material:

Depth From:

37.0 Depth To: Casing Diameter: 34.0 Casing Diameter UOM: inch Casing Depth UOM: ft

Results of Well Yield Testing

996903836 Pump Test ID:

25.0

Pump Set At: Static Level:

Final Level After Pumping: Recommended Pump Depth: 35.0 Pumping Rate: 5.0 Flowing Rate: Recommended Pump Rate: 5.0

Levels UOM: ft Rate UOM: **GPM** Water State After Test Code: Water State After Test: **CLEAR**

Pumping Test Method: **Pumping Duration HR:** Pumping Duration MIN:

Flowing: No

Water Details

Water ID: 933987481 Layer: Kind Code: **FRESH** Kind: Water Found Depth: 25.0

Water Found Depth UOM: ft

> 1 of 2 SSE/0.0 207.4 / -13.47 Enbridge Gas Distribution

9990 Kennedy Rd., Unit #1

Markham ON

Ref No: 2008-9CLV8M Discharger Report:

44

SPL

Direction/ Elev/Diff Site DΒ Map Key Number of Records Distance (m) (m)

Site No: Material Group: Incident Dt: 2013/10/18 Health/Env Conseq:

Year: Client Type:

Incident Cause: Leak/Break Sector Type: Pipeline/Components Incident Event: Agency Involved:

Contaminant Code: Nearest Watercourse: 35

Contaminant Name: NATURAL GAS (METHANE) Site Address: 9990 Kennedy Rd., Unit #1

Contaminant Limit 1: Site District Office: Contam Limit Freg 1: Site Postal Code: Contaminant UN No Site Region:

1:

Environment Impact: Confirmed Site Municipality: Markham Air Pollution Nature of Impact: Site Lot:

Site Conc: Receiving Medium: Receiving Env: Northing: Not MOE mandate MOE Response: Easting:

Dt MOE Arvl on Scn:

Site Geo Ref Accu: MOE Reported Dt: 2013/10/18 Site Map Datum:

2013/11/01 TSSA - Fuel Safety Branch - Hydrocarbon Fuel **Dt Document Closed:** SAC Action Class:

Release/Spill Incident Reason: Operator/Human Error Source Type:

Site Name: Commercial (New Development)<UNOFFICIAL>

Site County/District: Site Geo Ref Meth:

Incident Summary: TSSA FSB: 1" plastic service line strike to atm.

Contaminant Qty: 0 other - see incident description

2 of 2 SSE/0.0 207.4 / -13.47 PIPELINE HIT - 1" 44 **PINC**

9990 KENNEDY RD, UNIT#1,,MARKHAM,ON,L6C

0M4,CA ON

Incident Id: Pipe Material: Incident No: 1265854 Fuel Category: Incident Reported Dt: Health Impact: 10/21/2013

FS-Pipeline Incident Environment Impact: Type: Status Code: Property Damage: Pipeline Damage Reason Est Tank Status: Service Interrupt:

Task No: Enforce Policy: Spills Action Centre: Public Relation: Pipeline System: Fuel Type: Fuel Occurrence Tp: PSIG: Date of Occurrence: Attribute Category: Occurrence Start Dt: Regulator Location:

Depth: Method Details:

Customer Acct Name: PIPELINE HIT - 1"

Incident Address: 9990 KENNEDY RD, UNIT#1,,MARKHAM,ON,L6C 0M4,CA

Operation Type: Pipeline Type: Regulator Type: Summary: Reported By: Affiliation: Occurrence Desc:

Damage Reason:

Notes:

1 of 1 S/0.0 206.5 / -14.37 45 MAPLE LEAF CARTAGE

4495 MAJOR MACKENZIE RD. E. & KENNEDY

TRANSPORT TRUCK (CARGO)

SPL

Map Key Numbe Record		Direction/ Distance (m)	Elev/Diff (m)	Site		DB
Ref No: Site No: Incident Dt: Year: Incident Cause: Incident Event: Contaminant Code: Contaminant Name: Contaminant Limit 1: Contam Limit Freq 1: Contaminant UN No	54230 7/17/1991 OTHER TR	ANSPORTATION A	ACCIDENT	Discharger Report: Material Group: Health/Env Conseq: Client Type: Sector Type: Agency Involved: Nearest Watercourse: Site Address: Site District Office: Site Region:		
1: Environment Impact: Nature of Impact: Receiving Medium: Receiving Env: MOE Response: Dt MOE Arvl on Scn: MOE Reported Dt: Dt Document Closed: Incident Reason: Site Name: Site County/District: Site Geo Ref Meth: Incident Summary: Contaminant Qty:	CONFIRME Soil contam LAND / WA 7/17/1991 ERROR	nination TER	SPORT TRUCK	Site Municipality: Site Lot: Site Conc: Northing: Easting: Site Geo Ref Accu: Site Map Datum: SAC Action Class: Source Type:	27402 M.O.E. REG.WORKS F.D. REG.P.D. ROUND AND DITCH.	

Unplottable Summary

Total: 51 Unplottable sites

DB	Company Name/Site Name	Address	City	Postal
CA	Angus Glen Development (2003) Ltd.		Markham ON	
CA		Part Lot 20, Conc. 5	Markham ON	
CA		Part Lot 20, Conc. 5	Markham ON	
CA	EVERYVALE HOLDINGS INC.	BERCZY VILL.PH.1&2/MAJ.MACK.DR	MARKHAM TOWN ON	
CA	EVERYVALE HOLDINGS INC.	BERCZY VILL.PH.1&2/MAJ.MACK.DR	MARKHAM TOWN ON	
CA	MATTAMY (UNIONVILLE) INC.	SWM-LOT 20,CON.6/MAJ.MACKENZIE	MARKHAM TOWN ON	
CA	MATTAMY (UNIONVILLE) INC.	MAJOR MACKENZIE DRIVE	MARKHAM TOWN ON	
CA	1147389 ONTARIO LIMITED	KENNEDY RD./MCCOWAN RD. (SWM)	MARKHAM TOWN ON	
CA	ANGUS GLEN DEVELOPMENT LTD.	ST.LOTS 19&20/CONC. 5	MARKHAM TOWN ON	
CA	ANGUS GLEN DEVELOPMENT LTD.	KENNEDY RD., PT.LOTS 19 &20	MARKHAM TOWN ON	
CA	ANGUS GLEN DEVELOPMENT LTD.	ANGUS GLEN DR., LOT 24/CONC.5	MARKHAM TOWN ON	
CA	ANGUS GLEN DEVELOPMENT LTD.	ANGUS GLEN DR., LOT 24/CONC.5	MARKHAM TOWN ON	
CA	T.S.L. INVESTMENTS LTD.	STREET A KENNEDY RD.	MARKHAM TOWN ON	
CA	MARKHAM TOWN UNIONVILLE GATE	KENNEDY RD.	MARKHAM TOWN ON	
CA	YORK REGION SCHOOL BOARD OF EDUCATION	ACROSS KENNEDY ROAD	MARKHAM TOWN ON	
CA	CEDARLAND PROPERTIES LTD. MILLIKEN MILLS	KENNEDY RD. STREET `A'	MARKHAM TOWM ON	
CA	P. QUAN DEVELOPMENTS LTD.	KENNEDY RD.	MARKHAM TOWN ON	

CA	Angus Glen Development Ltd.		Markham ON	
CA	Angus Glen Development (2003) Ltd.		Markham ON	
CA	The Regional Municipality of York	Lots 20 and 21, Concession 6	Markham ON	
CA	Angus Glen Development (2003) Ltd.	Stollery Channelization	Markham ON	
CA	Angus Glen Development Ltd.		Markham ON	
CA	T.S.L. INVESTMENTS LTD.	A. STREET KENNEDY RD.	MARKHAM TOWN ON	
CA	MARKHAM TOWN UNIONVILLE GATE	KENNEDY RD.	MARKHAM TOWN ON	
ECA	Angus Glen Development (2003) Ltd.	South of Major MacKenzie Drive, just east of Angus Glen Boulevard	Markham ON	L6C 0M4
ECA	Angus Glen Development (2003) Ltd.		Markham ON	L6C 1N9
ECA	Angus Glen Development (2003) Ltd.		Markham ON	L6C 1N9
EHS		Elgin Mills	Markham ON	
EHS		Kennedy Rd	Markham ON	
EHS GEN	Imperial Oil	Kennedy Rd Block 82 registered pla 65M-4033	Markham ON Markham ON	NANANA
	Imperial Oil PIPELINE HIT 1 1/4"			NANANA
GEN		Block 82 registered pla 65M-4033	Markham ON	NANANA
GEN PINC	PIPELINE HIT 1 1/4"	Block 82 registered pla 65M-4033 MAJOR MACKENZIE DR.,,YORK,ON,,CA	Markham ON	NANANA
GEN PINC PTTW	PIPELINE HIT 1 1/4" Angus Glen Development Ltd.	Block 82 registered pla 65M-4033 MAJOR MACKENZIE DR.,,YORK,ON,,CA Lot 24, Concession 5 TOWN OF MARKHAM Lot 21, Lot 24, Concession 5 TOWN OF	Markham ON ON	NANANA
GEN PINC PTTW PTTW	PIPELINE HIT 1 1/4" Angus Glen Development Ltd. Angus Glen Development Ltd. Meadowbrook Golf and Country	Block 82 registered pla 65M-4033 MAJOR MACKENZIE DR.,,YORK,ON,,CA Lot 24, Concession 5 TOWN OF MARKHAM Lot 21, Lot 24, Concession 5 TOWN OF MARKHAM	Markham ON ON ON	NANANA
GEN PINC PTTW PTTW	PIPELINE HIT 1 1/4" Angus Glen Development Ltd. Angus Glen Development Ltd. Meadowbrook Golf and Country Club	Block 82 registered pla 65M-4033 MAJOR MACKENZIE DR.,,YORK,ON,,CA Lot 24, Concession 5 TOWN OF MARKHAM Lot 21, Lot 24, Concession 5 TOWN OF MARKHAM Lot 23, Concession 5 Markham Lot 21, Concession 5 and Lot 24, Concession 5,	Markham ON ON ON ON ON	NANANA
GEN PINC PTTW PTTW PTTW	PIPELINE HIT 1 1/4" Angus Glen Development Ltd. Angus Glen Development Ltd. Meadowbrook Golf and Country Club Angus Glen Golf Club Ltd. ANGUS GLEN DEVELOPMENT	Block 82 registered pla 65M-4033 MAJOR MACKENZIE DR.,,YORK,ON,,CA Lot 24, Concession 5 TOWN OF MARKHAM Lot 21, Lot 24, Concession 5 TOWN OF MARKHAM Lot 23, Concession 5 Markham Lot 21, Concession 5 and Lot 24, Concession 5, Markham TOWN OF MARKHAM	Markham ON ON ON ON ON ON	NANANA
GEN PINC PTTW PTTW PTTW PTTW RSC	PIPELINE HIT 1 1/4" Angus Glen Development Ltd. Angus Glen Development Ltd. Meadowbrook Golf and Country Club Angus Glen Golf Club Ltd. ANGUS GLEN DEVELOPMENT LIMITED	Block 82 registered pla 65M-4033 MAJOR MACKENZIE DR.,,YORK,ON,,CA Lot 24, Concession 5 TOWN OF MARKHAM Lot 21, Lot 24, Concession 5 TOWN OF MARKHAM Lot 23, Concession 5 Markham Lot 21, Concession 5 and Lot 24, Concession 5, Markham TOWN OF MARKHAM No Municipal Address ELGIN MILLS RD. TRANSPORT TRUCK	Markham ON ON ON ON ON ON ON Markham ON	NANANA

SPL	Kapp Construction Ltd.	Major MacKenzie Drive (general)	Markham ON
SPL	The Corporation of the Town of Markham	Kennedy Rd	Markham ON
SPL	Kapp Construction Ltd.	Major MacKenzie Drive (general)	Markham ON
SPL		Major MacKenzie Drive (general)	Markham ON
SPL	York Region <unofficial></unofficial>	Kennedy Road and Major Makenzie Road Intersection, Markham	Markham ON
SPL	Toronto Transit Commission	Major Mackenzie Drive	Markham ON
SPL		McCowan and Kennedy	Markham ON
SPL	Miller Waste Systems Inc.	ON ELGIN MILLS RD., BETWEEN KENNEDY RD AND WARDEN RD. <unofficial></unofficial>	Markham ON
SPL		Kennedy Rd KENNEDY ROAD, MARKHAM (GENERAL)	Markham ON
SPL		Kennedy Rd KENNEDY ROAD, MARKHAM (GENERAL)	Markham ON
SPL	Powerstream Inc.	Major MacKenzie Drive (general)	Markham ON
WWIS		con 6	ON

Unplottable Report

Site: Angus Glen Development (2003) Ltd.

Markham ON

Database: CA

Order No: 21101500436

Certificate #: 9018-75NPU7 Application Year: 2007 8/2/2007 Issue Date:

Municipal and Private Sewage Works Approval Type:

Approved

Status:

Application Type: Client Name: Client Address: Client City: Client Postal Code: **Project Description:** Contaminants:

Emission Control:

Site: Database: Part Lot 20, Conc. 5 Markham ON

Certificate #: 0741-4MLKN7

Application Year: 00 7/31/00 Issue Date:

Municipal & Private water Approval Type:

Status: Approved

Application Type: New Certificate of Approval Client Name: Angus Glen Developments Ltd. 10060 Kennedy Road

Client Address:

Client City: Markham Client Postal Code: L6C 1N9

Construction of watermains on Pinehurst Road (Street 'A'), The Mews (Street 'B'), Schoolhouse Way (Street 'C'), **Project Description:**

Prospector's Drive, Block 56/Lane 'BB', and Block 60. Project 19T-95026, Regional Municipality of York.

Contaminants: **Emission Control:**

Site: Database: Part Lot 20, Conc. 5 Markham ON CA

Certificate #: 1850-4MLKD2

Application Year: 00 Issue Date: 7/31/00

Municipal & Private sewage Approval Type:

Status: Approved

Application Type: New Certificate of Approval Client Name: Angus Glen Developments Ltd. Client Address: 10060 Kennedy Road

Client City: Markham Client Postal Code:

Construction of storm and sanitary sewers on Pinehurst Road (Street 'A'), The Mews (Street 'B'), Schoolhouse Way Project Description:

(Street 'C'), and Prospector's Drive. Construction of only storm sewers on Lane 'BB'. Construction of foundation drain collectors on The Mews (Street 'B') and Schoolhouse Way (Street 'C). Project 19T-95026, Regional

Municipality of York.

Contaminants: **Emission Control:**

EVERYVALE HOLDINGS INC. Site:

BERCZY VILL.PH.1&2/MAJ.MACK.DR MARKHAM TOWN ON

Database:

Certificate #: 7-0503-99-Application Year: 99 Issue Date: 7/8/1999 Approval Type: Municipal water Approved Status:

Client Name: Client Address: Client City: Client Postal Code: Project Description: Contaminants: **Emission Control:**

Application Type:

EVERYVALE HOLDINGS INC. Site:

BERCZY VILL.PH.1&2/MAJ.MACK.DR MARKHAM TOWN ON

Database: CA

3-0744-99-Certificate #: Application Year: 99 Issue Date: 7/8/1999 Municipal sewage Approval Type: Status: Approved

Application Type: Client Name: Client Address: Client City: Client Postal Code: Project Description: Contaminants:

Emission Control:

MATTAMY (UNIONVILLE) INC. Site:

SWM-LOT 20,CON.6/MAJ.MACKENZIE MARKHAM TOWN ON

Database: CA

Certificate #: 3-1665-97-Application Year: 97 Issue Date: 11/25/1997 Municipal sewage Approval Type: Approved Status:

Application Type: Client Name: Client Address: Client City: Client Postal Code: **Project Description:** Contaminants:

Emission Control:

MATTAMY (UNIONVILLE) INC. Site:

MAJOR MACKENZIE DRIVE MARKHAM TOWN ON

Database:

Order No: 21101500436

3-1240-97-Certificate #: Application Year: 97 Issue Date: 9/16/1997 Municipal sewage Approval Type: Status: Approved

Application Type: Client Name: Client Address: Client City:

Client Postal Code:

Project Description: Contaminants: Emission Control:

Site: 1147389 ONTARIO LIMITED

KENNEDY RD./MCCOWAN RD. (SWM) MARKHAM TOWN ON

Database:

 Certificate #:
 3-1150-97

 Application Year:
 97

 Issue Date:
 8/21/1997

Approval Type: Municipal sewage Status: Approved

Status:
Application Type:
Client Name:
Client Address:
Client City:
Client Postal Code:
Project Description:

Contaminants: Emission Control:

Site: ANGUS GLEN DEVELOPMENT LTD.

ST.LOTS 19&20/CONC. 5 MARKHAM TOWN ON

Certificate #: 7-1058-96Application Year: 96
Issue Date: 11/6/1996
Approval Type: Municipal water
Status: Approved

Application Type: Client Name: Client Address: Client City: Client Postal Code: Project Description: Contaminants: Emission Control:

Site: ANGUS GLEN DEVELOPMENT LTD.

KENNEDY RD., PT.LOTS 19 &20 MARKHAM TOWN ON

Certificate #: 7-0774-96Application Year: 96
Issue Date: 8/13/1996
Approval Type: Municipal water
Status: Approved

Application Type: Client Name: Client Address: Client City: Client Postal Code: Project Description: Contaminants: Emission Control:

<u>Site:</u> ANGUS GLEN DEVELOPMENT LTD.

ANGUS GLEN DR., LOT 24/CONC.5 MARKHAM TOWN ON

 Certificate #:
 3-0093-97

 Application Year:
 97

 Issue Date:
 2/19/1997

 Approval Type:
 Municipal sewage

Database:

Database: CA

Database:

Status: Approved

Application Type: Client Name: Client Address: Client City: Client Postal Code: Project Description: Contaminants:

Emission Control:

Site: ANGUS GLEN DEVELOPMENT LTD.

ANGUS GLEN DR., LOT 24/CONC.5 MARKHAM TOWN ON

Approved

Database:

Database:

Certificate #: 7-0060-97-97 Application Year: Issue Date: 2/19/1997 Approval Type: Municipal water

Status: Application Type: Client Name: Client Address: Client City:

Client Postal Code: Project Description: Contaminants: **Emission Control:**

Site: T.S.L. INVESTMENTS LTD.

STREET A KENNEDY RD. MARKHAM TOWN ON

7-1579-87-

Certificate #: Application Year: 87

10/19/1988 Issue Date: Approval Type: Municipal water Approved Status:

Application Type: Client Name: Client Address: Client City: Client Postal Code: Project Description:

Contaminants: **Emission Control:**

MARKHAM TOWN UNIONVILLE GATE Site: KENNEDY RD. MARKHAM TOWN ON

Certificate #: 7-0969-87-Application Year: 87

10/16/1987 Issue Date: Approval Type: Municipal water Approved Status:

Application Type: Client Name: Client Address: Client City: Client Postal Code: Project Description: Contaminants:

Emission Control:

Site: YORK REGION SCHOOL BOARD OF EDUCATION

Database:

erisinfo.com | Environmental Risk Information Services

147

Database: CA

ACROSS KENNEDY ROAD MARKHAM TOWN ON

Certificate #: 7-0782-87Application Year: 87
Issue Date: 7/29/1987
Approval Type: Municipal water
Status: Approved

Application Type:
Client Name:
Client Address:
Client City:
Client Postal Code:
Project Description:
Contaminants:

Emission Control:

Site: CEDARLAND PROPERTIES LTD. MILLIKEN MILLS KENNEDY RD. STREET 'A' MARKHAM TOWM ON

Database:

Certificate #: 7-0024-86Application Year: 86
Issue Date: 6/12/1986
Approval Type: Municipal water
Status: Approved
Application Type:

Client Name: Client Address: Client City: Client Postal Code: Project Description: Contaminants: Emission Control:

<u>Site:</u> P. QUAN DEVELOPMENTS LTD. KENNEDY RD. MARKHAM TOWN ON Database:

Certificate #: 3-0759-88Application Year: 88
Issue Date: 6/6/1988
Approval Type: Municipal se

Approval Type: Municipal sewage Status: Approved

Application Type: Client Name: Client Address: Client City:

Client Postal Code: Project Description: Contaminants: Emission Control:

<u>Site:</u> Angus Glen Development Ltd. Markham ON Database:

Order No: 21101500436

 Certificate #:
 8895-5HJQXP

 Application Year:
 2003

 Issue Date:
 1/8/2003

Approval Type: Municipal and Private Sewage Works

Status: Approved

Application Type: Client Name: Client Address: Client City: Client Postal Code

Client Postal Code: Project Description: Contaminants: Emission Control:

Site: Angus Glen Development (2003) Ltd.

Markham ON

Database:

 Certificate #:
 5402-7DYLDE

 Application Year:
 2008

 Issue Date:
 5/26/2008

Approval Type: Municipal and Private Sewage Works

Status: Approved

Application Type: Client Name: Client Address: Client City: Client Postal Code:

Client Postal Code: Project Description: Contaminants: Emission Control:

Site: The Regional Municipality of York

Lots 20 and 21, Concession 6 Markham ON

Database: CA

 Certificate #:
 5306-6C4PYW

 Application Year:
 2005

 Issue Date:
 5/6/2005

Approval Type: Municipal and Private Sewage Works

Status: Approved

Application Type: Client Name: Client Address: Client City: Client Postal Code:

Client Postal Code: Project Description: Contaminants: Emission Control:

<u>Site:</u> Angus Glen Development (2003) Ltd. Stollery Channelization Markham ON Database: CA

 Certificate #:
 5247-87DH93

 Application Year:
 2010

 Issue Date:
 7/22/2010

Approval Type: Municipal and Private Sewage Works

Status: Approved

Application Type: Client Name: Client Address: Client City: Client Postal Code

Client Postal Code: Project Description: Contaminants: Emission Control:

Site: Angus Glen Development Ltd.

Markham ON

Database:

Order No: 21101500436

 Certificate #:
 3864-5JEJSQ

 Application Year:
 2003

 Issue Date:
 2/7/2003

Approval Type: Municipal and Private Sewage Works

Status: Approved

Application Type: Client Name: Client Address: Client City: Client Postal Code: Project Description: Contaminants: Emission Control:

Site: T.S.L. INVESTMENTS LTD.

A. STREET KENNEDY RD. MARKHAM TOWN ON

Database:

Database:

Database:

ECA

CA

Certificate #: 3-1903-87-Application Year: 87

Issue Date: 10/19/1988
Approval Type: Municipal sewage
Status: Approved

Application Type: Client Name: Client Address: Client City: Client Postal Code: Project Description: Contaminants: Emission Control:

<u>Site:</u> MARKHAM TOWN UNIONVILLE GATE KENNEDY RD. MARKHAM TOWN ON

3-1166-87-

Certificate #: 3-11
Application Year: 87

Issue Date:10/16/1987Approval Type:Municipal sewageStatus:Approved

Application Type: Client Name: Client Address: Client City: Client Postal Code:

Project Description: Contaminants: Emission Control:

Site: Angus Glen Development (2003) Ltd.

South of Major MacKenzie Drive, just east of Angus Glen Boulevard Markham ON L6C 0M4

3087-BRCQMN Approval No: **MOE District:** Approval Date: 2020-07-24 City: Approved Status: Longitude: ECA Record Type: Latitude: Link Source: IDS Geometry X: Geometry Y:

SWP Area Name:Geometry Y:Approval Type:ECA-MUNICIPAL AND PRIVATE SEWAGE WORKSProject Type:MUNICIPAL AND PRIVATE SEWAGE WORKS

Business Name: Angus Glen Development (2003) Ltd.

Address: South of Major MacKenzie Drive, just east of Angus Glen Boulevard

Full Address:

Full PDF Link: https://www.accessenvironment.ene.gov.on.ca/instruments/5504-BQWHUL-14.pdf

PDF Site Location:

Site: Angus Glen Development (2003) Ltd.

Markham ON L6C 1N9

Database: ECA

4310-8T8PYM **MOE District:** Approval No: Approval Date: 2012-04-16 City: Status: Approved Longitude: Latitude: ECA Record Type: Link Source: IDS Geometry X: SWP Area Name: Geometry Y:

ECA-MUNICIPAL AND PRIVATE SEWAGE WORKS Approval Type: Project Type: MUNICIPAL AND PRIVATE SEWAGE WORKS

Angus Glen Development (2003) Ltd. **Business Name:**

Address:

Full Address: **Full PDF Link:**

PDF Site Location:

https://www.accessenvironment.ene.gov.on.ca/instruments/5802-8T2KVW-14.pdf

Site: Angus Glen Development (2003) Ltd.

Markham ON L6C 1N9

Database: **ECA**

Database:

GEN

Order No: 21101500436

8252-9WQSUE Approval No: MOE District: Approval Date: 2015-05-26 City: Status: Approved Longitude: Record Type: ECA Latitude: Link Source: **IDS** Geometry X: SWP Area Name: Geometry Y:

Approval Type: ECA-MUNICIPAL AND PRIVATE SEWAGE WORKS Project Type: MUNICIPAL AND PRIVATE SEWAGE WORKS

Business Name: Angus Glen Development (2003) Ltd.

Address:

Full Address:

Full PDF Link: https://www.accessenvironment.ene.gov.on.ca/instruments/5876-9WAK4B-14.pdf

PDF Site Location:

Site: Database: **EHS**

Order No: 20120217004

Status: С

Report Type: **Custom Report** Report Date: 2/28/2012 Date Received: 2/17/2012

Previous Site Name: Lot/Building Size: Additional Info Ordered:

Elgin Mills Markham ON

Municipality: Client Prov/State: ON

Search Radius (km): 0.25 -79.364896 X:

Y:

Nearest Intersection:

Nearest Intersection:

Site: Database: Kennedy Rd Markham ON EHS

Order No: 20091218027

Status: **Custom Report** Report Type: Report Date: 12/31/2009 Date Received: 12/18/2009

Lot/Building Size: Additional Info Ordered:

Municipality: ON Client Prov/State: Search Radius (km): 0.25

X: Y: Previous Site Name:

Imperial Oil Site:

Block 82 registered pla 65M-4033 Markham ON NANANA

ON8374648 Generator No: Status: SIC Code: 111999 Co Admin: SIC Description: All Other Miscellaneous Crop Farming Choice of Contact:

Approval Years: 07,08

Phone No Admin:

-79.304999

PO Box No: Contam. Facility: Country: MHSW Facility:

Detail(s)

Waste Class: 251

OIL SKIMMINGS & SLUDGES Waste Class Desc:

PIPELINE HIT 1 1/4" Site:

MAJOR MACKENZIE DR.,, YORK, ON,, CA ON Incident Id:

Pipe Material: Incident No: 1252774 Fuel Category: Incident Reported Dt: 9/25/2013 Health Impact: FS-Pipeline Incident Type: Environment Impact: Status Code: Property Damage: Tank Status: Service Interrupt: Not Investigated

Task No: Enforce Policy: Spills Action Centre: Public Relation: Fuel Type: Pipeline System: PSIG:

Fuel Occurrence Tp:

Date of Occurrence: Attribute Category: Occurrence Start Dt: Regulator Location: Method Details: Depth:

PIPELINE HIT 1 1/4" **Customer Acct Name:**

Incident Address: MAJOR MACKENZIE DR.,,YORK,ON,,CA

Operation Type: Pipeline Type: Regulator Type: Summary: Reported By: Affiliation: Occurrence Desc:

Damage Reason:

Notes:

Site: Angus Glen Development Ltd.

Lot 24, Concession 5 TOWN OF MARKHAM ON

EBR Registry No: IA9E0719 Decision Posted: 99P3016 Ministry Ref No: **Exception Posted:**

Instrument\sDecision Notice Type: Section: Notice Stage: Act 1: December\s10,\s2002 Act 2: Notice Date:

Proposal Date: June\s18,\s1999 Site Location Map:

1999 Year:

(OWRA\ss.\s34)\s-\sPermit\sto\sTake\sWater Instrument Type:

Off Instrument Name:

Posted By:

Company Name: Angus\sGlen\sDevelopment\sLtd.

Site Address: Location Other: Proponent Name:

10060\sKennedy\sRoad,\sMarkham\sOntario,\sL6C\s1N9 Proponent Address:

Comment Period:

URL:

Site Location Details:

Lot 24, Concession 5 TOWN OF MARKHAM

Angus Glen Development Ltd. Site:

PTTW Lot 21, Lot 24, Concession 5 TOWN OF MARKHAM ON

Database:

Database:

PINC

Database:

PTTW

IA02E1525 Decision Posted: EBR Registry No: Ministry Ref No: 94-P-3064 Exception Posted:

Notice Type: Instrument\sDecision Section: Notice Stage: Act 1:

Notice Date: January\s31,\s2003 Act 2:

Proposal Date: December\s03,\s2002 Site Location Map:

2002 Year:

Instrument Type: (OWRA\ss.\s34)\s-\sPermit\sto\sTake\sWater

Off Instrument Name:

Posted By:

Angus\sGlen\sDevelopment\sLtd. Company Name:

Site Address: Location Other: Proponent Name:

Proponent Address: 10060\sKennedy\sRoad,\sMarkham\sOntario,\sL6C\s1N9

Comment Period:

URI ·

Site Location Details:

Lot 21, Lot 24, Concession 5 TOWN OF MARKHAM

Site: Meadowbrook Golf and Country Club Lot 23, Concession 5 Markham ON

Database: **PTTW**

Order No: 21101500436

EBR Registry No: IA01E0886 Decision Posted: 01-P-3008 Ministry Ref No: Exception Posted: Notice Type: Instrument\sDecision Section:

Notice Stage: Act 1:

Notice Date: June\s23.\s2005 Act 2:

Proposal Date: June\s21,\s2001 Site Location Map:

2001 Year:

Instrument Type: (OWRA\ss.\s34)\s-\sPermit\sto\sTake\sWater

Off Instrument Name:

Posted By:

Company Name: Meadowbrook\sGolf\sand\sCountry\sClub

Site Address: Location Other: Proponent Name:

P.O.\sBox\s670,\sGormley\sOntario,\sL0H\s1G0 Proponent Address:

Comment Period:

URL:

Site Location Details:

Lot 23, Concession 5 Markham

Site: Angus Glen Golf Club Ltd. Database: Lot 21, Concession 5 and Lot 24, Concession 5, Markham TOWN OF MARKHAM ON

EBR Registry No: 010-2445 Decision Posted: 0844-7ABQF2 Ministry Ref No: Exception Posted:

Notice Type: Instrument\sDecision Section: Notice Stage: Act 1: April\s29,\s2008 Notice Date: Act 2:

January\s03,\s2008 Proposal Date: Site Location Map:

2008 Year:

(OWRA\ss.\s34)\s-\sPermit\sto\sTake\sWater Instrument Type:

Off Instrument Name:

Posted By:

Company Name:

Site Address: Location Other: Angus\sGlen\sGolf\sClub\sLtd.

Proponent Name: Proponent Address:

10060\sKennedy\sRoad,\sMarkham\sOntario,\sCanada\sL6C\s1N9

Cert Date:

Audit (Y/N):

Telephone:

Fax:

Email:

Cert Prop Use No:

Intended Prop Use:

Qual Person Name: Stratified (Y/N):

Entire Leg Prop. (Y/N):

Accuracy Estimate:

Residential

ANTHONY CHING

Database:

Order No: 21101500436

Comment Period:

Site Location Details:

Lot 21, Concession 5 and Lot 24, Concession 5, Markham TOWN OF MARKHAM

Site: ANGUS GLEN DEVELOPMENT LIMITED

No Municipal Address Markham ON

RSC ID: 213406 **RA No:**

RSC Type: Phase 1 RSC
Curr Property Use: Agricultural/Other

Ministry District: York-Durham District Office

Filing Date: 2014/06/03

Date Ack: Date Returned: Restoration Type:

Restoration Type Soil Type: Criteria:

CPU Issued Sect

1686:

Asmt Roll No: 193602014470800
Prop ID No (PIN): 03058-0228 (LT)
Property Municipal Address: No Municipal Address

Mailing Address: Latitude & Latitude: UTM Coordinates: Consultant: Legal Desc:

Measurement Method: Applicable Standards:

RSC PDF: https://www.lrcsde.lrc.gov.on.ca/BFISWebPublic/pub/viewDocument.action?

attachmentId=34961&fileName=BROWNFIELDS-F.pdf

Document(s) Detail

Document Heading: Supporting Documents

Document Name: Legal Letter_revised May 27 2014.pdf

Document Type: Lawyer's letter consisting of a legal description of the property

Document Link: https://www.lrcsde.lrc.gov.on.ca/BFISWebPublic/pub/viewDocument.action?

attachmentId=35823&fileName=Legal+Letter_revised+May+27+2014.pdf

Document Heading: Supporting Documents

Document Name: Survey Plan_Revised May 27 2014.pdf

Document Type: A Current plan of Survey

Document Link: https://www.lrcsde.lrc.gov.on.ca/BFISWebPublic/pub/viewDocument.action?

attachmentId=35825&fileName=Survey+Plan_Revised+May+27+2014.pdf

Document Heading:Supporting DocumentsDocument Name:Certificate of Status.pdfDocument Type:Certificate of Status

Document Link: https://www.lrcsde.lrc.gov.on.ca/BFISWebPublic/pub/viewDocument.action?

attachmentId=34963&fileName=Certificate+of+Status.pdf

Document Heading:Supporting DocumentsDocument Name:Table of current past uses.pdf

Document Type: Table of Current and Past Property Use

Document Link: https://www.lrcsde.lrc.gov.on.ca/BFISWebPublic/pub/viewDocument.action?

attachmentId=34960&fileName=Table+of+current+past+uses.pdf

Document Heading: Supporting Documents **Document Name:** Supporting Documents TransferDeed.pdf

Document Type: Copy of any deed(s), transfer(s) or other document(s)

https://www.lrcsde.lrc.gov.on.ca/BFISWebPublic/pub/viewDocument.action? Document Link:

attachmentId=35824&fileName=TransferDeed.pdf

Supporting Documents Document Heading: Phase One CSM.pdf **Document Name:**

Document Type: Phase 1 Conceptual Site Model

https://www.lrcsde.lrc.gov.on.ca/BFISWebPublic/pub/viewDocument.action? Document Link:

attachmentId=34964&fileName=Phase+One+CSM.pdf

Site: ANDERSON HAULAGE

ELGIN MILLS RD. TRANSPORT TRUCK (CARGO) YORK R.M. ON

Database:

27000

calls

Order No: 21101500436

Ref No: 17732 Discharger Report: Site No: Material Group: Incident Dt: 4/27/1989 Health/Env Conseq: Year: Client Type:

Incident Cause: PIPE/HOSE LEAK Sector Type: Incident Event: Agency Involved: Contaminant Code: Nearest Watercourse: Contaminant Name: Site Address: Contaminant Limit 1: Site District Office: Contam Limit Freq 1: Site Postal Code: Contaminant UN No 1: Site Region:

NOT ANTICIPATED Environment Impact: Site Municipality:

Nature of Impact: Site Lot: Receiving Medium: LAND Site Conc: Receiving Env:

Northing: MOE Response: Easting: Dt MOE Arvl on Scn:

Site Geo Ref Accu: 4/27/1989 MOE Reported Dt: Site Map Datum: Dt Document Closed: SAC Action Class: **OTHER** Source Type:

Incident Reason: Site Name:

Site County/District: Site Geo Ref Meth:

Incident Summary: HYDRAULIC OIL TO ROADWAY FROM ANDERSON HAULAGE TRUCK, CAUSED CAR ACCID'T

Contaminant Qty:

Site: Miller Transit Limited Database:

Eastbound Lanes, west of the Kennedy Rd. exit sign Markham ON Ref No: 6032-7DQUPN Discharger Report:

Site No: Material Group: Incident Dt:

Health/Env Conseq: Year: Client Type:

Pipe Or Hose Leak Sector Type: Incident Cause: Other Motor Vehicle Incident Event: Agency Involved:

Contaminant Code: Nearest Watercourse: Contaminant Name: Site Address:

Site District Office: Contaminant Limit 1: York-Durham

Contam Limit Freq 1: Site Postal Code: Contaminant UN No 1: Site Region:

Environment Impact: Possible Site Municipality: Markham

Nature of Impact: Other Impact(s) Site Lot: Receiving Medium: Site Conc: Receiving Env: Northing:

MOE Response: No Field Response Easting: Dt MOE Arvl on Scn: Site Geo Ref Accu: 4/15/2008

MOE Reported Dt: Site Map Datum: Dt Document Closed: 4/22/2008 SAC Action Class: Pollution Incident Reports (PIRs) and ¿Other¿

Other - Reason not otherwise defined Incident Reason: Source Type:

Site Name: Hwy. 407<UNOFFICIAL>

Site County/District: Site Geo Ref Meth:

Hwy. 407 - Possible DSL spill @ Kennedy Rd., Markham Incident Summary:

Site Geo Ref Meth:

Site:

Kapp Construction Ltd. Site:

Database: Major Mackenzie Drive Markham ON SPL

Ref No: 3848-7DKTVY Discharger Report: Site No: Material Group: Incident Dt: Health/Env Conseq: Client Type: Year:

Incident Cause: Sector Type: Other Motor Vehicle

Incident Event: Agency Involved: Contaminant Code: Nearest Watercourse:

HYDRAULIC OIL Contaminant Name: Site Address: Contaminant Limit 1: Site District Office: York-Durham

Contam Limit Freg 1: Site Postal Code: Contaminant UN No 1: Site Region:

Environment Impact: Possible Site Municipality: Markham

Surface Water Pollution Nature of Impact: Site Lot: Receiving Medium: Site Conc:

Receiving Env: Northing: NA MOE Response: No Field Response Easting: NA

Dt MOE Arvl on Scn: Site Geo Ref Accu: MOE Reported Dt: 4/10/2008 Site Map Datum:

4/26/2008 **Dt Document Closed:** SAC Action Class: Watercourse Spills

Incident Reason: Source Type:

Site Name: Major Mackenzie Drive

Kapp Construction Ltd.

Site County/District:

Incident Summary: York Region/Kapp Const - oil from overturn crane near creek

Contaminant Qty:

Major MacKenzie Drive (general) Markham ON

Ref No: 7685-7DB4QQ Discharger Report:

Site No: Material Group: Health/Env Conseq: Incident Dt:

Client Type: Year:

Incident Cause: Discharge Or Bypass To A Watercourse Sector Type: Other Agency Involved: Incident Event:

Nearest Watercourse: Contaminant Code: Contaminant Name: Site Address:

York-Durham Contaminant Limit 1: Site District Office: Contam Limit Freg 1: Site Postal Code:

Contaminant UN No 1: Site Region: Environment Impact: Possible Site Municipality:

Markham Surface Water Pollution Nature of Impact: Site Lot:

Receiving Medium: Site Conc: Receiving Env: Northing: NA MOE Response: Priority Field Response NA Easting:

Dt MOE Arvl on Scn: 3/25/2008 Site Geo Ref Accu: MOE Reported Dt: 4/1/2008 Site Map Datum:

Dt Document Closed: 5/25/2008 SAC Action Class: Watercourse Spills Incident Reason: Spill Source Type:

Site Name: Major MacKenzie Drive (general)

Site County/District:

Incident Summary: York Region/Kapp Const - oil from overturn crane near creek

Contaminant Qty:

The Corporation of the Town of Markham Database: Site: SPL Kennedy Rd Markham ON

Ref No: 2881-7EJRAP Discharger Report:

Site Geo Ref Meth:

Database:

SPL

Site No: Material Group: Health/Env Conseq: Incident Dt:

Year: Client Type: Sector Type: Incident Cause:

Incident Event: Agency Involved: Contaminant Code: 99 Nearest Watercourse:

WATER Contaminant Name: Site Address:

Contaminant Limit 1: Site District Office: York-Durham

Contam Limit Freq 1: Site Postal Code: Contaminant UN No 1: Site Region:

Environment Impact: Possible Site Municipality: Markham

Nature of Impact: Surface Water Pollution Site Lot: Receiving Medium: Site Conc:

NA Receiving Env: Northing: MOE Response: Planned Field Response Easting: NA

Dt MOE Arvl on Scn: Site Geo Ref Accu: 5/12/2008 5/11/2008 MOE Reported Dt: Site Map Datum:

Dt Document Closed: 5/25/2008 SAC Action Class: SAC¿s Client Group - Overview

Sewage Municipal

Database:

Incident Reason: Source Type:

Site Name: Kennedy Road, Markham (general)

Site County/District: Site Geo Ref Meth:

157

Incident Summary: Fire Hydrant Mischief: Potable Water & Silt to Unknown Creek

Contaminant Qty:

Site: Kapp Construction Ltd. Major MacKenzie Drive (general) Markham ON

Ref No: 0243-7D3L8Q Discharger Report: Site No: Material Group:

Incident Dt: Health/Env Conseq: Client Type: Year:

Incident Cause: Discharge Or Bypass To A Watercourse Sector Type: Other Incident Event: Agency Involved:

Contaminant Code: Nearest Watercourse:

Contaminant Name: OIL (PETROLEUM BASED, NOT SPECIFIED) Site Address:

Site District Office: Contaminant Limit 1: York-Durham

Contam Limit Freq 1: Site Postal Code: Contaminant UN No 1: Site Region: Environment Impact: Confirmed

Site Municipality: Markham Soil Contamination; Surface Water Pollution Nature of Impact: Site Lot:

Receiving Medium: Site Conc: Receiving Env: Northing: NA

MOE Response: Easting: Priority Field Response NA Dt MOE Arvl on Scn: 3/25/2008 Site Geo Ref Accu:

MOE Reported Dt: 3/25/2008 Site Map Datum: 5/25/2008 **Dt Document Closed:** SAC Action Class:

Watercourse Spills

Incident Reason: Spill Source Type: Major MacKenzie Drive (general) Site Name:

Site County/District:

Site Geo Ref Meth: Incident Summary: York Region/Kapp Const - oil from overturn crane near creek

Contaminant Qty: other - see incident description

Site: Database: Major MacKenzie Drive (general) Markham ON

Ref No: 7486-75HJV8 Discharger Report:

Oil Site No: Material Group: Incident Dt: Health/Env Conseq:

Year: Client Type: Incident Cause: Other Discharges Sector Type: Other Motor Vehicle

Incident Event: Agency Involved:

Contaminant Code: Nearest Watercourse: Contaminant Name: HYDRAULIC OIL Site Address: Contaminant Limit 1: Site District Office:

Contam Limit Freq 1: Site Postal Code:

Contaminant UN No 1: Site Region:

Environment Impact: Confirmed Site Municipality: Markham

Soil Contamination Nature of Impact: Site Lot: Receiving Medium: Land Site Conc:

Northing: NA Receiving Env: MOE Response: No Field Response Easting: NA

Dt MOE Arvl on Scn: Site Geo Ref Accu: Site Map Datum: **MOE** Reported Dt: 7/27/2007 **Dt Document Closed:** 9/14/2007 SAC Action Class: Source Type:

Incident Reason: Site Name: Major MacKenzie Drive (general)

Site County/District:

Site Geo Ref Meth: Incident Summary: MVA: Car and Dump truck, 20-30 L Hyd. Oil to RD.

Contaminant Qty: 30 L

York Region<UNOFFICIAL> Site: Database: SPL Kennedy Road and Major Makenzie Road Intersection, Markham Markham ON

Ref No: 7717-A8MKRV Discharger Report: Site No: Material Group: NA

2016/04/04 Incident Dt: Health/Env Conseq: Year: Client Type:

Incident Cause: Sector Type: Unknown / N/A

Incident Event: Agency Involved: Unknown / N/A

Contaminant Code: Nearest Watercourse:

WATER Kennedy Road and Major Makenzie Road Contaminant Name: Site Address: Intersection, Markham

Contaminant Limit 1: Site District Office: Contam Limit Freg 1: Site Postal Code: Contaminant UN No 1: Site Region:

Environment Impact: Site Municipality: Markham

Nature of Impact: Site Lot: Receiving Medium: Site Conc: Receiving Env: Surface Water Northina:

MOE Response: No Easting: Dt MOE Arvl on Scn: Site Geo Ref Accu:

2016/04/02 Site Map Datum: **MOE** Reported Dt: Dt Document Closed: 2016/04/21 SAC Action Class:

Incident Reason: Maintenance Site Name: Watermain < UNOFFICIAL>

Site County/District:

Site Geo Ref Meth:

DWMD: planned spill potable water discharge Incident Summary:

Contaminant Qty: 360 m³

Site: **Toronto Transit Commission** Database: Major Mackenzie Drive Markham ON

Source Type:

Notifications

Order No: 21101500436

Ref No: 4340-8XPMJJ Discharger Report: Material Group: Site No:

Incident Dt: 31-AUG-12 Health/Env Conseq:

Year: Client Type: Incident Cause: Sector Type: Incident Event: Agency Involved:

Contaminant Code: Nearest Watercourse:

OIL (PETROLEUM BASED, NOT SPECIFIED) Contaminant Name: Site Address: Major Mackenzie Drive Contaminant Limit 1: Site District Office:

Site Postal Code: Contam Limit Freq 1: Contaminant UN No 1: Site Region: Confirmed Site Municipality:

Environment Impact: Markham

Nature of Impact: Site Lot: Receiving Medium: Site Conc:

NA Receiving Env: Northing: MOE Response: No Field Response Easting: NA Dt MOE Arvl on Scn:

MOE Reported Dt: 31-AUG-12 Dt Document Closed: 05-JUL-13

Incident Reason:

Site:

Ref No:

Incident Event: Contaminant Code:

Site Name: Major Mackenzie Drive

Site County/District:

Site Geo Ref Meth: NA

Incident Summary: TTC: 30 L oil to grnd, cleaned

Contaminant Qty: 30 L

Site Geo Ref Accu: NA
Site Map Datum: NA
SAC Action Class: Land Spills

Oil

Database:

Database: SPL

Order No: 21101500436

Source Type:

McCowan and Kennedy Markham ON

2086-8LHUMK Discharger Report:

Site No:
Incident Dt:
9/8/2011

Year:
Incident Cause:

Material Group:
Health/Env Conseq:
Client Type:
Sector Type:

Sector Type:
Agency Involved:
Nearest Watercourse:

 Contaminant Name:
 DIESEL FUEL
 Site Address:
 McCowan and Kennedy

 Contaminant Limit 1:
 Site District Office:

Contaminant Limit 1. Site District Office Contaminant UN No 1: Site Region:

Environment Impact: Confirmed Site Municipality: Markham

Nature of Impact:Soil ContaminationSite Lot:Receiving Medium:Site Conc:Receiving Env:Northing:

MOE Response: No Field Response Easting:
Dt MOE Arvl on Scn: 9/9/2011 Site Geo Ref Accu:

Dt MOE Arvi on Scn: 9/9/2011 Site Geo Ref Accu MOE Reported Dt: 9/8/2011 Site Map Datum:

Dt Document Closed: SAC Action Class: Land Spills

Incident Reason: Source Type:

Site Name: Roadway<UNOFFICIAL>

Site County/District: Site Geo Ref Meth:

Incident Summary: MVA: diesel to roadway, cleaning

Contaminant Qty: 200 L

Site: Miller Waste Systems Inc.
ON ELGIN MILLS RD., BETWEEN KENNEDY RD AND WARDEN RD.<UNOFFICIAL> Markham ON

Ref No: 3481-5UCRQJ Discharger Report:

Ref No: 3481-5UCRQJ Discharger Report: Site No: Material Group:

Incident Dt: 12/18/2003 Health/Env Conseq:

 Year:
 Client Type:

 Incident Cause:
 Other Transport Accident

 Sector Type:
 Transport Truck

 Incident Event:
 Agency Involved:

 Contaminant Code:
 13
 Nearest Watercourse:

 Contaminant Name:
 DIESEL FUEL
 Site Address:

 Contaminant Name:
 DIESEL FUEL
 Site Address:

 Contaminant Limit 1:
 Site District Office:
 York-Durham

Contaminant Limit 1:Site District Office:York-DurhanContam Limit Freq 1:Site Postal Code:

Contaminant UN No 1: Site Region: Central Environment Impact: Possible Site Municipality: Markham

Nature of Impact:Soil ContaminationSite Lot:Receiving Medium:LandSite Conc:Receiving Env:Northing:MOE Response:Easting:

Dt MOE Arvl on Scn:

MOE Reported Dt:

12/18/2003

Easting.

Site Geo Ref Accu:

Site Map Datum:

Dt Document Closed: SAC Action Class: Spill to Land

Incident Reason: Error- Operator error Source Type:

Site Name: ON ELGIN MILLS RD., BETWEEN KENNEDY RD AND WARDEN RD.<UNOFFICIAL>

Site County/District: Site Geo Ref Meth:

Incident Summary: Miller Waste Sys.,90 L diesel to ditch/rd,clning

Site:

Kennedy Rd KENNEDY ROAD, MARKHAM (GENERAL) Markham ON

Database:
SPL

SPL

7004 OWEDDO

 Ref No:
 7064-6WFPR9

 Discharger Report:

 Site No:
 Material Group:

Site No: Material Group: Oils Incident Dt: 12/13/2006 Health/Env Conseq:

Year: Client Type:

Incident Cause: Other Transport Accident Sector Type: Other Motor Vehicle Incident Event: Agency Involved:

Contaminant Code: 13 Nearest Watercourse:

Contaminant Name: DIESEL FUEL Site Address: KENNEDY RD Contaminant Limit 1: Site District Office: York-Durham

Contam Limit Freq 1: Site Postal Code: Contaminant UN No 1: Site Region:

Environment Impact: Not Anticipated Site Municipality: Markham

Nature of Impact:Soil ContaminationSite Lot:Receiving Medium:LandSite Conc:

Receiving Env:Northing:NAMOE Response:Easting:NA

 Dt MOE Arvl on Scn:
 Site Geo Ref Accu:

 MOE Reported Dt:
 12/13/2006

 Dt Document Closed:
 SAC Action Class:

Dt Document Closed: SAC Action Class:
Incident Reason: Source Type:

Site Name: KENNEDY RD

Site County/District:

Site Geo Ref Meth:
Incident Summary:

Kennedy Rd - 30-50L diesel to road: <1L to c.b.

Contaminant Qty: 50 L

Site:

Kennedy Rd KENNEDY ROAD, MARKHAM (GENERAL) Markham ON

Database:
SPL

Ref No: 8082-6WFPXF Discharger Report:

Site No: Material Group: Oils

Incident Dt:12/13/2006Health/Env Conseq:Year:Client Type:

Incident Cause: Sector Type: Motor Vehicle
Incident Event: Agency Involved:

Incident Event: Agency Involved:
Contaminant Code: 13 Nearest Watercourse:

Contaminant Name: DIESEL FUEL Site Address: KENNEDY RD

Contaminant Limit 1: Site District Office: York-Durham
Contam Limit Freq 1: Site Postal Code:

Contaminant UN No 1: Site Region:
Environment Impact: Not Anticipated Site Municipality:

Environment Impact:Not AnticipatedSite Municipality:MarkhamNature of Impact:Surface Water PollutionSite Lot:

Receiving Medium: Water Site Conc:
Receiving Env: Northing: NA
MOF Response: Fasting: NA

MOE Response: Easting: Not MOE ArvI on Scn: Site Geo Ref Accu:

MOE Reported Dt:12/13/2006Site Map Datum:Dt Document Closed:SAC Action Class:Incident Reason:Source Type:

Site Name: KENNEDY RD

Site County/District:

Site Geo Ref Meth:
Incident Summary:

Kennedy Rd - 30-50L diesel to road; <1L to c.b.

Contaminant Qty: 50 L

Site: Powerstream Inc.
Major MacKenzie Drive (general) Markham ON
Database:
SPL

Order No: 21101500436

Ref No: 6737-74DS7M Discharger Report:

Site No: Material Group: Oil Health/Env Conseq: Incident Dt:

Year: Client Type:

Sector Type: Incident Cause: Discharge Or Bypass To A Watercourse Transformer Incident Event: Agency Involved:

Contaminant Code: Nearest Watercourse: TRANSFORMER OIL (N.O.S.) Contaminant Name: Site Address:

Contaminant Limit 1: Site District Office: Contam Limit Freq 1: Site Postal Code: Contaminant UN No 1: Site Region:

Environment Impact: Site Municipality: Confirmed Markham

Nature of Impact: Other Impact(s); Soil Contamination; Surface Site Lot: Water Pollution

Receiving Medium: Land & Water Site Conc: Receiving Env: Northing: NA

MOE Response: No Field Response Easting: NA Dt MOE Arvl on Scn: Site Geo Ref Accu:

6/21/2007 **MOE** Reported Dt: Site Map Datum: Dt Document Closed: 11/3/2007 SAC Action Class: Incident Reason: Error-Operator error Source Type:

Site Name: Major MacKenzie Drive (general) Site County/District:

Site Geo Ref Meth: Incident Summary: Powerstream - 90L of mineral oil to CB & ditch

Contaminant Qty: 90 L

Site: Database: con 6 ON **WWIS**

6927327 Well ID: Data Entry Status:

Construction Date: Data Src:

10/22/2003 Primary Water Use: Domestic Date Received:

Sec. Water Use: TRUE Selected Flag: Final Well Status: Water Supply Abandonment Rec:

3903 Water Type: Contractor: Casing Material: Form Version: 1

Audit No: 243462 Owner: Street Name: Tag: YORK AND TORONTO Construction Method: County:

Elevation (m): Municipality: MARKHAM TOWN (MARKHAM TWP)

Elevation Reliability: Site Info: Depth to Bedrock: Lot:

Well Depth: 06 Concession: CON Overburden/Bedrock: Concession Name:

Easting NAD83: Pump Rate: Static Water Level: Northing NAD83: Flowing (Y/N): Zone:

UTM Reliability: Flow Rate: Clear/Cloudy:

Bore Hole Information

Bore Hole ID: 10548508 Elevation: DP2BR: Elevrc: 17

Spatial Status: Zone: Code OB: East83: Code OB Desc: North83: Open Hole: Org CS: Cluster Kind: UTMRC:

Date Completed: 13-Aug-2003 00:00:00 **UTMRC Desc:** unknown UTM

Location Method: Remarks:

na Elevrc Desc:

Location Source Date: Improvement Location Source:

Source Revision Comment:

Order No: 21101500436

Improvement Location Method:

Supplier Comment:

Overburden and Bedrock

Materials Interval

932941311 Formation ID: Layer: Color: 2 General Color: **GREY** Mat1: 05 Most Common Material: CLAY Mat2: 12 Mat2 Desc: **STONES** 06

 Mat3:
 06

 Mat3 Desc:
 SILT

 Formation Top Depth:
 31.0

 Formation End Depth:
 190.0

 Formation End Depth UOM:
 ft

Overburden and Bedrock

Materials Interval

Formation ID: 932941313

Layer: 4 Color: 2 General Color: **GREY** 28 Mat1: Most Common Material: SAND Mat2: 12 Mat2 Desc: **STONES** Mat3: 77 LOOSE Mat3 Desc: Formation Top Depth: 194.0 200.0 Formation End Depth: Formation End Depth UOM:

Overburden and Bedrock

Materials Interval

Formation ID: 932941310

 Layer:
 1

 Color:
 6

 General Color:
 BROWN

 Mat1:
 05

 Most Common Material:
 CLAY

 Mat2:
 12

 Mat2 Desc:
 STONES

 Mat3:
 73

 Mat3 Desc:
 HARD

 Formation Top Depth:
 0.0

 Formation End Depth:
 31.0

 Formation End Depth UOM:
 ft

Overburden and Bedrock

Materials Interval

Formation ID: 932941312

Layer: 3 Color: 2 **GREY** General Color: Mat1: 05 Most Common Material: CLAY Mat2: 85 Mat2 Desc: SOFT Mat3: 66

Mat3 Desc:DENSEFormation Top Depth:190.0Formation End Depth:194.0Formation End Depth UOM:ft

Annular Space/Abandonment

Sealing Record

Plug ID: 933245026

 Layer:
 1

 Plug From:
 0.0

 Plug To:
 30.0

 Plug Depth UOM:
 ft

Annular Space/Abandonment

Sealing Record

 Plug ID:
 933245027

 Layer:
 2

 Plug From:
 30.0

 Plug To:
 190.0

 Plug Depth UOM:
 ft

Method of Construction & Well

<u>Use</u>

Method Construction ID: 966927327

Method Construction Code: 2

Method Construction: Rotary (Convent.)

Other Method Construction:

Pipe Information

Pipe ID: 11097078

Casing No: Comment: Alt Name:

Construction Record - Casing

Casing ID: 930831810

Layer: 1
Material: 1

Open Hole or Material: STEEL

Depth From:

Depth To:

Casing Diameter: 6.0
Casing Diameter UOM: inch
Casing Depth UOM: ft

Construction Record - Screen

Screen ID: 933406854

Layer:

 Slot:
 010

 Screen Top Depth:
 196.0

 Screen End Depth:
 200.0

Screen Material:

Screen Depth UOM: ft Screen Diameter UOM: inch Screen Diameter: 5.0

Results of Well Yield Testing

Pump Test ID: 996927327

Pump Set At:

Static Level:

Final Level After Pumping: 160.0
Recommended Pump Depth: 160.0
Pumping Rate: 20.0

Flowing Rate:

Recommended Pump Rate: 15.0 Levels UOM: Rate UOM: **GPM** Water State After Test Code: **CLEAR** Water State After Test: Pumping Test Method: 1 **Pumping Duration HR:** 3 **Pumping Duration MIN:** 0 No Flowing:

Draw Down & Recovery

 Pump Test Detail ID:
 934369764

 Test Type:
 Draw Down

 Test Duration:
 15

 Test Level:
 160.0

 Test Level UOM:
 ft

Draw Down & Recovery

 Pump Test Detail ID:
 934892412

 Test Type:
 Draw Down

 Test Duration:
 45

 Test Level:
 160.0

 Test Level UOM:
 ft

Draw Down & Recovery

 Pump Test Detail ID:
 935149992

 Test Type:
 Draw Down

 Test Duration:
 60

 Test Level:
 160.0

 Test Level UOM:
 ft

Draw Down & Recovery

 Pump Test Detail ID:
 934635261

 Test Type:
 Draw Down

 Test Duration:
 30

 Test Level:
 160.0

 Test Level UOM:
 ft

Water Details

 Water ID:
 934042382

 Layer:
 1

 Kind Code:
 1

 Kind:
 FRESH

 Water Found Depth:
 200.0

 Water Found Depth UOM:
 ft

Appendix: Database Descriptions

Environmental Risk Information Services (ERIS) can search the following databases. The extent of historical information varies with each database and current information is determined by what is publicly available to ERIS at the time of update. **Note:** Databases denoted with " * " indicates that the database will no longer be updated. See the individual database description for more information.

Abandoned Aggregate Inventory:

Provincial

AAGR

The MAAP Program maintains a database of abandoned pits and quarries. Please note that the database is only referenced by lot and concession and city/town location. The database provides information regarding the location, type, size, land use, status and general comments.*

Government Publication Date: Sept 2002*

Aggregate Inventory:

Provincial AGR

The Ontario Ministry of Natural Resources maintains a database of all active pits and quarries. The database provides information regarding the registered owner/operator, location name, operation type, approval type, and maximum annual tonnage.

Government Publication Date: Up to Nov 2021

Abandoned Mine Information System:

Provincial

AMIS

The Abandoned Mines Information System contains data on known abandoned and inactive mines located on both Crown and privately held lands. The information was provided by the Ministry of Northern Development and Mines (MNDM), with the following disclaimer: "the database provided has been compiled from various sources, and the Ministry of Northern Development and Mines makes no representation and takes no responsibility that such information is accurate, current or complete". Reported information includes official mine name, status, background information, mine start/end date, primary commodity, mine features, hazards and remediation.

Government Publication Date: 1800-Mar 2022

Anderson's Waste Disposal Sites:

Private

ANDR

The information provided in this database was collected by examining various historical documents which aimed to characterize the likely position of former waste disposal sites from 1860 to present. The research initiative behind the creation of this database was to identify those sites that are missing from the Ontario MOE Waste Disposal Site Inventory, as well as to provide revisions and corrections to the positions and descriptions of sites currently listed in the MOE inventory. In addition to historic waste disposal facilities, the database also identifies certain auto wreckers and scrap yards that have been extrapolated from documentary sources. Please note that the data is not warranted to be complete, exhaustive or authoritative. The information was collected for research purposes only.

Government Publication Date: 1860s-Present

Aboveground Storage Tanks:

Provincial

AST

Historical listing of aboveground storage tanks made available by the Department of Natural Resources and Forestry. Includes tanks used to hold water or petroleum. This dataset has been retired as of September 25, 2014 and will no longer be updated.

Government Publication Date: May 31, 2014

Automobile Wrecking & Supplies:

Private

AUWR

Order No: 21101500436

This database provides an inventory of known locations that are involved in the scrap metal, automobile wrecking/recycling, and automobile parts & supplies industry. Information is provided on the company name, location and business type.

Government Publication Date: 1999-Sep 30, 2021

Borehole: Provincial BORE

A borehole is the generalized term for any narrow shaft drilled in the ground, either vertically or horizontally. The information here includes geotechnical investigations or environmental site assessments, mineral exploration, or as a pilot hole for installing piers or underground utilities. Information is from many sources such as the Ministry of Transportation (MTO) boreholes from engineering reports and projects from the 1950 to 1990's in Southern Ontario. Boreholes from the Ontario Geological Survey (OGS) including The Urban Geology Analysis Information System (UGAIS) and the York Peel Durham Toronto (YPDT) database of the Conservation Authority Moraine Coalition. This database will include fields such as location, stratigraphy, depth, elevation, year drilled, etc. For all water well data or oil and gas well data for Ontario please refer to WWIS and OOGW.

Government Publication Date: 1875-Jul 2018

CA Provincial CA

This database contains the following types of approvals: Air & Noise, Industrial Sewage, Municipal & Private Sewage, Waste Management Systems and Renewable Energy Approvals. The MOE in Ontario states that any facility that releases emissions to the atmosphere, discharges contaminants to ground or surface water, provides potable water supplies, or stores, transports or disposes of waste, must have a Certificate of Approval before it can operate lawfully. Fields include approval number, business name, address, approval date, approval type and status. This database will no longer be updated, as CofA's have been replaced by either Environmental Activity and Sector Registry (EASR) or Environmental Compliance Approval (ECA). Please refer to those individual databases for any information after Oct.31, 2011.

Government Publication Date: 1985-Oct 30, 2011*

Dry Cleaning Facilities: Federal CDRY

List of dry cleaning facilities made available by Environment and Climate Change Canada. Environment and Climate Change Canada's Tetrachloroethylene (Use in Dry Cleaning and Reporting Requirements) Regulations (SOR/2003-79) are intended to reduce releases of tetrachloroethylene to the environment from dry cleaning facilities.

Government Publication Date: Jan 2004-Dec 2019

Commercial Fuel Oil Tanks:

Provincial CFOT

Locations of commercial underground fuel oil tanks. This is not a comprehensive or complete inventory of commercial fuel tanks in the province; this listing is a copy of records of registered commercial underground fuel oil tanks obtained under Access to Public Information.

Note that the following types of tanks do not require registration: waste oil tanks in apartments, office buildings, residences, etc.; aboveground gas or diesel tanks. Records are not verified for accuracy or completeness.

Government Publication Date: Feb 28, 2022

Chemical Manufacturers and Distributors:

Private CHEM

This database includes information from both a one time study conducted in 1992 and private source and is a listing of facilities that manufacture or distribute chemicals. The production of these chemical substances may involve one or more chemical reactions and/or chemical separation processes (i.e. fractionation, solvent extraction, crystallization, etc.).

Government Publication Date: 1999-Jan 31, 2020

<u>Chemical Register:</u> Private CHM

This database includes a listing of locations of facilities within the Province or Territory that either manufacture and/or distributes chemicals.

Government Publication Date: 1999-Sep 30, 2021

Compressed Natural Gas Stations:

Private

Canada has a network of public access compressed natural gas (CNG) refuelling stations. These stations dispense natural gas in compressed form at 3,000 pounds per square inch (psi), the pressure which is allowed within the current Canadian codes and standards. The majority of natural gas refuelling is located at existing retail gasoline that have a separate refuelling island for natural gas. This list of stations is made available by the Canadian Natural Gas Vehicle Alliance.

Government Publication Date: Dec 2012 -Apr 2022

Inventory of Coal Gasification Plants and Coal Tar Sites:

Provincial

COAL

Order No: 21101500436

This inventory includes both the "Inventory of Coal Gasification Plant Waste Sites in Ontario-April 1987" and the Inventory of Industrial Sites Producing or Using Coal Tar and Related Tars in Ontario-November 1988) collected by the MOE. It identifies industrial sites that produced and continue to produce or use coal tar and other related tars. Detailed information is available and includes: facility type, size, land use, information on adjoining properties, soil condition, site operators/occupants, site description, potential environmental impacts and historic maps available. This was a one-time inventory.*

Government Publication Date: Apr 1987 and Nov 1988*

Compliance and Convictions:

Provincial CONV

This database summarizes the fines and convictions handed down by the Ontario courts beginning in 1989. Companies and individuals named here have been found guilty of environmental offenses in Ontario courts of law.

Government Publication Date: 1989-Mar 2022

Certificates of Property Use: Provincial CPU

This is a subset taken from Ontario's Environmental Registry (EBR) database. It will include all CPU's on the registry such as (EPA s. 168.6) - Certificate of Property Use.

Government Publication Date: 1994 - Apr 30, 2022

Drill Hole Database:

Provincial DRL

The Ontario Drill Hole Database contains information on more than 113,000 percussion, overburden, sonic and diamond drill holes from assessment files on record with the department of Mines and Minerals. Please note that limited data is available for southern Ontario, as it was the last area to be completed. The database was created when surveys submitted to the Ministry were converted in the Assessment File Research Image Database (AFRI) project. However, the degree of accuracy (coordinates) as to the exact location of drill holes is dependent upon the source document submitted to the MNDM. Levels of accuracy used to locate holes are: centering on the mining claim; a sketch of the mining claim; a 1:50,000 map; a detailed company map; or from submitted a "Report of Work".

Government Publication Date: 1886 - Sep 2020

Delisted Fuel Tanks:

Provincial DTNK

List of fuel storage tank sites that were once found in - and have since been removed from - the list of fuel storage tanks made available by the regulatory agency under Access to Public Information.

Government Publication Date: Feb 28, 2022

Environmental Activity and Sector Registry:

Provincial EASR

On October 31, 2011, a smarter, faster environmental approvals system came into effect in Ontario. The EASR allows businesses to register certain activities with the ministry, rather than apply for an approval. The registry is available for common systems and processes, to which preset rules of operation can be applied. The EASR is currently available for: heating systems, standby power systems and automotive refinishing. Businesses whose activities aren't subject to the EASR may apply for an ECA (Environmental Compliance Approval), Please see our ECA database.

Government Publication Date: Oct 2011- Apr 30, 2022

Environmental Registry:

Provincial EBR

The Environmental Registry lists proposals, decisions and exceptions regarding policies, Acts, instruments, or regulations that could significantly affect the environment. Through the Registry, thirteen provincial ministries notify the public of upcoming proposals and invite their comments. For example, if a local business is requesting a permit, license, or certificate of approval to release substances into the air or water; these are notified on the registry. Data includes: Approval for discharge into the natural environment other than water (i.e. Air) - EPA s. 9, Approval for sewage works - OWRA s. 53(1), and EPA s. 27 - Approval for a waste disposal site. For information regarding Permit to Take Water (PTTW), Certificate of Property Use (CPU) and (ORD) Orders please refer to those individual databases.

Government Publication Date: 1994 - Apr 30, 2022

Environmental Compliance Approval:

Provincial

FCA

On October 31, 2011, a smarter, faster environmental approvals system came into effect in Ontario. In the past, a business had to apply for multiple approvals (known as certificates of approval) for individual processes and pieces of equipment. Today, a business either registers itself, or applies for a single approval, depending on the types of activities it conducts. Businesses whose activities aren't subject to the EASR may apply for an ECA. A single ECA addresses all of a business's emissions, discharges and wastes. Separate approvals for air, noise and waste are no longer required. This database will also include Renewable Energy Approvals. For certificates of approval prior to Nov 1st, 2011, please refer to the CA database. For all Waste Disposal Sites please refer to the WDS database.

Government Publication Date: Oct 2011- Apr 30, 2022

Environmental Effects Monitoring:

Federal

EEM

The Environmental Effects Monitoring program assesses the effects of effluent from industrial or other sources on fish, fish habitat and human usage of fisheries resources. Since 1992, pulp and paper mills have been required to conduct EEM studies under the Pulp and Paper Effluent Regulations. This database provides information on the mill name, geographical location and sub-lethal toxicity data.

Government Publication Date: 1992-2007*

ERIS Historical Searches:

Private EHS

ERIS has compiled a database of all environmental risk reports completed since March 1999. Available fields for this database include: site location, date of report, type of report, and search radius. As per all other databases, the ERIS database can be referenced on both the map and "Statistical Profile" page.

Government Publication Date: 1999-Mar 31, 2022

Environmental Issues Inventory System:

Federal

EIIS

Order No: 21101500436

The Environmental Issues Inventory System was developed through the implementation of the Environmental Issues and Remediation Plan. This plan was established to determine the location and severity of contaminated sites on inhabited First Nation reserves, and where necessary, to remediate those that posed a risk to health and safety; and to prevent future environmental problems. The EIIS provides information on the reserve under investigation, inventory number, name of site, environmental issue, site action (Remediation, Site Assessment), and date investigation completed.

Government Publication Date: 1992-2001*

Emergency Management Historical Event:

List of locations of historical occurrences of emergency events, including those assigned to the Ministry of Natural Resources by Order-In-Council (OIC) under the Emergency Management and Civil Protection Act, as well as events where MNR provided requested emergency response assistance. Many of these events will have involved community evacuations, significant structural loss, and/or involvement of MNR emergency response staff. These events fall into one of ten (10) type categories: Dam Failure; Drought / Low Water; Erosion; Flood; Forest Fire; Soil and Bedrock Instability; Petroleum Resource Center Event, EMO Requested Assistance, Continuity of Operations Event, Other Requested Assistance. EMHE record details are reproduced by ERIS under License with the Ontario Ministry of Natural Resources © Queen's Printer for Ontario, 2017.

Government Publication Date: Dec 31, 2016

Environmental Penalty Annual Report:

Provincial

Provincial

EPAR

This database contains data from Ontario's annual environmental penalty report published by the Ministry of the Environment and Climate Change. These reports provide information on environmental penalties for land or water violations issued to companies in one of the nine industrial sectors covered by the Municipal Industrial Strategy for Abatement (MISA) regulations.

Government Publication Date: Jan 1, 2011 - Dec 31, 2021

List of Expired Fuels Safety Facilities:

Provincial

EXP

List of facilities and tanks for which there was once a fuel registration. This is not a comprehensive or complete inventory of expired tanks/tank facilities in the province; this listing is a copy of previously registered tanks and facilities obtained under Access to Public Information. Includes private fuel outlets, bulk plants, fuel oil tanks, gasoline stations, marinas, propane filling stations, liquid fuel tanks, piping systems, etc; includes tanks which have been removed from the ground.

Notes: registration was not required for private fuel underground/aboveground storage tanks prior to January 1990, nor for furnace oil tanks prior to May 1, 2002; registration is not required for waste oil tanks in apartments, office buildings, residences, etc., or aboveground gas or diesel tanks. Records are not verified for accuracy or completeness.

Government Publication Date: Feb 28, 2022

Federal Convictions: Federal FCON

Environment Canada maintains a database referred to as the "Environmental Registry" that details prosecutions under the Canadian Environmental Protection Act (CEPA) and the Fisheries Act (FA). Information is provided on the company name, location, charge date, offence and penalty.

Government Publication Date: 1988-Jun 2007*

Contaminated Sites on Federal Land:

Federal

ECS.

The Federal Contaminated Sites Inventory includes information on known federal contaminated sites under the custodianship of departments, agencies and consolidated Crown corporations as well as those that are being or have been investigated to determine whether they have contamination arising from past use that could pose a risk to human health or the environment. The inventory also includes non-federal contaminated sites for which the Government of Canada has accepted some or all financial responsibility. It does not include sites where contamination has been caused by, and which are under the control of, enterprise Crown corporations, private individuals, firms or other levels of government. Includes fire training sites and sites at which Per- and Polyfluoroalkyl Substances (PFAS) are a concern.

Government Publication Date: Jun 2000-Apr 2022

Fisheries & Oceans Fuel Tanks:

Federal

FOFT

Fisheries & Oceans Canada maintains an inventory of aboveground & underground fuel storage tanks located on Fisheries & Oceans property or controlled by DFO. Our inventory provides information on the site name, location, tank owner, tank operator, facility type, storage tank location, tank contents & capacity, and date of tank installation.

Government Publication Date: 1964-Sep 2019

Federal Identification Registry for Storage Tank Systems (FIRSTS):

Federal

FRST

Order No: 21101500436

A list of federally regulated Storage tanks from the Federal Identification Registry for Storage Tank Systems (FIRSTS). FIRSTS is Environment and Climate Change Canada's database of storage tank systems subject to the Storage Tank for Petroleum Products and Allied Petroleum Products Regulations. The main objective of the Regulations is to prevent soil and groundwater contamination from storage tank systems located on federal and aboriginal lands. Storage tank systems that do not have a valid identification number displayed in a readily visible location on or near the storage tank system may be refused product delivery.

Government Publication Date: May 31, 2018

Fuel Storage Tank:

Provincial FST

List of registered private and retail fuel storage tanks. This is not a comprehensive or complete inventory of private and retail fuel storage tanks in the province; this listing is a copy of registered private and retail fuel storage tanks, obtained under Access to Public Information.

Notes: registration was not required for private fuel underground/aboveground storage tanks prior to January 1990, nor for furnace oil tanks prior to May 1, 2002; registration is not required for waste oil tanks in apartments, office buildings, residences, etc., or aboveground gas or diesel tanks. Records are

not verified for accuracy or completeness.

Government Publication Date: Feb 28, 2022

Fuel Storage Tank - Historic:

Provincial FSTH

The Fuels Safety Branch of the Ontario Ministry of Consumer and Commercial Relations maintained a database of all registered private fuel storage tanks. Public records of private fuel storage tanks are only available since the registration became effective in September 1989. This information is now collected by the Technical Standards and Safety Authority.

Government Publication Date: Pre-Jan 2010*

Ontario Regulation 347 Waste Generators Summary:

Provincial

GEN

Regulation 347 of the Ontario EPA defines a waste generation site as any site, equipment and/or operation involved in the production, collection, handling and/or storage of regulated wastes. A generator of regulated waste is required to register the waste generation site and each waste produced, collected, handled, or stored at the site. This database contains the registration number, company name and address of registered generators including the types of hazardous wastes generated. It includes data on waste generating facilities such as: drycleaners, waste treatment and disposal facilities, machine shops, electric power distribution etc. This information is a summary of all years from 1986 including the most currently available data. Some records may contain, within the company name, the phrase "See & Use..." followed by a series of letters and numbers. This occurs when one company is amalgamated with or taken over by another registered company. The number listed as "See & Use", refers to the new ownership and the other identification number refers to the original ownership. This phrase serves as a link between the 2 companies until operations have been fully transferred.

Government Publication Date: 1986-Feb 28, 2022

Greenhouse Gas Emissions from Large Facilities:

Federal

GHG

List of greenhouse gas emissions from large facilities made available by Environment Canada. Greenhouse gas emissions in kilotonnes of carbon dioxide equivalents (kt CO2 eq).

Government Publication Date: 2013-Dec 2019

TSSA Historic Incidents:

Provincial HINC

List of historic incidences of spills and leaks of diesel, fuel oil, gasoline, natural gas, propane, and hydrogen recorded by the TSSA in their previous incident tracking system. The TSSA's Fuels Safety Program administers the Technical Standards & Safety Act 2000, providing fuel-related safety services associated with the safe transportation, storage, handling and use of fuels such as gasoline, diesel, propane, natural gas and hydrogen. Under this Act, the TSSA regulates fuel suppliers, storage facilities, transport trucks, pipelines, contractors and equipment or appliances that use fuels. Records are not verified for accuracy or completeness. This is not a comprehensive or complete inventory of historical fuel spills and leaks in the province. This listing is a copy of the data captured at one moment in time and is hence limited by the record date provided here.

Government Publication Date: 2006-June 2009*

Indian & Northern Affairs Fuel Tanks:

Federal

IAFT

The Department of Indian & Northern Affairs Canada (INAC) maintains an inventory of aboveground & underground fuel storage tanks located on both federal and crown land. Our inventory provides information on the reserve name, location, facility type, site/facility name, tank type, material & ID number, tank contents & capacity, and date of tank installation.

Government Publication Date: 1950-Aug 2003*

Fuel Oil Spills and Leaks:

Provincial

NC

Listing of spills and leaks of diesel, fuel oil, gasoline, natural gas, propane, and hydrogen reported to the Spills Action Centre (SAC). This is not a comprehensive or complete inventory of fuel-related leaks, spills, and incidents in the province; this listing in a copy of incidents reported to the SAC, obtained under Access to Public Information. Includes incidents from fuel-related hazards such as spills, fires, and explosions. Records are not verified for accuracy or completeness.

Government Publication Date: Feb 28, 2022

Landfill Inventory Management Ontario:

Provincial

LIMO

The Landfill Inventory Management Ontario (LIMO) database is updated every year, as the Ministry of the Environment, Conservation and Parks compiles new and updated information. Includes small and large landfills currently operating as well as those which are closed and historic. Operators of larger landfills provide landfill information for the previous operating year to the ministry for LIMO including: estimated amount of total waste received, landfill capacity, estimated total remaining landfill capacity, fill rates, engineering designs, reporting and monitoring details, size of location, service area, approved waste types, leachate of site treatment, contaminant attenuation zone and more. The small landfills include information such as site owner, site location and certificate of approval # and status.

Government Publication Date: Feb 28, 2019

Canadian Mine Locations:

Private

MINE

Order No: 21101500436

This information is collected from the Canadian & American Mines Handbook. The Mines database is a national database that provides over 290 listings on mines (listed as public companies) dealing primarily with precious metals and hard rocks. Listed are mines that are currently in operation, closed, suspended, or are still being developed (advanced projects). Their locations are provided as geographic coordinates (x, y and/or longitude, latitude). As of 2002, data pertaining to Canadian smelters and refineries has been appended to this database.

Government Publication Date: 1998-2009*

Mineral Occurrences:

Provincial MNR

In the early 70's, the Ministry of Northern Development and Mines created an inventory of approximately 19,000 mineral occurrences in Ontario, in regard to metallic and industrial minerals, as well as some information on building stones and aggregate deposits. Please note that the "Horizontal Positional Accuracy" is approximately +/- 200 m. Many reference elements for each record were derived from field sketches using pace or chain/tape measurements against claim posts or topographic features in the area. The primary limiting factor for the level of positional accuracy is the scale of the source material. The testing of horizontal accuracy of the source materials was accomplished by comparing the plan metric (X and Y) coordinates of that point with the coordinates of the same point as defined from a source of higher accuracy.

Government Publication Date: 1846-Feb 2022

National Analysis of Trends in Emergencies System (NATES):

Federal

NATE

In 1974 Environment Canada established the National Analysis of Trends in Emergencies System (NATES) database, for the voluntary reporting of significant spill incidents. The data was to be used to assist in directing the work of the emergencies program. NATES ran from 1974 to 1994. Extensive information is available within this database including company names, place where the spill occurred, date of spill, cause, reason and source of spill, damage incurred, and amount, concentration, and volume of materials released.

Government Publication Date: 1974-1994*

Non-Compliance Reports:

Provincial

NCPL

The Ministry of the Environment provides information about non-compliant discharges of contaminants to air and water that exceed legal allowable limits, from regulated industrial and municipal facilities. A reported non-compliance failure may be in regard to a Control Order, Certificate of Approval, Sectoral Regulation or specific regulation/act.

Government Publication Date: Dec 31, 2020

National Defense & Canadian Forces Fuel Tanks:

Federal

NDFT

The Department of National Defense and the Canadian Forces maintains an inventory of all aboveground & underground fuel storage tanks located on DND lands. Our inventory provides information on the base name, location, tank type & capacity, tank contents, tank class, date of tank installation, date tank last used, and status of tank as of May 2001. This database will no longer be updated due to the new National Security protocols which have prohibited any release of this database.

Government Publication Date: Up to May 2001*

National Defense & Canadian Forces Spills:

Federal

NDSP

The Department of National Defense and the Canadian Forces maintains an inventory of spills to land and water. All spill sites have been classified under the "Transportation of Dangerous Goods Act - 1992". Our inventory provides information on the facility name, location, spill ID #, spill date, type of spill, as well as the quantity of substance spilled & recovered.

Government Publication Date: Mar 1999-Apr 2018

National Defence & Canadian Forces Waste Disposal Sites:

Federal

NDWD

The Department of National Defence and the Canadian Forces maintains an inventory of waste disposal sites located on DND lands. Where available, our inventory provides information on the base name, location, type of waste received, area of site, depth of site, year site opened/closed and status.

Government Publication Date: 2001-Apr 2007*

National Energy Board Pipeline Incidents:

Federal

NEBI

Locations of pipeline incidents from 2008 to present, made available by the Canada Energy Regulator (CER) - previously the National Energy Board (NEB). Includes incidents reported under the Onshore Pipeline Regulations and the Processing Plant Regulations related to pipelines under federal jurisdiction, does not include incident data related to pipelines under provincial or territorial jurisdiction.

Government Publication Date: 2008-Jun 30, 2021

National Energy Board Wells:

Federal

NEBP

Order No: 21101500436

The NEBW database contains information on onshore & offshore oil and gas wells that are outside provincial jurisdiction(s) and are thereby regulated by the National Energy Board. Data is provided regarding the operator, well name, well ID No./UWI, status, classification, well depth, spud and release

Government Publication Date: 1920-Feb 2003*

National Environmental Emergencies System (NEES):

In 2000, the Emergencies program implemented NEES, a reporting system for spills of hazardous substances. For the most part, this system only captured data from the Atlantic Provinces, some from Quebec and Ontario and a portion from British Columbia. Data for Alberta, Saskatchewan, Manitoba and the Territories was not captured. However, NEES is also a repository for previous Environment Canada spill datasets. NEES is composed of the historic datasets ' or Trends ' which dates from approximately 1974 to present. NEES Trends is a compilation of historic databases, which were merged and includes data from NATES (National Analysis of Trends in Emergencies System), ARTS (Atlantic Regional Trends System), and NEES. In 2001, the Emergencies Program determined that variations in reporting regimes and requirements between federal and provincial agencies made national spill reporting and trend analysis difficult to achieve. As a consequence, the department has focused efforts on capturing data on spills of substances which fall under its legislative authority only (CEPA and FA). As such, the NEES database will be decommissioned in December

Government Publication Date: 1974-2003*

National PCB Inventory: Federal NPCB

Environment Canada's National PCB inventory includes information on in-use PCB containing equipment in Canada including federal, provincial and private facilities. Federal out-of-service PCB containing equipment and PCB waste owned by the federal government or by federally regulated industries such as airlines, railway companies, broadcasting companies, telephone and telecommunications companies, pipeline companies, etc. are also listed. Although it is not Environment Canada's mandate to collect data on non-federal PCB waste, the National PCB inventory includes some information on provincial and private PCB waste and storage sites. Some addresses provided may be Head Office addresses and are not necessarily the location of where the waste is being used or stored.

Government Publication Date: 1988-2008*

National Pollutant Release Inventory:

Federal NPRI

Federal

Environment Canada has defined the National Pollutant Release Inventory ("NPRI") as a federal government initiative designed to collect comprehensive national data regarding releases to air, water, or land, and waste transfers for recycling for more than 300 listed substances.

Government Publication Date: 1993-May 2017

Oil and Gas Wells: Private OGWE

The Nickle's Energy Group (publisher of the Daily Oil Bulletin) collects information on drilling activity including operator and well statistics. The well information database includes name, location, class, status and depth. The main Nickle's database is updated on a daily basis, however, this database is updated on a monthly basis. More information is available at www.nickles.com.

Government Publication Date: 1988-Feb 28, 2022

Ontario Oil and Gas Wells:

Provincial OOGW

In 1998, the MNR handed over to the Ontario Oil, Gas and Salt Resources Corporation, the responsibility of maintaining a database of oil and gas wells drilled in Ontario. The OGSR Library has over 20,000+ wells in their database. Information available for all wells in the ERIS database include well owner/operator, location, permit issue date, and well cap date, license No., status, depth and the primary target (rock unit) of the well being drilled. All geology/stratigraphy table information, plus all water table information is also provide for each well record.

Government Publication Date: 1800-Jan 2021

Inventory of PCB Storage Sites:

Provincial

OPCB

The Ontario Ministry of Environment, Waste Management Branch, maintains an inventory of PCB storage sites within the province. Ontario Regulation 11/82 (Waste Management - PCB) and Regulation 347 (Generator Waste Management) under the Ontario EPA requires the registration of inactive PCB storage equipment and/or disposal sites of PCB waste with the Ontario Ministry of Environment. This database contains information on: 1) waste quantities; 2) major and minor sites storing liquid or solid waste; and 3) a waste storage inventory.

Government Publication Date: 1987-Oct 2004; 2012-Dec 2013

Orders: Provincial ORD

This is a subset taken from Ontario's Environmental Registry (EBR) database. It will include all Orders on the registry such as (EPA s. 17) - Order for remedial work, (EPA s. 18) - Order for preventative measures, (EPA s. 43) - Order for removal of waste and restoration of site, (EPA s. 44) - Order for conformity with Act for waste disposal sites, (EPA s. 136) - Order for performance of environmental measures.

Government Publication Date: 1994 - Apr 30, 2022

<u>Canadian Pulp and Paper:</u> Private PAP

This information is part of the Pulp and Paper Canada Directory. The Directory provides a comprehensive listing of the locations of pulp and paper mills and the products that they produce.

Government Publication Date: 1999, 2002, 2004, 2005, 2009-2014

Parks Canada Fuel Storage Tanks:

Federal

PCFT

Order No: 21101500436

Canadian Heritage maintains an inventory of known fuel storage tanks operated by Parks Canada, in both National Parks and at National Historic Sites. The database details information on site name, location, tank install/removal date, capacity, fuel type, facility type, tank design and owner/operator.

Government Publication Date: 1920-Jan 2005

Pesticide Register:

Provincial PES

The Ontario Ministry of the Environment and Climate Change maintains a database of licensed operators and vendors of registered pesticides.

Government Publication Date: Oct 2011- Apr 30, 2022

Provincial PINC Provincial PINC

List of pipeline incidents (strikes, leaks, spills). This is not a comprehensive or complete inventory of pipeline incidents in the province; this listing in an historical copy of records previously obtained under Access to Public Information. Records are not verified for accuracy or completeness.

Government Publication Date: Feb 28, 2021

Private and Retail Fuel Storage Tanks:

Provincial

PRT

The Fuels Safety Branch of the Ontario Ministry of Consumer and Commercial Relations maintained a database of all registered private fuel storage tanks and licensed retail fuel outlets. This database includes an inventory of locations that have gasoline, oil, waste oil, natural gas and/or propane storage tanks on their property. The MCCR no longer collects this information. This information is now collected by the Technical Standards and Safety Authority (TSSA).

Government Publication Date: 1989-1996*

Permit to Take Water:

Provincial PTTW

This is a subset taken from Ontario's Environmental Registry (EBR) database. It will include all PTTW's on the registry such as OWRA s. 34 - Permit to take water.

Government Publication Date: 1994 - Apr 30, 2022

Ontario Regulation 347 Waste Receivers Summary:

Provincial REC

Part V of the Ontario Environmental Protection Act ("EPA") regulates the disposal of regulated waste through an operating waste management system or a waste disposal site operated or used pursuant to the terms and conditions of a Certificate of Approval or a Provisional Certificate of Approval. Regulation 347 of the Ontario EPA defines a waste receiving site as any site or facility to which waste is transferred by a waste carrier. A receiver of regulated waste is required to register the waste receiving facility. This database represents registered receivers of regulated wastes, identified by registration number, company name and address, and includes receivers of waste such as: landfills, incinerators, transfer stations, PCB storage sites, sludge farms and water pollution control plants. This information is a summary of all years from 1986 including the most currently available data.

Government Publication Date: 1986-1990, 1992-2019

Record of Site Condition:

Provincial RSC

The Record of Site Condition (RSC) is part of the Ministry of the Environment's Brownfields Environmental Site Registry. Protection from environmental cleanup orders for property owners is contingent upon documentation known as a record of site condition (RSC) being filed in the Environmental Site Registry. In order to file an RSC, the property must have been properly assessed and shown to meet the soil, sediment and groundwater standards appropriate for the use (such as residential) proposed to take place on the property. The Record of Site Condition Regulation (O. Reg. 153/04) details requirements related to site assessment and clean up.

RSCs filed after July 1, 2011 will also be included as part of the new (O.Reg. 511/09).

Government Publication Date: 1997-Sept 2001, Oct 2004-Apr 2022

Retail Fuel Storage Tanks:

Private RST

This database includes an inventory of retail fuel outlet locations (including marinas) that have on their property gasoline, oil, waste oil, natural gas and / or propane storage tanks.

Government Publication Date: 1999-Sep 30, 2021

Scott's Manufacturing Directory:

Private

SCT

Order No: 21101500436

Scott's Directories is a data bank containing information on over 200,000 manufacturers across Canada. Even though Scott's listings are voluntary, it is the most comprehensive database of Canadian manufacturers available. Information concerning a company's address, plant size, and main products are included in this database.

Government Publication Date: 1992-Mar 2011*

Ontario Spills:

Provincial SPL

List of spills and incidents made available the Ministry of the Environment, Conservation and Parks. This database identifies information such as location (approximate), type and quantity of contaminant, date of spill, environmental impact, cause, nature of impact, etc. Information from 1988-2002 was part of the ORIS (Occurrence Reporting Information System). The SAC (Spills Action Centre) handles all spills reported in Ontario. Regulations for spills in Ontario are part of the MOE's Environmental Protection Act, Part X. The Ministry of the Environment, Conservation and Parks cites the coronavirus pandemic as an explanation for delays in releasing data pursuant to requests.

Government Publication Date: 1988-Sep 2020; Dec 2020-Mar 2021

Wastewater Discharger Registration Database:

Information under this heading is combination of the following 2 programs. The Municipal/Industrial Strategy for Abatement (MISA) division of the Ontario Ministry of Environment maintained a database of all direct dischargers of toxic pollutants within nine sectors including: Electric Power Generation; Mining; Petroleum Refining; Organic Chemicals; Inorganic Chemicals; Pulp & Paper; Metal Casting; Iron & Steel; and Quarries. All sampling information is now collected and stored within the Sample Result Data Store (SRDS).

Government Publication Date: 1990-Dec 31, 2019

Anderson's Storage Tanks:

Private TANK

The information provided in this database was collected by examining various historical documents, which identified the location of former storage tanks, containing substances such as fuel, water, gas, oil, and other various types of miscellaneous products. Information is available in regard to business operating at tank site, tank location, permit year, permit & installation type, no. of tanks installed & configuration and tank capacity. Data contained within this database pertains only to the city of Toronto and is not warranted to be complete, exhaustive or authoritative. The information was collected for research purposes only.

Government Publication Date: 1915-1953*

Transport Canada Fuel Storage Tanks:

Federal TCFT

Provincial

List of fuel storage tanks currently or previously owned or operated by Transport Canada. This inventory also includes tanks on The Pickering Lands, which refers to 7,530 hectares (18,600 acres) of land in Pickering, Markham, and Uxbridge owned by the Government of Canada since 1972; properties on this land has been leased by the government since 1975, and falls under the Site Management Policy of Transport Canada, but is administered by Public Works and Government Services Canada. This inventory provides information on the site name, location, tank age, capacity and fuel type.

Government Publication Date: 1970 - Dec 2020

Variances for Abandonment of Underground Storage Tanks:

Provincial VAR

Listing of variances granted for storage tank abandonment. This is not a comprehensive or complete inventory of tank abandonment variances in the province; this listing is a copy of tank abandonment variance records previously obtained under Access to Public Information. In Ontario, registered underground storage tanks must be removed within two years of disuse; if removal of a tank is not feasible, an application may be sought for a variance from this code requirement.

Records are not verified for accuracy or completeness.

Government Publication Date: Feb 28, 2022

Waste Disposal Sites - MOE CA Inventory:

Provincial WDS

The Ontario Ministry of Environment, Waste Management Branch, maintains an inventory of known open (active or inactive) and closed disposal sites in the Province of Ontario. Active sites maintain a Certificate of Approval, are approved to receive and are receiving waste. Inactive sites maintain Certificate(s) of Approval but are not receiving waste. Closed sites are not receiving waste. The data contained within this database was compiled from the MOE's Certificate of Approval database. Locations of these sites may be cross-referenced to the Anderson database described under ERIS's Private Source Database section, by the CA number. All new Environmental Compliance Approvals handed out after Oct 31, 2011 for Waste Disposal Sites will still be found in this database.

Government Publication Date: Oct 2011- Apr 30, 2022

Waste Disposal Sites - MOE 1991 Historical Approval Inventory:

Provincial WDSH

In June 1991, the Ontario Ministry of Environment, Waste Management Branch, published the "June 1991 Waste Disposal Site Inventory", of all known active and closed waste disposal sites as of October 30st, 1990. For each "active" site as of October 31st 1990, information is provided on site location, site/CA number, waste type, site status and site classification. For each "closed" site as of October 31st 1990, information is provided on site location, site/CA number, closure date and site classification. Locations of these sites may be cross-referenced to the Anderson database described under ERIS's Private Source Database section, by the CA number.

Government Publication Date: Up to Oct 1990*

Water Well Information System:

Provincial

WWIS

Order No: 21101500436

This database describes locations and characteristics of water wells found within Ontario in accordance with Regulation 903. It includes such information as coordinates, construction date, well depth, primary and secondary use, pump rate, static water level, well status, etc. Also included are detailed stratigraphy information, approximate depth to bedrock and the approximate depth to the water table.

Government Publication Date: Sep 30, 2021

Definitions

<u>Database Descriptions:</u> This section provides a detailed explanation for each database including: source, information available, time coverage, and acronyms used. They are listed in alphabetic order.

<u>Detail Report</u>: This is the section of the report which provides the most detail for each individual record. Records are summarized by location, starting with the project property followed by records in closest proximity.

<u>Distance:</u> The distance value is the distance between plotted points, not necessarily the distance between the sites' boundaries. All values are an approximation.

<u>Direction</u>: The direction value is the compass direction of the site in respect to the project property and/or center point of the report.

Elevation: The elevation value is taken from the location at which the records for the site address have been plotted. All values are an approximation. Source: Google Elevation API.

Executive Summary: This portion of the report is divided into 3 sections:

'Report Summary'- Displays a chart indicating how many records fall on the project property and, within the report search radii.

'Site Report Summary'-Project Property'- This section lists all the records which fall on the project property. For more details, see the 'Detail Report' section.

'Site Report Summary-Surrounding Properties'- This section summarizes all records on adjacent properties, listing them in order of proximity from the project property. For more details, see the 'Detail Report' section.

<u>Map Key:</u> The map key number is assigned according to closest proximity from the project property. Map Key numbers always start at #1. The project property will always have a map key of '1' if records are available. If there is a number in brackets beside the main number, this will indicate the number of records on that specific property. If there is no number in brackets, there is only one record for that property.

The symbol and colour used indicates 'elevation': the red inverted triangle will dictate 'ERIS Sites with Lower Elevation', the yellow triangle will dictate 'ERIS Sites with Higher Elevation' and the orange square will dictate 'ERIS Sites with Same Elevation.'

<u>Unplottables:</u> These are records that could not be mapped due to various reasons, including limited geographic information. These records may or may not be in your study area, and are included as reference.

Warden Avenue Study Area

Ontario Waste Generator (GEN) Database Records

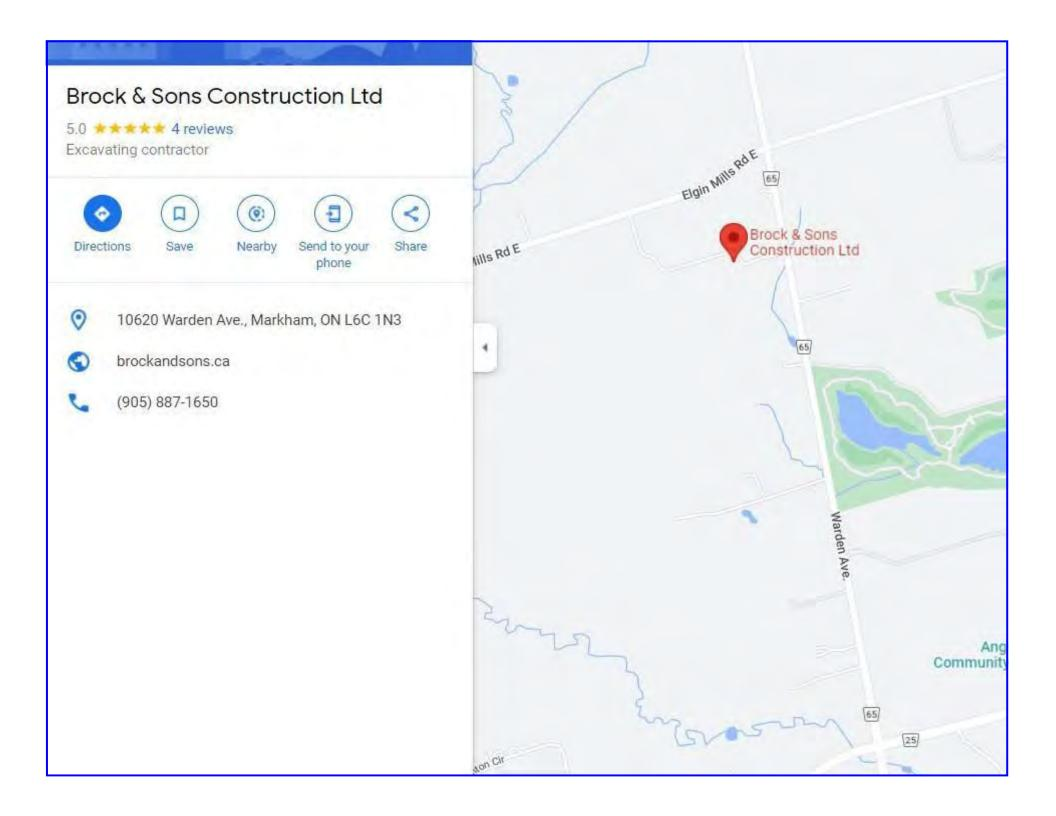
GeneratorNumber	Registered Generator Name	Address	City	Postal Code	Waste Class	Waste Class Name	Waste Characteristic
ON5010852	Brock & Sons Construction Ltd.	10620 Warden Avenue	Markham	L6C 1N3	252 L	WASTE OILS & LUBRICANTS	LIQUID INDUSTRIAL WASTE
ON4937871	City of Markham Recreation	3990 Major Mackenzie Drive East	Markham	L6C 1P8	135 C	REACTIVE ANION WASTES	CORROSIVE
ON4937871	City of Markham Recreation	3990 Major Mackenzie Drive East	Markham	L6C 1P8	252 L	WASTE OILS & LUBRICANTS	LIQUID INDUSTRIAL WASTE
ON4937871	City of Markham Recreation	3990 Major Mackenzie Drive East	Markham	L6C 1P8	312 P	PATHOLOGICAL WASTES	PATHOLOGICAL

Generator number

ON5010852

Generator Number	Generator Name	Address	Waste Class	Status
ON5010852	Brock & Sons Construction Ltd.	10620 Warden Ave. Markham, York (R. M.), Ontario - L6c 1n3 Canada	<u>View</u>	Registered

Brock & Son	s Construction Ltd.						
Active Waste	Active Waste class listing						
Waste Class	Waste class name	Primary Characteristic	Physical State	Specific Gravity			
252 L	WASTE OILS & LUBRICANTS	LIQUID INDUSTRIAL WASTE	Liquid	0.9			

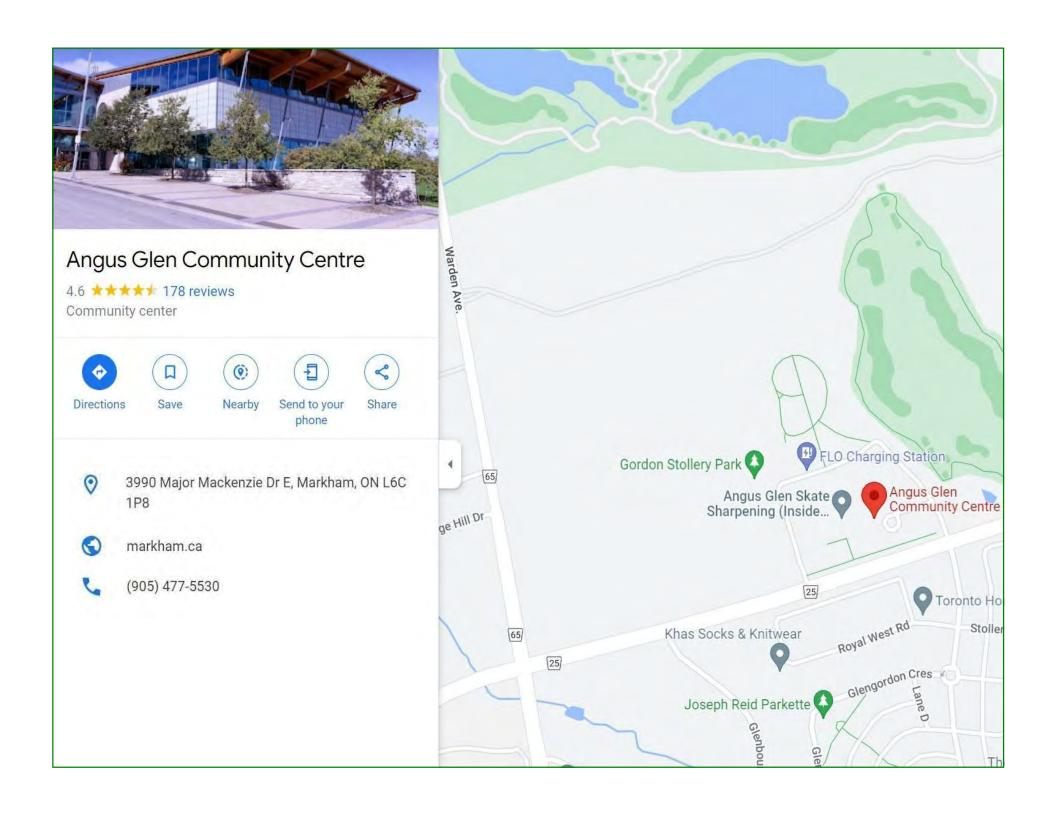


Generator number

ON4937871

Generator Number	Generator Name	Address	Waste Class	Status
ON4937871	City of Markham Recreation	Angus Glen Comm. Centre, 3990 Major Mackenzie Dr. E Markham, York (R. M.), Ontario - L6c 1p8 Canada	<u>View</u>	Registered

Oity Of Marki	nam Recreation						
Active Waste class listing							
Waste Class	Waste class name	Primary Characteristic	Physical State	Specific Gravity			
135 C	REACTIVE ANION WASTES	CORROSIVE	Liquid	1.2			
252 L	WASTE OILS & LUBRICANTS	LIQUID INDUSTRIAL WASTE	Liquid	0.91			
312 P	PATHOLOGICAL WASTES	PATHOLOGICAL	Solid				



Kennedy Road Study Area

Ontario Waste Generator (GEN) Database Records

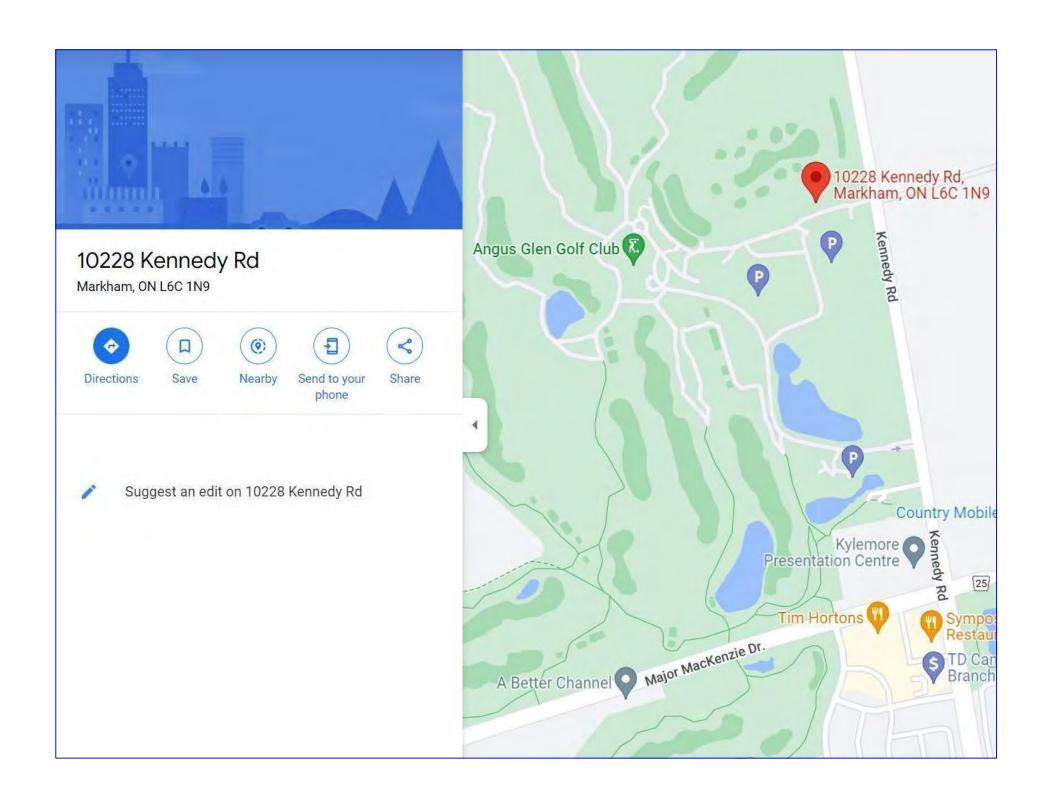
Generator Number	Registered Generator Name	Address	City	Postal Code	Waste Class	Waste Class Name	Waste Characteristic
ON1839100	Gates of Markham Limited / Angus Glen Golf	10228 Kennedy Road	Markham	L6C 1N9	221	LIGHT FUELS	IGNITABLE
ON1839100	Gates of Markham Limited / Angus Glen Golf	10228 Kennedy Road	Markham	L6C 1N9	213 L	PETROLEUM DISTILLATES	IGNITABLE
ON1839100	Gates of Markham Limited / Angus Glen Golf	10228 Kennedy Road	Markham	L6C 1N9	213 T	PETROLEUM DISTILLATES	LEACHATE TOXIC
ON1839100	Gates of Markham Limited / Angus Glen Golf	10228 Kennedy Road	Markham	L6C 1N9	252 L	WASTE OILS & LUBRICANTS	LIQUID INDUSTRIAL WASTE

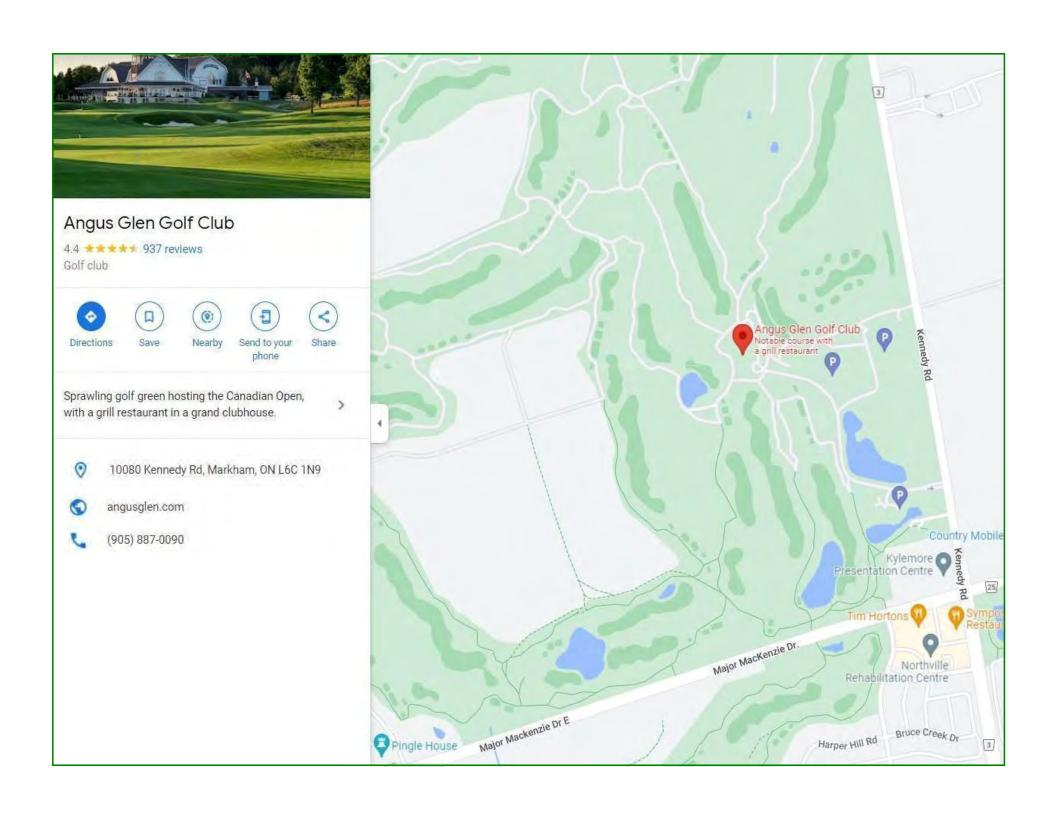
Generator number

ON1839100

Generator Number	Generator Name	Address	Waste Class	Status
ON1839100	GATES OF MARKHAM LIMITED/ANGUS GLEN GOLF	10228 Kennedy Road Markham, York (R. M.), Ontario - L6c 1n9 Canada	<u>View</u>	Registered

Active Waste	e class listing			
Waste Class	Waste class name	Primary Characteristic	Physical State	Specific Gravit
213 T	PETROLEUM DISTILLATES	LEACHATE TOXIC	Liquid	0.78
221 I	LIGHT FUELS	IGNITABLE	Liquid	0.78
252 L	WASTE OILS & LUBRICANTS	LIOUID INDUSTRIAL WASTE	Liauid	0.78





Water Well Records Friday, November 05, 2021 2:19:13 PM

TOWNSHIP CON LOT	UTM	DATE CNTR	CASING DIA	WATER	PUMP TEST	WELL USE	SCREEN	WELL	FORMATION
MARKHAM TOWN (MARKHA	17 633466 4861552 W	2010/08 6032						7150735 (Z108907) A068253 A	0025
MARKHAM TOWN (MARKHA	17 633455 4861602 W	2009/11 6032	1.97			МО		7137567 (Z108621) A068253	SAND SLTY SILT 0015 GREY SILT SNDY 0015 BRWN SAND SLTY 0021 GREY SILT SNDY 0021
MARKHAM TOWN (MARKHA	17 632687 4863134 W	2013/08 5459				NU		7208224 (Z168219) A	
MARKHAM TOWN (MARKHA	17 632640 4862901 W	2014/05 7472	2.04			МО	0023 10	7224871 (Z189533) A163625	BRWN LOAM SILT LOOS 0005 BRWN SILT FSND PCKD 0015 BRWN FSND GRVL PCKD 0033
MARKHAM TOWN (MARKHA	17 632440 4862460 W	2014/05 7472	0.75			МО	0016 10	7224877 (Z189522) A163652	BRWN LOAM SILT LOOS 0005 BRWN SILT FSND PCKD 0015 BRWN FSND GRVL PCKD 0026
MARKHAM TOWN (MARKHA	17 632695 4862628 W	2014/05 7472	2.04			МО	0023 10	7224878 (Z189521) A163651	BRWN LOAM SILT LOOS 0005 BRWN SILT F5ND PCKD 0015 BRWN F5ND GRVL PCKD 0035
MARKHAM TOWN (MARKHA	17 632628 4862297 W	2014/05 7472	0.75			МО	0025 1	7224879 (Z189520) A163654	BRWN LOAM SILT LOOS 0005 BRWN SILT FSND PCKD 0015 BRWN FSND GRVL PCKD 0026
MARKHAM TOWN (MARKHA	17 632785 4862154 W	2014/05 7472	2.04			МО	0056 10	7224880 (Z189519) A163655	BRWN LOAM SILT LOOS 0005 BRWN SILT FSND PCKD 0015 BRWN FSND GRVL PCKD 0030 GREY SILT FSND DNSE 0066
MARKHAM TOWN (MARKHA	17 632646 4861509 W	2014/05 7472	2.04			МО	0023 10	7224883 (Z189540) A166019	BRWN LOAM SILT LOOS 0005 BRWN SILT FSND PCKD 0015 BRWN FSND GRVL PCKD 0030 GREY SILT FSND DNSE 0033
MARKHAM TOWN (MARKHA	17 632552 4861976 W	2014/05 7472	2.04			МО	0023 10	7224891 (Z189517) A163657	BRWN LOAM SILT LOOS 0005 BRWN SILT FSND PCKD 0015 BRWN FSND GRVL PCKD 0033
MARKHAM TOWN (MARKHA	17 633077 4862769 W	2014/07 7230						7226765 (C26684) A153726 P	
MARKHAM TOWN (MARKHA	17 633222 4861212 W	2014/09 7360	0.75	UT 0011		МО	0035 5	7230120 (Z187267) A167940	BRWN SAND LTCL 0020 GREY SAND SILT 0040
MARKHAM TOWN (MARKHA	17 632739 4862956 W	2015/03 6809						7260112 (C29950) A177532 P	

TOWNSHIP CON LOT	UTM	DATE CNTR	CASING DIA	WATER	PUMP TEST	WELL USE	SCREEN	WELL	FORMATION
MARKHAM TOWN (MARKHA	17 632653 4862166 W	2014/05 7472	2.04			МО	0023 10	7224890 (Z189518) A163653	BRWN LOAM SILT LOOS 0005 BRWN SILT FSND PCKD 0015 BRWN FSND GRVL PCKD 0033
MARKHAM TOWN (MARKHA 04 003	17 632960 4861474 W	2005/09 1663	6.25	FR 0030	15/22/54/1:20	DO	0030 2	6929528 (Z36748) A023460	BRWN CLAY 0001 BRWN SAND GRVL STNS 0002 GREY CLAY GRVL STNS 0025 BLUE CLAY 0030 GREY MSND 0031 GREY FSND SILT 0038 BLUE CLAY 0040
MARKHAM TOWN (MARKHA 04 020	17 632703 4860955 W	2006/04 1663	2.46	FR 0243	105//15/1:0	DO	0243 5	6930332 (Z36806) A042046	BRWN CLAY GRVL 0026 GREY CLAY GRVL 0086 BRWN MSND 0091 GREY CLAY SILT SAND 0118 GREY CLAY SILT 0219 GREY CLAY GRVL 0243 BRWN MSND 0248 BRWN FSND SILT 0266 GREY CLAY STNS GRVL 0280
MARKHAM TOWN (MARKHA 04 020	17 633021 4860841 W	2006/05 5459	5					6930577 (Z35892) A032905 A	
MARKHAM TOWN (MARKHA 04 020	17 633072 4860867 W	2006/12 3108				NU		7039919 (Z30633) A	
MARKHAM TOWN (MARKHA 04 021	17 632744 4861433 W	2008/05 1350	6.13	FR 0088	18/46/16/1:	DO		7106315 (Z76178) A071732	BRWN CLAY 0007 GREY CLAY SAND 0040 GREY GRVL CLAY 0068 BRWN SILT SAND 0088 BRWN SAND 0094
MARKHAM TOWN (MARKHA 04 021	17 632862 4861174 W	2008/01 5459			///:			7102254 (Z75605) A063170 A	
MARKHAM TOWN (MARKHA 04 023	17 632587 4862028 W	2004/11 5459	6.11		11/165/10/1:	DO	0310 6	6928626 (Z16081) A022179	BRWN CLAY SAND STNS 0032 GREY CLAY STNS 0081 GREY CLAY SILT 0186 GREY CLAY SNDY 0224 GREY CLAY STNS 0234 GREY CLAY SILT 0272 GREY SAND STNS 0321
MARKHAM TOWN (MARKHA 05 020	17 633532 4861119 W	2007/06 4102			///:			7047516 (Z63433) A	
MARKHAM TOWN (MARKHA 05 020	17 633524 4861114 W	2007/06 4102			///:			7047517 (Z63435) A	
MARKHAM TOWN (MARKHA CON 04 019	17 633131 4860770 W	1987/10 5459		FR 0005	/1/10/6:0	DO		6919178 (NA)	BRWN FILL 0006 BRWN CLAY 0015 BLUE CLAY STNS 0035 BLUE CLAY SOFT 0045 GREY GRVL 0082
MARKHAM TOWN (MARKHA CON 04 019	17 633150 4860786 W	1966/04 5420	5	FR 0189	48/75/5/5:0	DO	0190 4	6903329 ()	LOAM 0002 BRWN CLAY BLDR 0045 BLUE CLAY STNS 0080 BLUE CLAY 0173 GRVL MSND CLAY 0189 GREY FSND 0194
MARKHAM TOWN (MARKHA CON 04 019	17 633095 4860833 W	1968/08 5420	5	FR 0185	68/168/9/10:0	DO	0185 8	6908770 ()	BRWN CLAY STNS 0018 HPAN BLDR 0065 BLUE CLAY STNS 0115 HPAN 0135 BLUE CLAY 0172 GRVL SILT 0174 BLUE CLAY 0185 MSND GRVL 0189 MSND GRVL 0192 SILT 0196
MARKHAM TOWN (MARKHA CON 04 020	17 633045 4860813 W	1968/05 5420	5	FR 0198	70/180/4/4:0	DO	0198 4	6908799 ()	PRDG 0044 STNS CLAY 0065 GRVL CLAY 0067 BLUE CLAY STNS 0198 MSND 0202
MARKHAM TOWN (MARKHA CON 04 020	17 632815 4860833 W	1971/07 5459	6	FR 0216	85/130/10/1:0	DO	0216 4	6910649 ()	BLUE CLAY BLDR 0080 BLUE CLAY MSND 0216 BLUE MSND 0220
MARKHAM TOWN (MARKHA CON 04 020	17 632895 4860993 W	1972/10 5459	30	FR 0018	17///:	DO		6911356 ()	BLCK LOAM 0002 BRWN CLAY SAND 0012 BRWN SAND 0018 BRWN GRVL 0023

TOWNSHIP CON LOT	UTM	DATE CNTR	CASING DIA	WATER	PUMP TEST	WELL USE	SCREEN	WELL	FORMATION
MARKHAM TOWN (MARKHA CON 04 020	17 632830 4860838 W	1989/06 5459	6	FR 0199	/199/25/2:0	DO	0199 6	6920494 (58337)	BRWN CLAY SNDY 0007 GREY CLAY SNDY 0048 GREY CLAY SLTY 0091 GREY STNS SAND 0092 GREY CLAY SLTY 0114 GREY CLAY SNDY 0162 GREY SAND SLTY 0163 GREY CLAY SLTY 0197 GREY SAND CLN 0208 GREY CLAY SNDY 0220
MARKHAM TOWN (MARKHA CON 04 020	17 632945 4861073 W	1973/04 5459	6	FR 0118	40/80/4/3:30	DO	0129 6	6911436 ()	BRWN CLAY 0018 BLUE CLAY STNS 0103 SAND CLAY 0118 SAND 0130
MARKHAM TOWN (MARKHA CON 04 020	17 632995 4861093 W	1973/04 5459	6	FR 0108	40/75/5/2:0	DO	0134 4	6911437 ()	BRWN CLAY 0018 BLUE CLAY STNS 0108 SAND 0134
MARKHAM TOWN (MARKHA CON 04 020	17 633010 4861168 W	1988/09 5459	6	FR 0210	30/216/15/4:0	DO	0210 6	6919813 (37773)	BRWN CLAY STNS 0024 GRVL 0035 BLUE CLAY STNS 0068 BLUE CLAY SOFT 0180 BLUE CLAY STNS 0210 SAND CSND 0216
MARKHAM TOWN (MARKHA CON 04 020	17 632895 4861043 W	1973/06 5459	30	UK 0008	7//3/:	DO		6911552 ()	LOAM 0002 BRWN SAND 0008 BRWN SAND 0014 CLAY 0015
MARKHAM TOWN (MARKHA CON 04 020	17 632975 4861003 W	1980/07 5459	6	FR 0156	45/145/10/:	DO	0150 6	6915726 ()	BLCK LOAM 0002 BRWN CLAY SOFT 0019 BLUE CLAY STNS 0023 BLUE CLAY SOFT 0099 BLUE CLAY SAND SOFT 0110 BLUE CLAY HARD 0150 BLUE SAND 0156
MARKHAM TOWN (MARKHA CON 04 020	17 632926 4861060 W	1991/10 5459			//5/2:0	IR		6921661 (85092) A	BLCK LOAM 0002 BRWN CLAY STNS SNDY 0012 GREY CLAY STNS 0110 GREY CLAY SNDY 0127 GREY SAND SILT 0137 GREY CLAY SNDY
MARKHAM TOWN (MARKHA CON 04 020	17 632915 4861043 W	1981/04 5459	6	FR 0156	75/150/10/:	DO	0157 3	6916005 ()	BLCK LOAM 0002 BRWN CLAY STNS 0020 BLUE CLAY GRVL 0045 BLUE CLAY HARD 0082 BLUE CLAY SOFT 0144 BLUE FSND 0156 BRWN SAND 0160
MARKHAM TOWN (MARKHA CON 04 020	17 633056 4861042 W	1975/06 5459	6	FR 0178	55/175/6/3:0	DO	0179 3	6912796 ()	LOAM 0002 BRWN CLAY 0017 BLUE CLAY 0045 BLUE CLAY 0140 BLUE CLAY 0178 BLUE MSND 0182
MARKHAM TOWN (MARKHA CON 04 020	17 632771 4861007 W	1975/10 5459	6	UK 0096	39/105/5/4:0	DO	0103 6	6912948 ()	BRWN CLAY 0007 BRWN SAND GRVL 0028 BLUE CLAY STNS 0096 BLUE FSND 0109
MARKHAM TOWN (MARKHA CON 04 020	17 632855 4861033 W	1973/11 5459	6	FR 0092	45/105/20/1:30	DO	0098 6	6911851 ()	BRWN CLAY 0022 BLUE CLAY STNS 0092 SAND 0105
MARKHAM TOWN (MARKHA CON 04 020	17 633066 4861071 W	1974/04 5459	6	FR 0128	30/120/10/3:0	DO	0128 4	6912460 ()	BRWN CLAY 0016 BLUE CLAY 0128 BLUE FSND 0132
MARKHAM TOWN (MARKHA CON 04 020	17 633059 4860807 W	1974/07 5459	6	FR 0193	87/205/25/1:30	DO	0201 4	6912312 ()	BRWN CLAY 0012 BLUE CLAY STNS 0183 BLUE SAND 0186 FSND 0191 CLAY 0193 GREY SAND 0205
MARKHAM TOWN (MARKHA CON 04 020	17 633135 4860833 W	1973/10 5459	6	FR 0097	22/100/5/3:0	DO	0096 7	6911661 ()	BRWN CLAY 0018 BLUE CLAY STNS 0097 FSND 0104
MARKHAM TOWN (MARKHA CON 04 020	17 632642 4860954 W	1985/08 5459	6	FR 0198	38/200/40/3:0	DO	0204 6	6917886 ()	LOAM DKCL 0004 BRWN CLAY 0016 BLUE CLAY HARD 0078 BLUE CLAY STNS 0110 BLUE CLAY SOFT 0198 BLUE SAND MGRD 0210
MARKHAM TOWN (MARKHA CON 04 020	17 633036 4861130 W	1966/08 1413	5	FR 0124	25/73/10/2:0	DO	0120 4	6903360 ()	BLUE CLAY STNS 0103 FSND 0106 BLUE MSND 0107 FSND 0118 CSND 0124
MARKHAM TOWN (MARKHA CON 04 020	17 632957 4861038 W	1994/09 5459	6	FR 0160	55/160/10/1:30	DO	0162 6	6922877 (141527)	BRWN CLAY HARD 0014 GREY CLAY STNS 0021 GREY CLAY HARD 0048 GREY CLAY SAND 0130 GREY CLAY SOFT 0147 GREY CLAY SAND SOFT 0160 GREY SAND 0168

TOWNSHIP CON LOT	UTM	DATE CNTR	CASING DIA	WATER	PUMP TEST	WELL USE	SCREEN	WELL	FORMATION
MARKHAM TOWN (MARKHA CON 04 020	17 632964 4860763 W	2016/09 4102						7272281 (Z135977) A	
MARKHAM TOWN (MARKHA CON 04 020	17 633089 4860845 W	1964/03 5420	34	FR 0021	4///:	DO		6903351 ()	LOAM 0001 BRWN CLAY 0009 BLUE CLAY STNS 0021 GRVL MSND 0025
MARKHAM TOWN (MARKHA CON 04 020	17 632892 4861033 W	2011/05 5459	6		9/31/76/1:	DO	0249 3	7165968 (Z115955) A102810	BRWN SAND SOFT 0010 GREY GRVL SAND SLTY 0022 GREY FSND SILT SOFT 0155 GREY MSND SILT SOFT 0161 GREY CLAY SILT SOFT 0245 GREY GRVL FSND LOOS 0252
MARKHAM TOWN (MARKHA CON 04 020	17 632866 4861066 W	1975/10 5459	6	UK 0138	52/135/15/4:0	DO	0138 3	6912962 ()	BRWN CLAY 0014 BRWN GRVL 0025 BLUE CLAY 0115 BLUE SAND 0117 BLUE CLAY 0121 BLUE FSND 0135 BLUE CLAY SAND 0138 BLUE SAND GRVL 0141
MARKHAM TOWN (MARKHA CON 04 020	17 632875 4861043 W	1976/07 5459	6	FR 0097	56/105/20/3:30	DO	0105 3	6913438 ()	BRWN CLAY 0007 BRWN SAND CLAY 0026 BLUE CLAY STNS 0061 BLUE CLAY HARD 0097 GREY CGVL 0110
MARKHAM TOWN (MARKHA CON 04 020	17 633055 4861023 W	1975/12 5459	6	FR 0116	60/95/8/3:30	DO	0115 3	6913336 ()	FILL 0003 BRWN CLAY STNS 0026 BLUE CLAY HARD 0040 BLUE CLAY SOFT 0116 BLUE CSND 0118
MARKHAM TOWN (MARKHA CON 04 020	17 633031 4861033 W	2009/10 5459	6	FR 0129	68/79/10/1:0	DO	0123 6	7134478 (Z101426) A075281	BRWN TILL HARD 0018 GREY CLAY SILT STNS 0110 BRWN FSND LOOS 0130
MARKHAM TOWN (MARKHA CON 04 021	17 632595 4861063 W	1978/10 1350	6	FR 0181	80/185/3/2:0	ST DO	0187 5	6914819 ()	YLLW CLAY 0030 GREY SILT CLAY SOFT 0052 GREY SILT 0055 GREY CLAY 0110 GREY CLAY GRVL STNS 0181 GREY FSND 0192
MARKHAM TOWN (MARKHA CON 04 021	17 632656 4861095 W	1974/06 5459	6	FR 0203	71/195/6/4:0	DO	0203 3	6912303 ()	LOAM 0002 BRWN CLAY 0020 BLUE CLAY STNS 0147 GRVL 0148 BLUE CLAY 0203 SAND 0206
MARKHAM TOWN (MARKHA CON 04 021	17 633015 4861263 W	1966/03 5420	5	FR 0174	50/160/4/20:0	DO	0173 4	6903368 ()	PRDG 0030 BLUE CLAY STNS 0080 BLUE CLAY 0120 BLUE CLAY STNS 0174 CSND GRVL 0177
MARKHAM TOWN (MARKHA CON 04 021	17 632826 4861474 W	1992/06 3903	6	FR 0120	44/101/7/6:0	со	0115 5	6921955 (104234)	BRWN GRVL CLAY LYRD 0020 GREY CLAY STNS HARD 0098 GREY SAND FSND LOOS 0120
MARKHAM TOWN (MARKHA CON 04 021	17 632969 4861486 W	1999/07 3108	6 5	FR 0108	44/108/30/1:30	DO	0108 9	6924955 (188976)	BRWN CLAY STNS 0018 BLUE CLAY GRVL STNS 0055 BLUE CLAY GRVL 0096 BLUE CLAY SAND 0102 BLUE SAND 0118
MARKHAM TOWN (MARKHA CON 04 021	17 632972 4861586 W	1996/05 3108	6 5	FR 0188	35/195/12/4:0	DO	0191 6	6923597 (156509)	BRWN CLAY GRVL 0025 BLUE CLAY GRVL 0079 BLUE CLAY HARD 0115 BLUE CLAY SOFT 0118 BLUE CLAY HARD 0163 GREN CLAY 0188 FSND 0197
MARKHAM TOWN (MARKHA CON 04 021	17 633003 4861400 W	1985/04 3108	6	FR 0100	55/115/10/3:0	DO	0115 3	6917614 ()	BRWN CLAY 0005 BRWN SAND GRVL 0018 BLUE CLAY GRVL STNS 0038 BLUE CLAY SNDY 0089 BLUE SAND 0118
MARKHAM TOWN (MARKHA CON 04 022	17 632828 4861772 W	1961/11 4813	5	FR 0072	10/60/6/3:0	DO		6903369 ()	BLCK LOAM 0003 BRWN CLAY 0027 GRVL 0072 STNS MSND 0096 GRVL 0103
MARKHAM TOWN (MARKHA CON 04 022	17 632775 4861691 W	2012/09 1413	6.25	FR 0146	48/130/30/1:	DO	0143 3	7189685 (Z154124) A132724	BRWN SAND CLAY TILL 0005 BRWN CLAY HARD 0022 GREY CLAY STNS HARD 0038 BRWN SAND MGRD 0042 GREY CLAY HARD DNSE 0137 BLCK SAND GRVL CLN 0146
MARKHAM TOWN (MARKHA CON 04 023	17 632761 4861696 W	1998/08 1413	6	FR 0042	6/37/14/1:0	DO ST	0039 3	6924547 (188839)	BRWN CLAY DNSE 0008 BRWN CLAY SAND GRVL 0037 BRWN SAND MGRD 0042

TOWNSHIP CON LOT	UTM	DATE CNTR	CASING DIA	WATER	PUMP TEST	WELL USE	SCREEN	WELL	FORMATION
MARKHAM TOWN (MARKHA CON 04 023	17 632632 4862887 W	1996/02 1413	6	FR 0156	12/140/50/1:0	DO	0149 7	6923540 (166535)	BLCK LOAM SOFT 0002 BRWN SAND SOFT 0010 BRWN CLAY STNS HARD 0037 GREY CLAY STNS HARD 0117 GREY CLAY DNSE 0146 GREY SAND STNS CLN 0156
MARKHAM TOWN (MARKHA CON 04 023	17 632388 4861997 W	2017/08 7215						7306222 (C38955) A212527 P	
MARKHAM TOWN (MARKHA CON 04 023	17 632437 4861911 W	2019/05 7464						7338170 (C42859) A250701 P	
MARKHAM TOWN (MARKHA CON 04 024	17 632705 4862582 W	1994/05 3108	6	FR 0215	43/150/45/1:0	DO	0221 7	6922583 (143793)	LOAM 0003 BRWN CLAY SAND 0019 BRWN CLAY GRVL 0022 BLUE CLAY 0179 BLUE CLAY SAND 0215 BLUE SAND 0230
MARKHAM TOWN (MARKHA CON 04 025	17 632399 4863018 W	1954/06 4529	6 4	FR 0149 FR 0327	60/200/8/9:0	ST DO		6903370 ()	PRDG 0149 GREY FSND CLAY 0187 GREY CLAY STNS 0230 GREY CLAY MSND 0325 SHLE 0327
MARKHAM TOWN (MARKHA CON 04 025	17 632491 4863095 W	1960/04 1622	5					6903371 () A	LOAM 0001 BRWN CLAY 0022 BLUE CLAY GRVL 0205
MARKHAM TOWN (MARKHA CON 04 025	17 632508 4863076 W	1960/05 1622	5	FR 0070	43/83/18/15:0	ST DO	0075 8	6903373 ()	LOAM 0001 BRWN CLAY 0022 BLUE CLAY GRVL 0070 CSND 0083
MARKHAM TOWN (MARKHA CON 04 025	17 632255 4862862 W	2019/02 7230	2.04	UT 0017	///:	MT	0015 10	7331793 (Z304549) A265038	BRWN FILL BSLT GRVL 0002 GREY SILT SAND GRVL 0007 BRWN TILL GRVL DNSE 0025
MARKHAM TOWN (MARKHA CON 04 025	17 632415 4863023 W	1978/10 5459	6	FR 0165	25/165/40/1:0	DO	0165 3	6914855 ()	BRWN CLAY STNS 0011 GREY STNS 0019 BLUE CLAY STNS 0159 GREY SAND STNS 0170
MARKHAM TOWN (MARKHA CON 04 025	17 632615 4863083 W	1978/07 5459	6	FR 0158	26/158/40/1:0	DO	0158 3	6915049 ()	BRWN CLAY STNS FILL 0003 BRWN CLAY STNS 0006 GREY STNS SAND 0012 BRWN CLAY STNS 0023 BLUE CLAY STNS 0156 GREY SAND CLN CGRD 0165
MARKHAM TOWN (MARKHA CON 05 019	17 633292 4860941 W	1962/05 3414	4	FR 0047	12/44/5/8:0	DO		6903545 ()	CLAY MSND STNS 0001 GREY CLAY BLDR 0047 GRVL 0048
MARKHAM TOWN (MARKHA CON 05 019	17 633482 4860995 W	1965/10 5420	5	FR 0094	22/90/12/4:0	DO	0092 4	6903552 ()	CLAY BLDR 0055 CLAY MSND STNS 0092 GRVL MSND 0096
MARKHAM TOWN (MARKHA CON 05 019	17 633205 4860797 W	1966/02 5420	5	FR 0102	30/55/14/15:0	DO	0098 4	6903553 ()	CLAY BLDR 0045 CLAY STNS 0102 MSND 0104
MARKHAM TOWN (MARKHA CON 05 019	17 633265 4860803 W	1968/06 5420	5	FR 0120	31/110/4/8:0	DO	0120 8	6908769 ()	PRDG 0023 BLUE CLAY STNS 0038 BLUE CLAY 0110 BLUE CLAY BLDR 0120 MSND SILT GRVL 0130
MARKHAM TOWN (MARKHA CON 05 019	17 633235 4860783 W	1968/05 5420	34	FR 0030	///:	DO		6908789 ()	LOAM 0001 BRWN CLAY 0011 BLUE CLAY BLDR 0034
MARKHAM TOWN (MARKHA CON 05 020	17 633290 4861044 W	1964/02 4610	5 5	FR 0176 FR 0205	22/190/4/5:0	DO	0201 7	6903563 ()	LOAM 0001 MSND CLAY 0008 HPAN BLDR 0071 BLUE CLAY GRVL 0175 MSND CLAY 0205 MSND GRVL 0208 SHLE 0235
MARKHAM TOWN (MARKHA CON 05 020	17 633492 4861138 W	1975/09 5459	6	UK 0119	35/100/25/3:0	DO	0120 3	6912961 ()	LOAM 0002 BRWN CLAY 0008 STNS 0010 BLUE CLAY 0085 BLUE GRVL SAND 0090 BLUE CLAY 0119 BLUE CSND 0123

TOWNSHIP CON LOT	UTM	DATE CNTR	CASING DIA	WATER	PUMP TEST	WELL USE	SCREEN	WELL	FORMATION
MARKHAM TOWN (MARKHA CON 05 020	17 632865 4860808 W	1991/05 3108	6	FR 0188	96/185/50/2:0	DO	0189 4	6921447 (74245)	LOAM 0001 BRWN CLAY GRVL 0014 BLUE CLAY SAND 0067 BLUE CLAY HARD 0107 BLUE CLAY GRVL 0114 SAND 0115 BLUE CLAY HARD 0158 SAND 0159 BLUE CLAY SOFT 0188 SAND 0193
MARKHAM TOWN (MARKHA CON 05 020	17 633235 4861043 W	1979/08 5459	6	FR 0202	/202/40/3:0	DO	0202 6	6915451 ()	BRWN CLAY 0011 GREY SAND STNS 0016 BRWN CLAY STNS 0027 BLUE CLAY STNS 0126 BLUE CLAY 0135 BLUE CLAY SAND 0190 GREY SAND STNS 0194 BLUE CLAY STNS 0199 GREY STNS SAND CLN 0213
MARKHAM TOWN (MARKHA CON 05 020	17 633322 4861230 W	1967/11 5420	5	FR 0155	20/80/9/3:0	DO	0155 4	6903572 ()	CLAY 0118 MSND 0159
MARKHAM TOWN (MARKHA CON 05 020	17 633322 4860982 W	1965/07 5420	5	FR 0066	13/22/4/6:0	DO		6903570 ()	LOAM 0002 CLAY BLDR 0045 BLUE CLAY 0066 CLAY 0076
MARKHAM TOWN (MARKHA CON 05 020	17 633277 4861242 W	1965/06 5420	5					6903569 () A	CLAY BLDR 0055 CLAY MSND 0175 MSND CLAY 0176 GRVL MSND CLAY 0210
MARKHAM TOWN (MARKHA CON 05 020	17 633362 4861203 W	1965/01 5420	5	FR 0176	40/175/4/20:0	DO	0175 4	6903568 ()	LOAM 0002 BRWN CLAY MSND STNS 0040 BLUE CLAY STNS 0065 BLUE CLAY MSND 0120 HPAN MSND 0167 BLUE CLAY 0176 MSND 0179
MARKHAM TOWN (MARKHA CON 05 020	17 633443 4861165 W	1964/10 4813	5	FR 0108	50/101/14/6:0	DO	0112 4	6903567 ()	CLAY STNS 0030 BLUE CLAY 0090 SILT 0108 MSND 0116
MARKHAM TOWN (MARKHA CON 05 020	17 633335 4861263 W	1969/07 3414	6 4	SA 0138	35/45/10/3:0	DO	0134 4	6909326 ()	CLAY 0002 BRWN CLAY 0012 FSND 0040 MSND 0080 BLDR GRVL CLAY 0135 MSND 0138
MARKHAM TOWN (MARKHA CON 05 020	17 633272 4861066 W	1963/05 5420	5	FR 0183	25/185/2/7:0	DO	0183 4	6903565 ()	CLAY STNS 0007 BLDR CLAY 0050 CLAY STNS 0137 FSND 0183 MSND 0187
MARKHAM TOWN (MARKHA CON 05 020	17 633196 4861112 W	1962/11 3414	4	FR 0070	32/66/4/20:0	DO		6903562 ()	CLAY STNS 0029 CLAY MSND 0038 BLUE CLAY 0054 CLAY GRVL 0070
MARKHAM TOWN (MARKHA CON 05 020	17 633130 4860944 W	2004/02 5459	5.90	FR 0141	150///:	DO		6927778 (Z05072) A004963	BRWN SAND STNS SOFT 0025 GREY GRVL FSND LOOS 0080 GREY FSND SILT LOOS 0130 GREY CLAY SOFT STNY 0141 GREY GRVL FSND LOOS 0144
MARKHAM TOWN (MARKHA CON 05 020	17 633265 4860995 W	2004/04 5459				NU		6927780 (Z05044) A004922 A	
MARKHAM TOWN (MARKHA CON 05 020	17 633290 4861003 W	2004/04 5459				NU		6927781 (Z05043) A004921 A	
MARKHAM TOWN (MARKHA CON 05 020	17 633229 4860973 W	1964/08 3519	5	FR 0002	40/50/4/8:0	DO		6903566 ()	LOAM 0002 HPAN 0110
MARKHAM TOWN (MARKHA CON 05 020	17 633295 4860863 W	1973/07 5459						6911559 ()	BRWN CLAY 0020 CLAY GRVL 0045 BLUE CLAY 0130 HPAN 0145 CLAY SILT GRVL 0155 CLAY SHLE 0160 BLUE SHLE 0200
MARKHAM TOWN (MARKHA CON 05 020	17 633135 4861123 W	1976/04 5459	6	FR 0125	40/125/12/:	DO	0127 6	6913631 ()	BRWN CLAY 0016 BLUE CLAY STNS 0114 BLUE CLAY FSND 0125 BLUE MSND 0134
MARKHAM TOWN (MARKHA CON 05 020	17 633264 4861241 W	1975/01 5459	6	FR 0160	20/140/10/3:30	DO	0165 3	6912760 ()	GREY CLAY STNS 0040 BLUE CLAY 0045 BLUE CLAY GRVL 0055 BLUE CLAY 0160 BLUE FSND 0168

TOWNSHIP CON LOT	UTM	DATE CNTR	CASING DIA	WATER	PUMP TEST	WELL USE	SCREEN	WELL	FORMATION
MARKHAM TOWN (MARKHA CON 05 020	17 633472 4861023 W	1974/06 5459	6	FR 0146	46/140/5/4:0	DO	0148 4	6912364 ()	PRDG 0032 BLUE CLAY STNS 0076 BLUE CLAY 0146 BLUE MSND 0152
MARKHAM TOWN (MARKHA CON 05 020	17 633217 4860916 W	1974/05 5459	6	FR 0127	32/125/5/2:0	DO	0128 4	6912318 ()	BRWN CLAY 0018 BLUE CLAY SAND STNS 0122 SAND 0127 SAND 0132
MARKHAM TOWN (MARKHA CON 05 020	17 633175 4860843 W	1982/06 2407	6	FR 0051	6/30/4/10:0	DO		6916470 ()	BLUE HPAN STNS SAND 0051
MARKHAM TOWN (MARKHA CON 05 020	17 633195 4861223 W	1973/09 5459	6	FR 0074	15/70/8/4:0	DO		6911860 ()	CLAY SAND 0020 CLAY STNS 0028 GRVL 0035 BLUE CLAY 0070 CLAY 0077
MARKHAM TOWN (MARKHA CON 05 020	17 633215 4861003 W	1968/03 4102	30	FR 0012	12//5/:	DO		6908773 ()	BRWN CLAY 0012 BRWN CLAY MSND 0015 BLUE CLAY 0040
MARKHAM TOWN (MARKHA CON 05 020	17 633175 4862023 W	1984/10 1413	6	FR 0137	36/60/16/3:30	DO	0131 6	6917251 ()	BRWN CLAY STNS HARD 0018 GREY CLAY STNS HARD 0090 GREY SILT SOFT 0092 BLUE CLAY DNSE 0110 GREY SILT SOFT 0120 GREY CSND CLN 0137
MARKHAM TOWN (MARKHA CON 05 020	17 633315 4861213 W	1970/11 3903	6	UK 0138	30/90/8/4:0	DO	0138 4	6910100 ()	BLCK CLAY MSND STNS 0006 YLLW CLAY STNS 0021 BLUE CLAY STNS 0065 STNS MSND 0067 BLUE CLAY SILT STNS 0115 GREY MSND GRVL 0142
MARKHAM TOWN (MARKHA CON 05 020	17 633255 4860863 W	1973/07 5459	6	FR 0127	32/80/15/3:0	DO	0130 3	6911557 ()	BRWN CLAY 0018 BLUE CLAY STNS 0127 CSND 0130
MARKHAM TOWN (MARKHA CON 05 020	17 633425 4861238 W	1990/12 5459	6			NU		6921413 (85034) A	LOAM 0002 BRWN CLAY STNY HARD 0012 GREY CLAY STNY HARD 0330
MARKHAM TOWN (MARKHA CON 05 020	17 633275 4861243 W	1972/05 5459	30	FR 0005	5///:	DO		6911441 ()	LOAM 0002 GRVL 0010 SAND STNS GRVL 0014
MARKHAM TOWN (MARKHA CON 05 020	17 633205 4861223 W	1973/05 5459	30	UK 0010	5///:	DO		6911440 ()	GRVL 0010 GRVL 0015 CSND 0017
MARKHAM TOWN (MARKHA CON 05 020	17 633140 4861013 W	1971/08 3903	6	UK 0128	40/60/8/8:0	DO	0132 3	6910415 ()	BRWN CLAY STNS 0021 BLUE CLAY STNS 0048 BLUE CLAY STNS 0128 GREY MSND GRVL 0135
MARKHAM TOWN (MARKHA CON 05 020	17 633264 4861034 W	1989/04 1591	6 6	FR 0180	42/115/5/2:0	DO		6920379 (58510)	GREY SAND 0015 GREY SILT 0130 GREY SAND 0145 GREY SILT 0180 GREY CGVL SLTY 0190 GREY SHLE 0300
MARKHAM TOWN (MARKHA CON 05 020	17 633455 4861223 W	1991/03 5459	6	FR 0158	///3:0	DO	0158 6	6921420 (85054)	BRWN CLAY SNDY 0014 GREY CLAY SAND STNS 0067 GREY CLAY SILT 0113 GREY SAND STNS 0119 GREY CLAY SILT 0147 GREY CLAY SAND STNS 0158 GREY SAND FSND 0164 GREY CLAY SAND STNS 0168 GREY CLAY SILT 0175
MARKHAM TOWN (MARKHA CON 05 020	17 633235 4860823 W	1973/07 5459	6	FR 0154	20/135/10/2:30	DO	0155 8	6911526 ()	BRWN CLAY 0022 BLUE CLAY 0154 FSND 0163
MARKHAM TOWN (MARKHA CON 05 020	17 633195 4861023 W	1983/05 5459	6	FR 0217	35/217/10/2:0	DO	0217 3	6917027 ()	BRWN CLAY 0005 BLUE CLAY STNS 0093 BLUE CLAY SILT 0111 GREY SAND STNS SILT 0137 BLUE CLAY SILT 0184 GREY SAND SILT 0205 WHIT CLAY STNS 0209 GREY SAND STNS CLN 0221
MARKHAM TOWN (MARKHA CON 05 021	17 633525 4861453 W	1971/02 1413						6910254 ()	BRWN SILT MSND STNS 0012 GREY SILT MSND CLAY 0080 GREY FSND SILT 0110 GREY MSND SILT 0132 GREY MSND SILT GRVL 0142 GREY MSND GRVL 0156 GREY CLAY SILT STNS 0195 GREY CLAY 0204 GREY CLAY SILT STNS 0212 GREY SHLE 0247

TOWNSHIP CON LOT	UTM	DATE CNTR	CASING DIA	WATER	PUMP TEST	WELL USE	SCREEN	WELL	FORMATION
MARKHAM TOWN (MARKHA CON 05 021	17 632824 4862520 W	2013/07 5459	2			NU		7206236 (Z168259) A	
MARKHAM TOWN (MARKHA CON 05 022	17 633294 4862156 W	1999/07 5459	6	FR 0334	-56/14/18/1:		0340 8	6924993 (195530)	BRWN CLAY STNS 0012 GREY CLAY STNS 0048 GREY CLAY SOFT 0070 GREY SAND CLAY 0090 GREY SAND GRVL 0095 GREY CLAY SAND 0116 GREY SAND GRVL 0121 BLUE CLAY SOFT 0139 GREY CLAY STNS 0221 GREY SAND 0228 GREY CLAY 0301 GREY SILT 0322 GREY CLAY 0340 GREY GRVL CMTD 0350 GREY ROCK 0350
MARKHAM TOWN (MARKHA CON 05 022	17 633345 4862164 W	1999/08 5459						6924962 (195532)	BRWN CLAY STNS 0014 GREY CLAY STNS 0058 BLUE CLAY SOFT 0076 GREY CSND 0080 GREY CLAY SAND 0093 GREY SAND CLAY 0113 GREY CLAY SOFT 0142 GREY SAND 0156 GREY CLAY STNS 0251 GREY CLAY SOFT 0303 GREY SILT 0318 GREY CSND 0324 GREY CLAY SAND 0340 GREY SAND CLAY 0349 GREY CSND 0355 BLCK SHLE 0361
MARKHAM TOWN (MARKHA CON 05 023	17 632931 4862070 W	2009/06 6809	2			MT	0025 5	7129457 (Z096744) A079818	BLCK LOAM 0001 BRWN CLAY SILT 0010 GREY SAND WBRG 0012 GREY SILT SAND BLDR 0030
MARKHAM TOWN (MARKHA CON 05 023	17 633315 4862177 W	2018/03 7221				NU		7309012 (Z272655) A	BRWN CLAY STNS SOFT 0011 GREY CLAY HARD 0073 GREY CLAY SILT SOFT 0096 GREY CLAY HARD 0220 GREY SAND FSND 0231 GREY CLAY HARD 0302 GREY CLAY SILT SOFT 0324 GREY CLAY TILL HARD 0358 GREY CLAY HARD 0418
MARKHAM TOWN (MARKHA CON 05 024	17 632984 4862809 W	1960/11 4623	10	FR 0030 FR 0156	3/95/27/50:0	DO	0172 6	6903577 ()	GRVL CLAY BLDR 0030 GRVL 0033 GRVL CLAY BLDR 0095 BLUE CLAY MSND 0156 MUCK MSND CLAY 0178 CSND 0184 CLAY STNS 0187
MARKHAM TOWN (MARKHA CON 05 024	17 632910 4862769 W	2012/09 5459	48					7190781 (Z159430) A	
MARKHAM TOWN (MARKHA CON 05 024	17 632781 4862677 W	1987/07 5459	8	FR 0154	/154/300/4:0	ST	0154 25	6919168 (09826)	BRWN CLAY SNDY 0007 GREY CLAY SNDS 0028 GREY CLAY SILT 0132 GREY CLAY SNDS 0146 GREY SAND CLN 0180
MARKHAM TOWN (MARKHA CON 05 025	17 632525 4863163 W	1988/10 3108	6	FR 0164	35//12/48:0	DO	0164 3	6919926 (26217)	LOAM 0003 BRWN CLAY 0007 SAND GRVL 0042 GRVL CLAY 0089 BLUE CLAY 0104 CLAY HPAN 0157 CLAY 0164 SAND 0167
MARKHAM VILLAGE 04 021	17 632866 4861176 W	2008/01 5459			///:			7102253 (Z75604) A063171 A	

TOWNSHIP CON LOT UTM DATE CNTR CASING DIA WATER PUMP TEST WELL USE SCREEN WELL FORMATION

SNDY SANDYOAPSTONE

Notes:

DRY DRY

UTM: UTM in Zone, Easting, Northing and Datum is NAD83; L: UTM estimated from Centroid of Lot; W: UTM not from Lot Centroid DATE CNTR: Date Work Completedand Well Contractor Licence Number

CASING DIA: .Casing diameter in inches

WATER: Unit of Depth in Fee. See Table 4 for Meaning of Code

HPAN HARDPAN

PUMP TEST: Static Water Level in Feet / Water Level After Pumping in Feet / Pump Test Rate in GPM / Pump Test Duration in Hour : Minutes

WELL USE: See Table 3 for Meaning of Code SCREEN: Screen Depth and Length in feet

WELL: WEL (AUDIT #) Well Tag . A: Abandonment; P: Partial Data Entry Only

FORMATION: See Table 1 and 2 for Meaning of Code

1. Core Material and Descriptive terms

Code	Description	Code	Description	Code	Description	Code	Description	Code	Description
BLDR	BOULDERS	FCRD	FRACTURED	IRFM	IRON FORMATION	PORS	POROUS	SOFT	SOFT
BSLT	BASALT	FGRD	FINE-GRAINED	LIMY	LIMY	PRDG	PREVIOUSLY DUG	SPST	SOAPSTONE
CGRD	COARSE-GRAINED	FGVL	FINE GRAVEL	LMSN	LIMESTONE	PRDR	PREV. DRILLED	STKY	STICKY
CGVL	COARSE GRAVEL	FILL	FILL	LOAM	TOPSOIL	QRTZ	QUARTZITE	STNS	STONES
CHRT	CHERT	FLDS	FELDSPAR	LOOS	LOOSE	QSND	QUICKSAND	STNY	STONEY
CLAY	CLAY	FLNT	FLINT	LTCL	LIGHT-COLOURED	QTZ	QUARTZ	THIK	THICK
CLN C	CLEAN	FOSS	FOSILIFEROUS	LYRD	LAYERED	ROCK	ROCK	THIN	THIN
CLYY	CLAYEY	FSND	FINE SAND	MARL	MARL	SAND	SAND	TILL	TILL
CMTD	CEMENTED	GNIS	GNEISS	MGRD	MEDIUM-GRAINED	SHLE	SHALE	UNKN	UNKNOWN TYPE
CONG	CONGLOMERATE	GRNT	GRANITE	MGVL	MEDIUM GRAVEL	SHLY	SHALY	VERY	VERY
CRYS	CRYSTALLINE	GRSN	GREENSTONE	MRBL	MARBLE	SHRP	SHARP	WBRG	WATER-BEARING
CSND	COARSE SAND	GRVL	GRAVEL	MSND	MEDIUM SAND	SHST	SCHIST	WDFR	WOOD FRAGMENTS
DKCL	DARK-COLOURED	GRWK	GREYWACKE	MUCK	MUCK	SILT	SILT	WTHD	WEATHERED
DLMT	DOLOMITE	GVLY	GRAVELLY	OBDN	OVERBURDEN	SLTE	SLATE		
DNSE	DENSE	GYPS	GYPSUM	PCKD	PACKED	SLTY	SILTY		
DRTY	DIRTY	HARD	HARD	PEAT	PEAT	SNDS	SANDSTONE		

PGVL PEA GRAVEL

2. Core Color 3. Well Use

Code	Description	Cod	de Description	1 Coc	de Description
WHIT	WHITE	DO	Domestic	OT	Other
GREY	GREY	ST	Livestock	TH	Test Hole
BLUE	BLUE	IR	Irrigation	DE	Dewatering
GREN	GREEN	IN	Industrial	MO	Monitoring
YLLW	YELLOW	CO	Commercial	MT	Monitoring TestHole
BRWN	BROWN	MN	Municipal		
RED	RED	PS	Public		
BLCK	BLACK	AC	Cooling And A	A/C	
BLGY	BLUE-GREY	NU	Not Used		

4. Water Detail

Code Description Code Description FR Fresh GS Gas SA Salty IR Iron SU Sulphur MN Mineral UK Unknown

Monday, November 08, 2021 Water Well Records 1:44:42 PM TOWNSHIP CON LOT UTM DATE CNTR CASING DIA WATER **PUMP TEST** WELL USE SCREEN WELL **FORMATION** MARKHAM TOWN 17 635278 2015/05 7383 2 TH 0010 10 7261032 4862040 W (Z208400) (MARKHA A179051 MARKHAM TOWN 17 635064 2006/05 6032 1.97 NU 0010 10 6930839 BRWN LOAM CLAY 0008 GREY TILL GRVL SAND 0020 (MARKHA 4861902 W (Z05116) A005200 2015/03 6809 MARKHAM TOWN 17 634793 7260145 (MARKHA 4862858 W (C29948) A177533 P 2014/09 7215 MARKHAM TOWN 17 634944 7250028 4862916 W (C26805) (MARKHA A169148 P MARKHAM TOWN 17 635099 2013/11 7230 7218632 4862019 W (MARKHA (C24338) A153753 P MARKHAM TOWN 17 635151 2013/09 6946 7209255 (MARKHA 4863208 W (C22383) A130259 P ///: 7103270 MARKHAM TOWN 17 635020 2008/01 5459 (MARKHA 4861722 W (Z75616) A063138 A MARKHAM TOWN 17 634311 2012/12 5459 2 7193828 (MARKHA 4864104 W (Z159485) _NO_TAG A MARKHAM TOWN 17 634799 2008/02 5459 ///: 7103271 (MARKHA 4861625 W (Z75617) A063139 A MARKHAM TOWN 17 634900 2008/06 6809 2 MO 7111114 BRWN LOAM 0002 BRWN SAND SILT 0017 GREY SAND WBRG (MARKHA 4862595 W (Z80083) 0025 A066770 MARKHAM TOWN 17 634733 2005/06 1663 6.21 FR 0102 85/122/17/1:0 DO 01715 6929295 BRWN CLAY 0016 BRWN CLAY GRVL STNS 0098 GREY SAND (Z24753) GRVL 0101 GREY CLAY GRVL 0115 GREY FSND 0130 GREY SAND (MARKHA 05 023 4863076 W A013038 GRVL 0138 GREY CLAY STNS 0168 GREY FSND 0177 GREY CLAY SILT 0200 MARKHAM TOWN 17 634705 2005/05 1413 6.25 FR 0043 10/33/16/1: DO 00423 6929074 BRWN CLAY SOFT 0010 BRWN SAND CLAY LYRD 0035 BRWN (Z27529) (MARKHA 06 025 4863735 W SAND 0045 A022617

6923713

(166663) A

MARKHAM TOWN

(MARKHA CON 05 019

17 635015

4861470 W

1996/09 3108

TOWNSHIP CON LOT	UTM	DATE CNTR	CASING DIA	WATER	PUMP TEST	WELL USE	SCREEN	WELL	FORMATION
MARKHAM TOWN (MARKHA CON 05 019	17 634979 4861462 W	1996/09 3108						6923715 (166661) A	
MARKHAM TOWN (MARKHA CON 05 020	17 634965 4861823 W	1999/02 5459	6 6	FR 0146	12/160/2/5:30	DO		6924816 (195444)	BRWN CLAY 0020 GREY CLAY STNS 0048 GREY CLAY 0098 GREY CLAY SILT 0099 GREN CLAY 0116 GREY CLAY 0140 GREY SHLE 0175
MARKHAM TOWN (MARKHA CON 05 020	17 635069 4861879 W	1999/11 5019						6925330 (212825) A	
MARKHAM TOWN (MARKHA CON 05 020	17 635069 4861879 W	1999/11 5019						6925331 (212824) A	
MARKHAM TOWN (MARKHA CON 05 020	17 634935 4861823 W	1979/11 1350	6	FR 0065	5/35/10/2:0	DO		6915314 ()	GREY CLAY 0018 GREY SILT CLAY STNS 0065 GREY GRVL HPAN 0080
MARKHAM TOWN (MARKHA CON 05 020	17 634995 4861743 W	1977/07 3109	30 30	FR 0016	12///:	DO		6914160 ()	LOAM 0002 BRWN CLAY STNY 0016 SAND GRVL 0036
MARKHAM TOWN (MARKHA CON 05 021	17 634870 4862249 W	1996/06 3108	6 5	FR 0110	31/72/90/1:30	IR	0116 15	6923625 (156508)	BRWN CLAY SAND GRVL 0032 BLUE CLAY GRVL 0110 BLUE SAND 0132
MARKHAM TOWN (MARKHA CON 05 021	17 634820 4861858 W	1993/03 3108	8 6	FR 0075	/75/80/12:30	IR	0077 15	6922233 (095350)	CLAY STNS FILL 0005 BLUE CLAY 0010 SAND 0020 SAND CLAY 0023 BLUE CLAY GRVL 0040 BLUE CLAY 0049 SAND GRVL 0092 SAND GRVL CLAY 0097 BLUE CLAY 0105
MARKHAM TOWN (MARKHA CON 05 021	17 634901 4862010 W	1995/12 5459	24			NU		6923480 (166860) A	
MARKHAM TOWN (MARKHA CON 05 021	17 634697 4861832 W	2016/06 7221	8			IR		7266025 (Z230666) A173475	
MARKHAM TOWN (MARKHA CON 05 021	17 634929 4861986 W	1994/08 3108	6	FR 0079	6/78/5/6:0	DO	0079 4	6922816 (143817)	LOAM 0003 BRWN CLAY GRVL 0034 BLUE CLAY 0079 SAND 0083 BLUE CLAY SAND 0085 BLUE CLAY 0195 BLUE SAND 0200 BLUE CLAY SAND 0226 BLUE CLAY HARD 0233 BLUE SHLE 0235
MARKHAM TOWN (MARKHA CON 05 021	17 634992 4861883 W	2010/02 1663	2			МО	0037 5	7141955 (Z110272) A095582	BRWN SAND GRVL FILL 0008 GREY CLAY 0010 YLLW CLAY SILT 0012 BRWN CLAY GRVL 0015 GREY SAND GRVL STNS 0018 GREY CLAY SAND LYRD 0023 GREY CLAY SILT SNDY 0042
MARKHAM TOWN (MARKHA CON 05 022	17 634680 4862296 W	1965/12 4813	7	FR 0138	50/70/20/4:0	ST DO	0142 8	6903576 ()	BRWN CLAY 0010 GREY CLAY 0036 BLDR CLAY 0100 BLUE CLAY 0138 GRVL 0150
MARKHAM TOWN (MARKHA CON 05 022	17 634750 4862522 W	1962/11 5420	34	FR 0009	10///:	ST DO		6903575 ()	LOAM 0001 YLLW CLAY 0008 GRVL 0025
MARKHAM TOWN (MARKHA CON 05 024	17 634752 4863093 W	1960/11 1413	5	FR 0100	60/70/8/3:0	ST DO		6903578 ()	BRWN CLAY 0015 BLUE CLAY STNS 0100 GRVL 0101
MARKHAM TOWN (MARKHA CON 05 024	17 634675 4863183 W	1968/09 5420						6908817 () A	LOAM 0001 BRWN CLAY 0015 BLUE CLAY 0055
MARKHAM TOWN (MARKHA CON 05 024	17 634750 4863135 W	5459						7340440 (Z304006) A	

TOWNSHIP CON LOT	UTM	DATE CNTR	CASING DIA	WATER	PUMP TEST	WELL USE	SCREEN	WELL	FORMATION
MARKHAM TOWN (MARKHA CON 05 026	17 634415 4863843 W	1983/08 4738						6916794 () A	BRWN CLAY SAND SOFT 0030 BRWN SAND LOOS 0032 GREY CLAY STNS MGRD 0126 GREY GRVL SAND LOOS 0128 GREY CLAY STNS MGRD 0277
MARKHAM TOWN (MARKHA CON 05 026	17 634335 4863823 W	1977/12 3109	30 24	FR 0033	10///12:0	DO		6914375 ()	LOAM 0002 BRWN CLAY SLTY 0010 FSND 0015 BLUE CLAY STNY 0032 GRVL 0035
MARKHAM TOWN (MARKHA CON 05 026	17 634355 4863803 W	1980/10 5459	6	FR 0119	10/119/40/2:0	DO	0119 3	6915745 ()	BRWN CLAY STNS 0006 BRWN CLAY SNDY 0022 BRWN CLAY STNS 0027 GREY SAND STNS 0030 BLUE CLAY STNS 0038 GREY SAND STNS 0049 BLUE CLAY SNDY 0098 BLUE CLAY SILT 0117 GREY SAND STNS 0124
MARKHAM TOWN (MARKHA CON 05 026	17 634415 4863843 W	1983/08 4738	6		0/20/10/2:0	DO	0101 3	6916795 ()	BRWN CLAY STNS SOFT 0011 BRWN SAND LOOS 0013 GREY CLAY SAND SOFT 0036 GREY GRVL CLAY LOOS 0038 GREY CLAY STNS HARD 0101 GREY SAND GRVL LOOS 0104
MARKHAM TOWN (MARKHA CON 05 026	17 634422 4863823 W	1988/05 5459	6	FR 0119	15/119/7/6:0	DO	0119 6	6919603 (NA)	BRWN CLAY 0013 GRVL 0020 SAND 0032 GREY CLAY 0098 GREY CLAY SAND 0113 GREY CLAY 0119 GREY CSND 0125
MARKHAM TOWN (MARKHA CON 05 026	17 634197 4863774 W	1992/08 5459	6	FR 0090	/20/20/2:30	DO	0090 3	6922053 (116141)	BRWN STNS SAND CLAY 0010 GREY CLAY STNS HARD 0062 GREY CLAY 0070 GREY CLAY SOFT 0090 GREY SAND MSND 0093
MARKHAM TOWN (MARKHA CON 05 026	17 634467 4863868 W	1993/10 5459						6922426 (58256) A	
MARKHAM TOWN (MARKHA CON 05 027	17 634455 4864343 W	1981/05 5459	6	FR 0125	60/120/15/4:0	DO	0123 3	6915993 ()	LOAM 0002 BRWN CLAY 0006 BLUE CLAY 0012 CLAY STNS 0028 PGVL 0033 CLAY SAND 0090 BLUE CLAY SOFT 0095 CLAY STNS 0117 GRVL 0125
MARKHAM TOWN (MARKHA CON 06 018	17 635267 4861523 W	1997/11 1663						6924236 (186427) A	
MARKHAM TOWN (MARKHA CON 06 018	17 635267 4861523 W	1997/11 1663						6924243 (186426) A	
MARKHAM TOWN (MARKHA CON 06 018	17 635268 4861523 W	1997/11 1663						6924244 (186424) A	
MARKHAM TOWN (MARKHA CON 06 018	17 635268 4861523 W	1997/11 1663						6924245 (186425) A	
MARKHAM TOWN (MARKHA CON 06 020	17 635080 4861866 W	2013/07 5459				NU		7206235 (Z168251) A	
MARKHAM TOWN (MARKHA CON 06 020	17 635385 4861780 W	1962/09 5420	34	FR 0020	18///:	ST DO		6903815 ()	LOAM 0001 YLLW CLAY STNS 0012 CLAY MSND 0020 GRVL 0029
MARKHAM TOWN (MARKHA CON 06 020	17 635079 4861866 W	2009/11 5459	0.79					7136856 (Z75633) A061041 A	
MARKHAM TOWN (MARKHA CON 06 021	17 635069 4862056 W	1975/10 5459	6	UK 0014	14/30/10/3:0	DO	0026 4	6912949 ()	BRWN CLAY 0014 BRWN GRVL SAND 0030
MARKHAM TOWN (MARKHA CON 06 021	17 635262 4861993 W	1999/12 1663				NU		6925247 (206298) A	

TOWNSHIP CON LOT	UTM	DATE CNTR	CASING DIA	WATER	PUMP TEST	WELL USE	SCREEN	WELL	FORMATION
MARKHAM TOWN (MARKHA CON 06 021	17 635231 4862020 W	1961/11 5420	34	FR 0012	3//5/:	DO		6903817 ()	LOAM 0001 YLLW CLAY 0007 CLAY GRVL 0012 GRVL 0016
MARKHAM TOWN (MARKHA CON 06 021	17 635308 4862039 W	1961/11 5420	34	FR 0020	10//2/:	DO		6903818 ()	LOAM 0001 YLLW CLAY 0012 BLUE CLAY 0020 CLAY MSND 0021
MARKHAM TOWN (MARKHA CON 06 021	17 635116 4862128 W	1962/06 5420	34	FR 0010	10///:	ST DO		6903819 ()	LOAM 0001 YLLW CLAY MSND 0005 GRVL 0012 CSND 0026
MARKHAM TOWN (MARKHA CON 06 021	17 635102 4861955 W	1963/06 5420	34	FR 0022	16///:	DO		6903820 ()	LOAM 0001 BRWN CLAY 0012 BLUE CLAY STNS 0033
MARKHAM TOWN (MARKHA CON 06 021	17 635215 4861963 W	1973/08 5459	30	FR 0018	14///:	DO		6911865 ()	BLCK LOAM 0002 BRWN CLAY STNS 0018 BRWN GRVL 0022 BLUE CLAY 0026
MARKHAM TOWN (MARKHA CON 06 021	17 635360 4862164 W	1975/10 5459						6912958 () A	PRDG 0028 BLUE CLAY STNS 0050 BLUE CLAY 0140 BLUE CLAY 0189 BLUE CLAY SHLE STNS 0200
MARKHAM TOWN (MARKHA CON 06 021	17 634746 4862214 W	1994/06 3108	8	FR 0100	6/80/60/7:0	PS	0105 15	6922691 (143797)	BRWN CLAY 0007 BRWN CLAY GRVL 0015 BRWN CLAY SAND 0020 BLUE CLAY SAND 0044 BLUE CLAY HARD 0064 GRVL 0070 BLUE CLAY GRVL 0075 SILT 0100 SAND 0120 HPAN 0127
MARKHAM TOWN (MARKHA CON 06 022	17 635044 4862503 W	2000/01 5459	6	FR 0139	55/75/20/1:30	DO	0145 3	6925228 (211643)	BLCK LOAM 0002 BRWN CLAY STNS SAND 0017 GREY CLAY STNS HARD 0112 GREY CLAY SLTY 0139 GREY SAND CGVL 0148
MARKHAM TOWN (MARKHA CON 06 023	17 634993 4862959 W	1964/02 3108	7	FR 0140	55/115/7/2:30	ST DO	0143 4	6903828 ()	LOAM 0001 CLAY STNS 0035 CLAY STNS CLAY 0090 BLUE CLAY 0130 BLUE CLAY MSND 0135 FSND 0140 MSND FSND 0147
MARKHAM TOWN (MARKHA CON 06 023	17 634822 4862966 W	1963/01 3108	7	FR 0180	45/110/10/12:0	ST DO	0181 4	6903827 ()	GRVL CLAY 0004 BRWN CLAY STNS 0036 BRWN MSND 0040 BRWN CLAY 0047 BRWN MSND 0053 BLUE CLAY 0080 GREY CLAY STNS 0116 BLUE CLAY 0145 BLUE CLAY STNS 0180 BLUE MSND 0185
MARKHAM TOWN (MARKHA CON 06 024	17 634765 4863358 W	1962/10 5420	4	FR 0189	34/50/8/6:0	ST DO		6903829 ()	PRDG 0024 CLAY MSND 0053 CLAY STNS 0112 STNS CLAY STNS 0179 MSND GRVL 0183 CLAY MSND 0188 GRVL 0189
MARKHAM TOWN (MARKHA CON 06 024	17 634769 4863182 W	2012/12 5459	2					7193824 (Z159486) A	
MARKHAM TOWN (MARKHA CON 06 025	17 634717 4863781 W	1961/12 3108	4	FR 0075	30/60/4/2:0	ST DO	0078 4	6903831 ()	PRDG 0027 BLUE CLAY 0040 CLAY MSND 0075 MSND 0090
MARKHAM TOWN (MARKHA CON 06 025	17 634678 4863860 W	1959/10 1413	6	FR 0043	23/26/3/:	DO		6903830 ()	BLUE CLAY 0015 MSND GRVL 0023 MSND 0043
MARKHAM TOWN (MARKHA CON 06 025	17 634641 4863734 W	1988/02 3108	6	FR 0175	27/100/15/2:0	DO	0175 3	6919388 (13897)	LOAM 0002 BRWN CLAY SAND GRVL 0014 BRWN SAND 0038 BLUE CLAY SAND GRVL 0071 BLUE CLAY 0089 BLUE CLAY SNDY 0129 BLUE CLAY GRVL 0175 BLUE SAND 0178
MARKHAM TOWN (MARKHA CON 06 025	17 634674 4863696 W	2012/04 1413	6.25	FR 0128	22/110/50/1:	DO	0125 3	7181506 (Z147583) A124868	BRWN CLAY HARD 0017 BRWN SAND SILT PCKD 0034 GREY CLAY STNS SOFT 0062 GREY CLAY STNS HARD 0110 GREY CLAY DNSE 0119 GREY SAND GRVL CGRD 0128
MARKHAM TOWN (MARKHA CON 06 025	17 634612 4863825 W	2009/10 5459	2			MO	0020 10	7134480 (Z101430) A064966 A	PRDR 0030

TOWNSHIP CON LOT	UTM	DATE CNTR	CASING DIA	WATER	PUMP TEST	WELL USE	SCREEN	WELL	FORMATION
MARKHAM TOWN (MARKHA CON 06 026	17 634562 4864306 W	1959/11 1413	5	FR 0038	15/20/10/1:0	DO		6903834 ()	PRDG 0018 CLAY SILT 0030 CSND GRVL 0038
MARKHAM TOWN (MARKHA CON 06 026	17 634628 4863952 W	1963/07 5420	34	FR 0025	25//5/:	DO		6903836 ()	LOAM 0001 YLLW CLAY 0010 FSND 0025 GRVL 0037
MARKHAM TOWN (MARKHA CON 06 026	17 634586 4864204 W	1997/11 1350	6	MN 0033	8/25/10/1:0	DO	0030 3	6924113 (181069)	BRWN CLAY BLDR HARD 0013 GREY CLAY SAND SOFT 0015 GREY CLAY 0030 GREY SAND GRVL 0036
MARKHAM TOWN (MARKHA CON 06 027	17 634608 4864080 W	2016/12 5459	6	FR 0112	-3/-15/10/1:	DO	0109 3	7279714 (Z210594) A102760	BRWN SAND SOFT 0010 GREY CLAY SOFT 0025 GREY GRVL SAND LOOS 0030 GREY CLAY SOFT 0105 BRWN SAND LOOS 0112
MARKHAM VILLAGE	17 634636 4863899 W	2006/10 5459	2.35	FR 0410	90/438/2/1:0	DO	0554 20	7040063 (Z56410) A050977	BLCK LOAM DNSE 0016 BRWN CLAY STNS SILT 0056 BRWN SAND GRVL LOOS 0128 GREY CLAY STNS SILT 0420 GREY CLAY STNS SOFT 0443 BRWN CLAY STNS SILT 0525 BRWN GRVL LOOS FSND 0581
WHITCHURCH-STOUFFVIL CON 06 001	17 634080 4863907 W	1987/11 3136	6	FR 0057	33/57/15/2:0	DO	0059 6	6919239 (NA)	BRWN CLAY STNS 0018 GREY CLAY GRVL STNS 0057 GREY GRVL 0065

TOWNSHIP CON LOT UTM DATE CNTR CASING DIA WATER PUMP TEST WELL USE SCREEN WELL FORMATION

SNDY SANDYOAPSTONE

Notes:

DRY DRY

UTM: UTM in Zone, Easting, Northing and Datum is NAD83; L: UTM estimated from Centroid of Lot; W: UTM not from Lot Centroid DATE CNTR: Date Work Completedand Well Contractor Licence Number

CASING DIA: .Casing diameter in inches

WATER: Unit of Depth in Fee. See Table 4 for Meaning of Code

HPAN HARDPAN

PUMP TEST: Static Water Level in Feet / Water Level After Pumping in Feet / Pump Test Rate in GPM / Pump Test Duration in Hour : Minutes

WELL USE: See Table 3 for Meaning of Code SCREEN: Screen Depth and Length in feet

WELL: WEL (AUDIT #) Well Tag . A: Abandonment; P: Partial Data Entry Only

FORMATION: See Table 1 and 2 for Meaning of Code

1. Core Material and Descriptive terms

Code	Description	Code	Description	Code	Description	Code	Description	Code	Description
BLDR	BOULDERS	FCRD	FRACTURED	IRFM	IRON FORMATION	PORS	POROUS	SOFT	SOFT
BSLT	BASALT	FGRD	FINE-GRAINED	LIMY	LIMY	PRDG	PREVIOUSLY DUG	SPST	SOAPSTONE
CGRD	COARSE-GRAINED	FGVL	FINE GRAVEL	LMSN	LIMESTONE	PRDR	PREV. DRILLED	STKY	STICKY
CGVL	COARSE GRAVEL	FILL	FILL	LOAM	TOPSOIL	QRTZ	QUARTZITE	STNS	STONES
CHRT	CHERT	FLDS	FELDSPAR	LOOS	LOOSE	QSND	QUICKSAND	STNY	STONEY
CLAY	CLAY	FLNT	FLINT	LTCL	LIGHT-COLOURED	QTZ	QUARTZ	THIK	THICK
CLN C	CLEAN	FOSS	FOSILIFEROUS	LYRD	LAYERED	ROCK	ROCK	THIN	THIN
CLYY	CLAYEY	FSND	FINE SAND	MARL	MARL	SAND	SAND	TILL	TILL
CMTD	CEMENTED	GNIS	GNEISS	MGRD	MEDIUM-GRAINED	SHLE	SHALE	UNKN	UNKNOWN TYPE
CONG	CONGLOMERATE	GRNT	GRANITE	MGVL	MEDIUM GRAVEL	SHLY	SHALY	VERY	VERY
CRYS	CRYSTALLINE	GRSN	GREENSTONE	MRBL	MARBLE	SHRP	SHARP	WBRG	WATER-BEARING
CSND	COARSE SAND	GRVL	GRAVEL	MSND	MEDIUM SAND	SHST	SCHIST	WDFR	WOOD FRAGMENTS
DKCL	DARK-COLOURED	GRWK	GREYWACKE	MUCK	MUCK	SILT	SILT	WTHD	WEATHERED
DLMT	DOLOMITE	GVLY	GRAVELLY	OBDN	OVERBURDEN	SLTE	SLATE		
DNSE	DENSE	GYPS	GYPSUM	PCKD	PACKED	SLTY	SILTY		
DRTY	DIRTY	HARD	HARD	PEAT	PEAT	SNDS	SANDSTONE		

PGVL PEA GRAVEL

2. Core Color 3. Well Use

Code	Description	Cod	de Description	Coc	le Description
WHIT	WHITE	DO	Domestic	OT	Other
GREY	GREY	ST	Livestock	TH	Test Hole
BLUE	BLUE	IR	Irrigation	DE	Dewatering
GREN	GREEN	IN	Industrial	MO	Monitoring
YLLW	YELLOW	CO	Commercial	MT	Monitoring TestHole
BRWN	BROWN	$\mathbb{M}\mathbb{N}$	Municipal		
RED	RED	PS	Public		
BLCK	BLACK	AC	Cooling And A	L/C	
BLGY	BLUE-GREY	NU	Not Used		

4. Water Detail

Code Description Code Description FR Fresh GS Gas SA Salty IR Iron SU Sulphur MN Mineral UK Unknown



Appendix F

Toxics Reduction Facilities Search



Map: Toxics reduction

Search for and access information from Ontario facilities (https://www.ontario.ca/page/toxics-reduction-program#section-4) that use, create, release, dispose and recycle toxic substances

(https://www.ontario.ca/data/prescribed-substances-under-toxics-reductions-act) . Learn more about these substances and how facilities are taking action to reduce their creation and use to protect the environment and human health. You can search by location, facility, or public health unit. Use the advanced search filters such as year, sector or substance to improve your search results.

To access facility annual reports select the facility on the map or in the facility information table.

For additional information, open the Help.

The map presents a summary of information submitted by the facilities, to get the complete Toxics Reduction public dataset (https://www.ontario.ca/data/toxics-reduction) visit the open data catalogue.

Search 10228 Kennedy Road, M with Radius of 10 km	
Search Location Search Facility Search Area	
Your search for 10228 Kennedy Road, Markham with a radius of 10 km returned 25 facilities displayed below.	

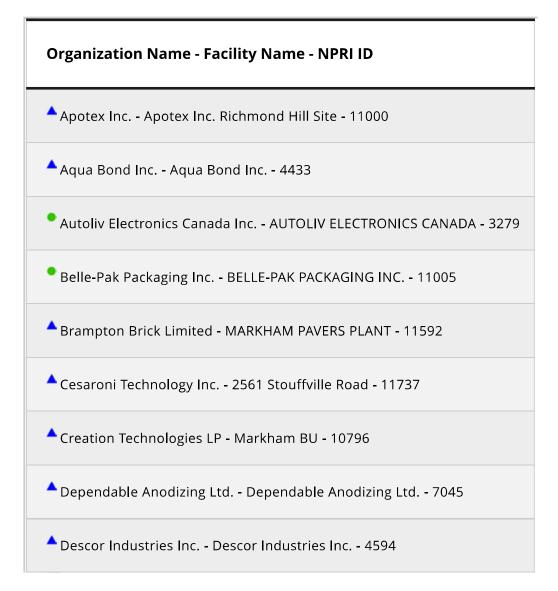
Results based on search criteria



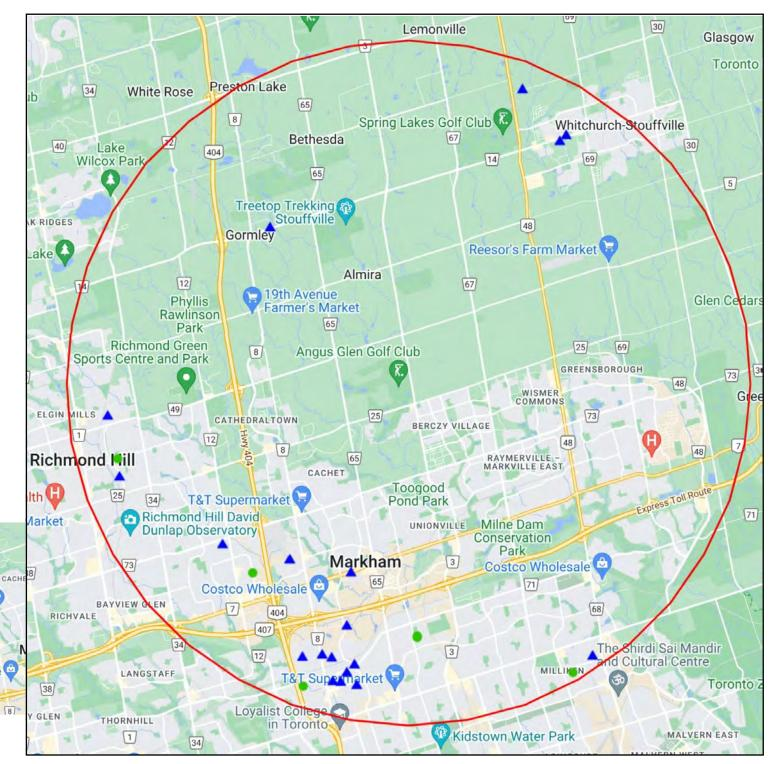
- Facility information table and map

Facility information table

The table is sorted in ascending alphabetical order. Select the table header to sort in descending order. Select the facility name to zoom in and identify the facility on the map and access links to their reports.



Facility map



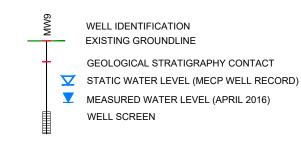
- Facilities intending to implement plans to reduce at least one toxic substance (as per current plan summaries)
- ▲ Facilities not intending to implement plans to reduce toxic substances (as per current plan summaries)



Appendix G

Borehole Logs





LEGEND

clayey silty sandy gravelly Topsoil Loam CL Si SA GR ST Sand Gravel Stones Boulder LMSN Limestone

INTERPRETED GEOLOGICAL CONTACT SAND / GRAVEL / SILT



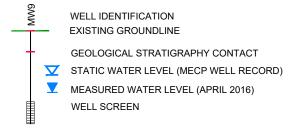
REGIONAL MUNICIPALITY OF YORK

WARDEN AVENUE & KENNEDY ROAD EA STUDIES HYDROGEOLOGICAL ASSESSMENT

INTERPRETED GEOLOGICAL **CROSS-SECTION A-A'** (WARDEN AVENUE)

Drawn	Checked	Date	Figure No.
SK	SC	FEBRUARY 2022	_
Scale 1:7,500		Project No. 300052314	5





INTERPRETED GEOLOGICAL CONTACT SAND / GRAVEL / SILT

silty sandy gravelly Topsoil Loam Sand Gravel Stones

CL Si SA GR ST LMSN Limestone

REGIONAL MUNICIPALITY OF YORK

WARDEN AVENUE & KENNEDY ROAD EA STUDIES HYDROGEOLOGICAL ASSESSMENT

INTERPRETED GEOLOGICAL **CROSS-SECTION B-B'** (KENNEDY ROAD)

Drawn	Checked	Date	Figure No.
SK	SC	FEBRUARY 2022	•
Scale		Project No.	6
1:7,500		300052314	

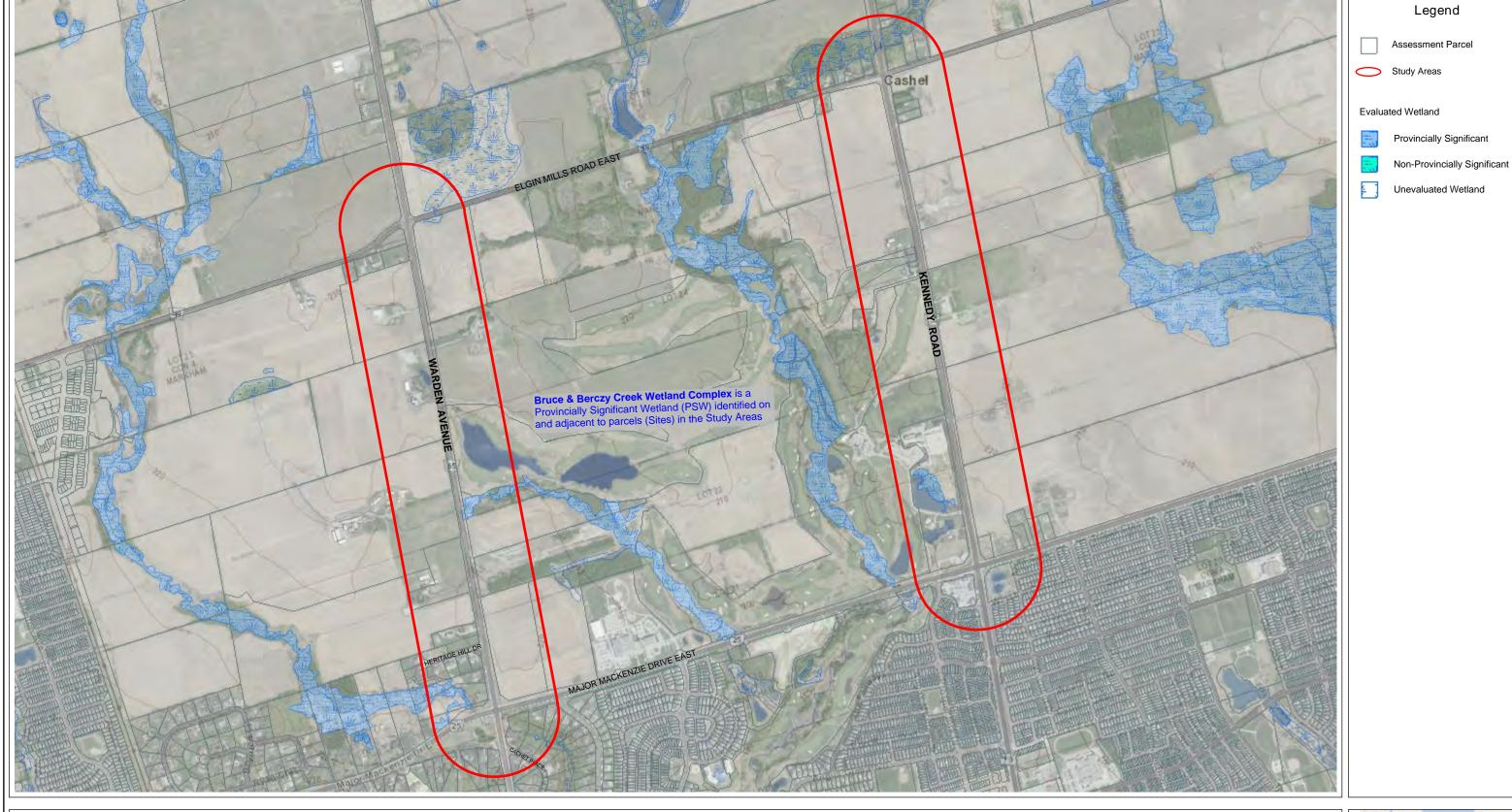


Appendix H

Watershed, Surface Water and Wetland Maps

Ontario Ministry of Natural Resources and Forestry Make-a-Map: Natural Heritage Areas

Provincially Significant Wetland on and adjacent to Sites in Warden Study Area and Kennedy Study Area



0.8 Kilometres

This map should not be relied on as a precise indicator of routes or locations, nor as a guide to navigation. The Ontario Ministry of Natural Resources and Forestry(OMNRF) shall not be liable in any way for the use of, or reliance upon, this map or any information on this map.

© Copyright for Ontario Parcel data is held by Queen's Printer for Ontario and its licensors and may not be reproduced without permission. THIS IS NOT A PLAN OF SURVEY.

Absence of a feature in the map does not mean they do not exist in this area.

Imagery Copyright Notices: DRAPE © Aéro-Photo (1961) Inc., 2008 - 2009

GTA 2005 / SWOOP 2006 / Simcoe-Muskoka-Dufferin © FirstBase Solutions, 2005 / 2006 / 2008

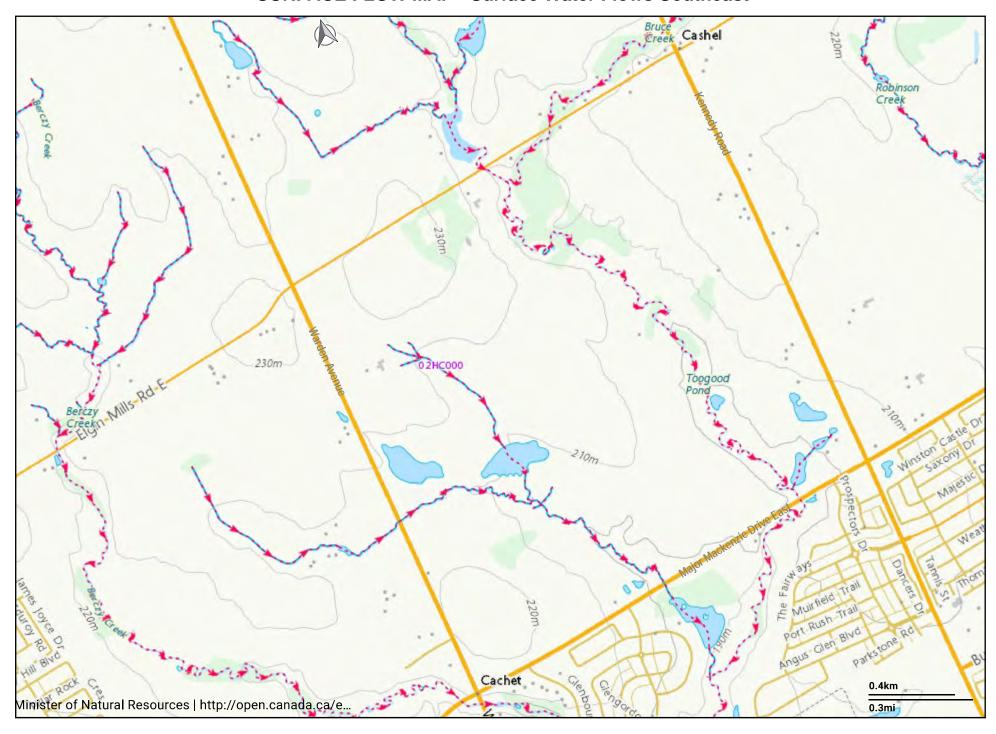
© Queen's Printer for Ontario, 2022



Projection: Web Mercator



SURFACE FLOW MAP - Surface Water Flows Southeast



Ontario Watershed Boundaries (OWB)





Private Member 1

Ontario Ministry of Natural Resources and Forestry

Summary

The Ontario Watershed Boundaries (OWB) collection represents the authoritative watershed boundaries for Ontario.

View Full Details

Details

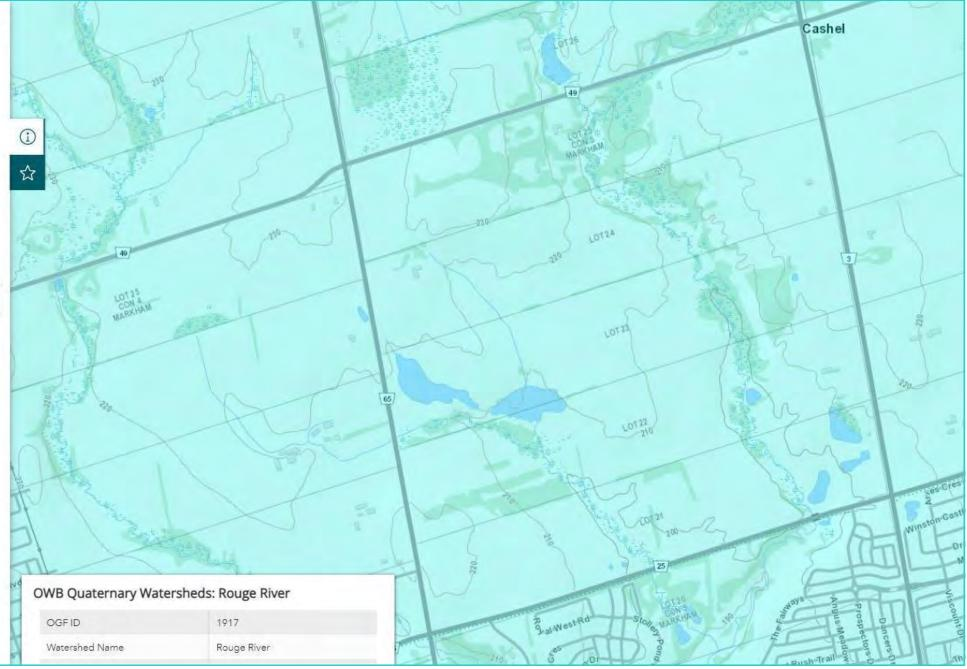
Map Web Map

May 2, 2022 Date Updated

March 31, 2020
Published Date

Public
Anyone can see this content

Custom License
View license details





Appendix I

Correspondence

Kathleen Langstaff

From: **Public Information Services**

<publicinformationservices@tssa.org>

Sent: Friday, May 13, 2022 11:16 AM

Kathleen Langstaff To:

RE: TSSA record search - Warden Avenue, Markham, Ontario **Subject:**

Please refrain from sending documents to head office and only submit your requests electronically via email along with credit card payment. We are all working remotely and mailing in applications with cheques will lengthen the overall processing time.

NO RECORD FOUND

Hello,

Thank you for your request for confirmation of public information.

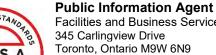
We confirm that there are no records in our database of any fuel storage tanks at the subject addresses.

For a further search in our archives please complete our release of public information form found at https://www.tssa.org/en/about-tssa/release-of-public-information.aspx? mid =392 and email the completed form to publicinformationservices@tssa.org along with a fee of \$56.50 (including HST) per location. The fee is payable with credit card (Visa or MasterCard).

Although TSSA believes the information provided pursuant to your request is accurate, please note that TSSA does not warrant this information in any way whatsoever.

Kind regards,

Sherees



Facilities and Business Services 345 Carlingview Drive Toronto, Ontario M9W 6N9

Tel: +1-416-734-6222 | Fax: +1-416-734-3568 | E-Mail: publicinformationservices@tssa.org









From: Kathleen Langstaff < Kathleen. Langstaff@rjburnside.com>

Sent: May 12, 2022 2:49 PM

To: Public Information Services <publicinformationservices@tssa.org> **Subject:** TSSA record search - Warden Avenue, Markham, Ontario

Dear TSSA,

Do you have any TSSA fuel storage or spill records associated with the following addresses on Warden Avenue in Markham, Ontario:

- 10206 Warden Avenue, Markham, Ontario
- 10508 Warden Avenue, Markham, Ontario
- 10565 Warden Avenue, Markham, Ontario
- 10620 Warden Avenue, Markham, Ontario

Kathleen Langstaff



R.J. Burnside & Associates Limited

Cell: <u>519-939-2632</u>

Email: kathleen.langstaff@rjburnside.com

www.rjburnside.com

**** CONFIDENTIALITY NOTICE ****

This electronic transmission and any accompanying attachments may contain privileged or confidential information intended only for the use of the individual or organization named above. Any distribution, copying or action taken in reliance on the contents of this communication by anyone other than the intended recipient(s) is STRICTLY PROHIBITED.

If you have received this communication in error please notify the sender at the above email address and delete this email immediately.

Thank you.

Kathleen Langstaff

From: Public Information Services

<publicinformationservices@tssa.org>

Sent: Friday, May 13, 2022 11:35 AM

To: Kathleen Langstaff

Subject: RE: TSSA record search - Kennedy Road, Markham, Ontario

Please refrain from sending documents to head office and only submit your requests electronically via email along with credit card payment. We are all working remotely and mailing in applications with cheques will lengthen the overall processing time.

RECORD FOUND

Hello,

Thank you for your request for confirmation of public information.

We confirm that there are records in our database of fuel storage tanks at the subject addresses:

Inventory Numb	Address	City	Province	▼ Postal Code	▼ Status ▼	Asset Class / Inventor	yentory Cont
50401832	10228 KENNEDY RE	MARKHA	M ON	L6C 1N9	Active	FS Fuel Oil Tank	

For a further search in our archives please complete our release of public information form found at https://www.tssa.org/en/about-tssa/release-of-public-information.aspx? mid =392 and email the completed form to publicinformationservices@tssa.org along with a fee of \$56.50 (including HST) per location. The fee is payable with credit card (Visa or MasterCard).

Although TSSA believes the information provided pursuant to your request is accurate, please note that TSSA does not warrant this information in any way whatsoever.

Kind regards,

Sherees



Public Information Agent

Facilities and Business Services 345 Carlingview Drive Toronto, Ontario M9W 6N9

Tel: +1-416-734-6222 | Fax: +1-416-734-3568 | E-Mail: publicinformationservices@tssa.org







From: Kathleen Langstaff < Kathleen. Langstaff@rjburnside.com>

Sent: May 12, 2022 3:34 PM

To: Public Information Services <publicinformationservices@tssa.org> **Subject:** TSSA record search - Kennedy Road, Markham, Ontario

Dear TSSA,

Do you have any TSSA fuel storage or spill records associated with the following addresses on Kennedy Road in Markham, Ontario related to the **Angus Glen** golf club:

- 10060 Kennedy Road, Markham, Ontario
- 10080 Kennedy Road, Markham, Ontario
- 10228 Kennedy Road, Markham, Ontario
- 10450 Kennedy Road, Markham, Ontario
- 10476 Kennedy Road, Markham, Ontario
- 10504 Kennedy Road, Markham, Ontario

Kathleen Langstaff



Kathleen Langstaff, B.Sc., P.Geo., QP_{ESA} Geoscientist

Manager, Contaminant Hydrogeology

R.J. Burnside & Associates Limited

Cell: 519-939-2632

Email: kathleen.langstaff@rjburnside.com

www.rjburnside.com

**** CONFIDENTIALITY NOTICE ****

This electronic transmission and any accompanying attachments may contain privileged or confidential information intended only for the use of the individual or organization named above. Any distribution, copying or action taken in reliance on the contents of this communication by anyone other than the intended recipient(s) is STRICTLY PROHIBITED.

If you have received this communication in error please notify the sender at the above email address and delete this email immediately.

Thank you.



Appendix J

Photographs



Photo 1: Looking north along the west side of Warden Avenue, from Heritage Hill Drive.



Photo 2: Looking north along Warden Avenue at rural areas west and east of Warden Avenue.



Project No. 300052314.0000




Photo 3: Provincially Significant Wetland (PSW) and golf course on east side of Warden Avenue.



Photo 4: Looking north along Warden Avenue toward traffic lights at Elgin Mills Road.



Project No. 300052314.0000



Photo 5: Retail, services and restaurants (Commercial Use) at southwest corner of Kennedy Road and Major Mackenzie Drive East, Markham.



Photo 6: Kylemore Presentation Centre at 4500 Major Mackenzie Drive East, Markham at northwest corner of Kennedy Road and Major Mackenzie Drive East.



Project No. 300052314.0000



Photo 7: South part of Kennedy Study Area, looking north along the west side of Kennedy Road.



Photo 8: Entrance at 10060 Kennedy Road (golf course property) on west side of Kennedy Road.



Project No. 300052314.0000



Photo 9: Main entrance to Angus Glen Golf Club at 10080 Kennedy Road, Markham.



Photo 10: Looking north along Kennedy Road toward traffic lights at Elgin Mills Road.



Project No. 300052314.0000



Appendix K

Potentially Contaminating Activities

Potentially Contaminating Activities listed in O. Reg. 153/04, Schedule D, Table 2

Item	Column A Potentially Contaminating Activity
1.	Acid and Alkali Manufacturing, Processing and Bulk Storage
2.	Adhesives and Resins Manufacturing, Processing and Bulk Storage
3.	Airstrips and Hangars Operation
4.	Antifreeze and De-icing Manufacturing and Bulk Storage
5.	Asphalt and Bitumen Manufacturing
6.	Battery Manufacturing, Recycling and Bulk Storage
7.	Boat Manufacturing
8.	Chemical Manufacturing, Processing and Bulk Storage
9.	Coal Gasification
10.	Commercial Autobody Shops
11.	Commercial Trucking and Container Terminals
12.	Concrete, Cement and Lime Manufacturing
13.	Cosmetics Manufacturing, Processing and Bulk Storage
14.	Crude Oil Refining, Processing and Bulk Storage
15.	Discharge of Brine related to oil and gas production
16.	Drum and Barrel and Tank Reconditioning and Recycling
17.	Dye Manufacturing, Processing and Bulk Storage
18.	Electricity Generation, Transformation and Power Stations
19.	Electronic and Computer Equipment Manufacturing
20.	Explosives and Ammunition Manufacturing, Production and Bulk Storage
21.	Explosives and Firing Range
22.	Fertilizer Manufacturing, Processing and Bulk Storage
23.	Fire Retardant Manufacturing, Processing and Bulk Storage
24.	Fire Training
25.	Flocculants Manufacturing, Processing and Bulk Storage
26.	Foam and Expanded Foam Manufacturing and Processing
27.	Garages and Maintenance and Repair of Railcars, Marine Vehicles and Aviation Vehicles
28.	Gasoline and Associated Products Storage in Fixed Tanks
29.	Glass Manufacturing
30.	Importation of Fill Material of Unknown Quality

31.	Ink Manufacturing, Processing and Bulk Storage
32.	Iron and Steel Manufacturing and Processing
33.	Metal Treatment, Coating, Plating and Finishing
34.	Metal Fabrication
35.	Mining, Smelting and Refining; Ore Processing; Tailings Storage
36.	Oil Production
37.	Operation of Dry Cleaning Equipment (where chemicals are used)
38.	Ordnance Use
39.	Paints Manufacturing, Processing and Bulk Storage
40.	Pesticides (including Herbicides, Fungicides and Anti-Fouling Agents) Manufacturing, Processing, Bulk Storage and Large-Scale Applications
41.	Petroleum-derived Gas Refining, Manufacturing, Processing and Bulk Storage
42.	Pharmaceutical Manufacturing and Processing
43.	Plastics (including Fibreglass) Manufacturing and Processing
44.	Port Activities, including Operation and Maintenance of Wharves and Docks
45.	Pulp, Paper and Paperboard Manufacturing and Processing
46.	Rail Yards, Tracks and Spurs
47.	Rubber Manufacturing and Processing
48.	Salt Manufacturing, Processing and Bulk Storage
49.	Salvage Yard, including automobile wrecking
50.	Soap and Detergent Manufacturing, Processing and Bulk Storage
51.	Solvent Manufacturing, Processing and Bulk Storage
52.	Storage, maintenance, fuelling and repair of equipment, vehicles, and material used to maintain transportation systems
53.	Tannery
54.	Textile Manufacturing and Processing
55.	Transformer Manufacturing, Processing and Use
56.	Treatment of Sewage equal to or greater than 10,000 litres per day
57.	Vehicles and Associated Parts Manufacturing
58.	Waste Disposal and Waste Management, including thermal treatment, landfilling and transfer of waste, other than use of biosoils as soil conditioners
59.	Wood Treating and Preservative Facility and Bulk Storage of Treated and Preserved Wood Products

